

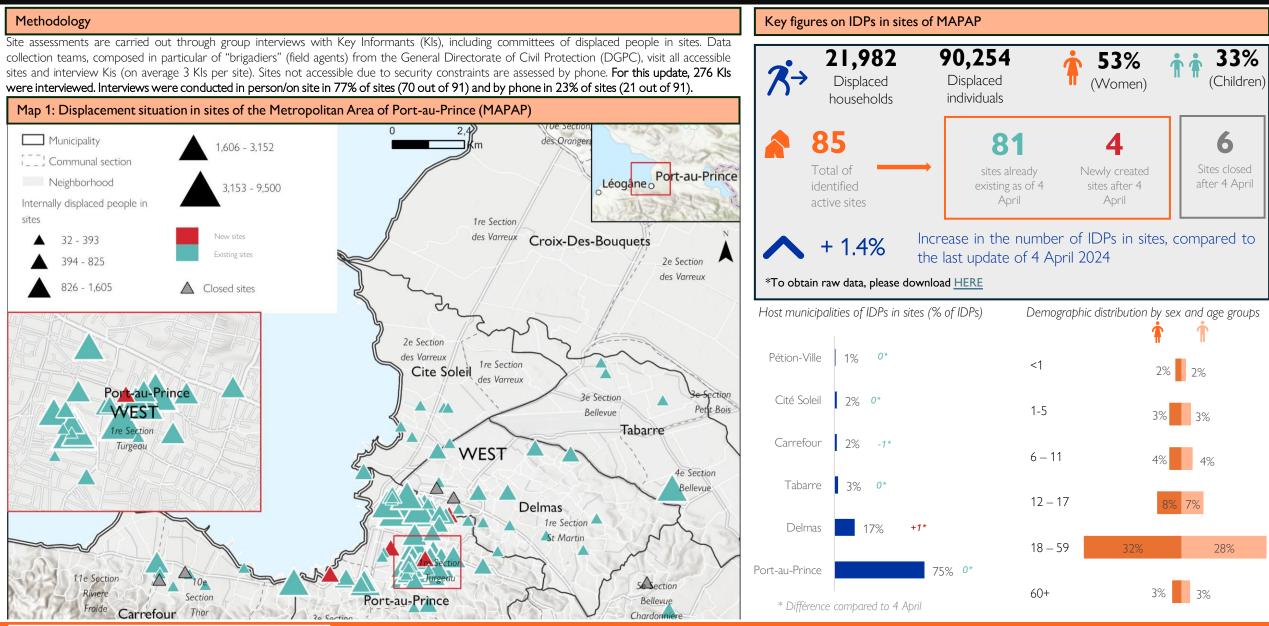
CERF Emergency Response Fund USAID

HAITI – MOBILITY TRACKING

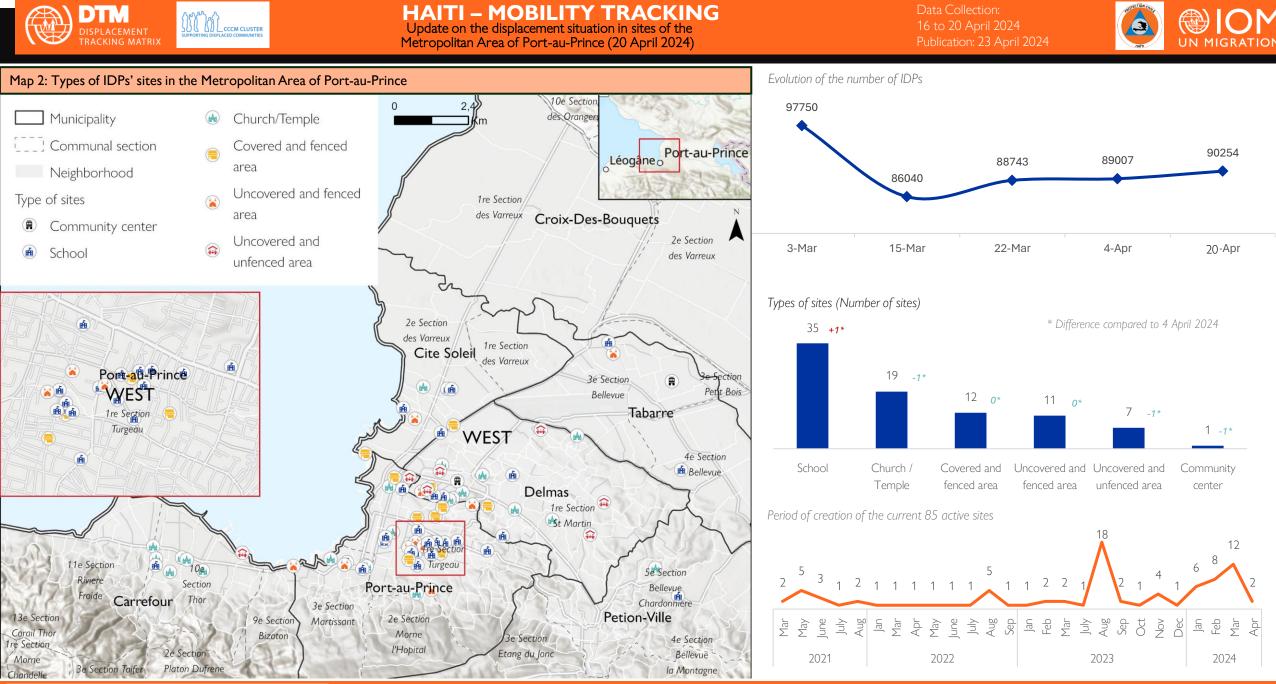
Update on the displacement situation in sites of the Metropolitan Area of Port-au-Prince (20 April 2024)

Data Collection: 16 to 20 April 2024 Publication: 23 April 2024





INTERNATIONAL ORGANISATION FOR MIGRATION Website: https://dtm.iom.int/haiti Contact: dtmhaiti@iom.int The following citation is required when using the data and information included in this report: "International Organization for Migration (IOM), April 2024. Weekly update on the displacement situation in MAPAP sites as of 20 April 2024. IOM, Haiti. For more information on terms and conditions for DTM reports and information products, please see: https://dtm.iom.int/terms-and-conditions.



INTERNATIONAL ORGANISATION FOR MIGRATION Website: https://dmini.om.int/haiti

nited Nations

CERF Emergency Response Fund USAID

The following citation is required when using the data and information included in this report: "International Organization for Migration (IOM), April 2024. Weekly update on the displacement situation in MAPAP sites as of 20 April 2024. IOM, Haiti. For more information on terms and conditions for DTM reports and information products, please see: https://dtm.iom.int/terms-and-conditions.



Map 3: Variation in the number of IDPs in sites

United Nations |

CERF Emergency Response Fund

USAID

HAITI – MOBILITY TRACKING Update on the displacement situation in sites of the Metropolitan Area of Port-au-Prince (20 April 2024)



10e Section 2,4 0 Municipality **△** -99 - -1 des Qranger Communal section \triangle 0 Léogâne Port-au-Prince Neighborhood ▲ 1 - 53 **5**4 - 202 Variation (%) 1re Section des Varreux Croix-Des-Bouquets △ -100 2e Section des Varreux 2e Section \triangle des Varreux 1re Section Cite Soleil des Varreux \wedge Port-au-Prince 3e Section WEST Petit Bois Bellevue 1re Section Tabarre WES7 \triangle 4e Section \wedge Bellevue Delmas 1re Section At Martin Turgeau 1e Section 5 ection Riviere Section Port-au-Prince Bellevue Froide Carrefour Thor Chardornie **3e** Section Petion-Ville 13e Section 2e Section 9e Section Martissant Corail Tho 1re Section Morne Bizoton 3e Section 4e Section l'Hopital 2e Section Etang du Jonc Bellevue Morne Section Taifer Platon Dufrene la Montagne Chandelle

INTERNATIONAL ORGANISATION FOR MIGRATION

Sites having experienced significant variations compared to 4 April 2024

Municipality	Neighborhood	Site name	Number of IDPs	Variation compared to 4 April 2024
Carrefour	Mahotière	Eglise de Jésus Christ	202	+26%
Port-au-Prince	Fontamara Est	La rochelle mache poisson	2792	+53%
Port-au-Prince	Bas Peu de Chose	Ecole La Bambinerie	450	+100% (Site ouvert)
Port-au-Prince	Bas Martissant	Eglise Troupeau de Jésus	563	+100% (Site ouvert)
Delmas	Cite Numéro 2	Institution Mixte de Salem Caonabo	797	+100% (Site ouvert)
Port-au-Prince	Fort National	Première Eglise Baptiste de Port-au-Prince	640	+100% (Site ouvert)
Carrefour	Brochette	Grotte Higuey D'Haïti Altagrace	176	+120%
Delmas	Aviation Militaire - Sous Piste	Eglise de Dieu la Résurrection de Jésus Christ	332	+202%
<u>Closed sites :</u>				
 Building 2004 Centre d'accueil de Delmas 5 Eglise de Dieu Assemblée Chrétienne #108 Eglise Indigène d'Haïti de Waney 93 Institution mixte le Luxe Eglise Nazaréen de Frères 				

The following citation is required when using the data and information included in this report: "International Organization for Migration (IOM), April 2024. Weekly update on the displacement situation in MAPAP sites as of 20 April 2024. IOM, Haiti. For more information on terms and conditions for DTM reports and information products, please see: https://dtm.iom.int/terms-and-conditions.



United Nations

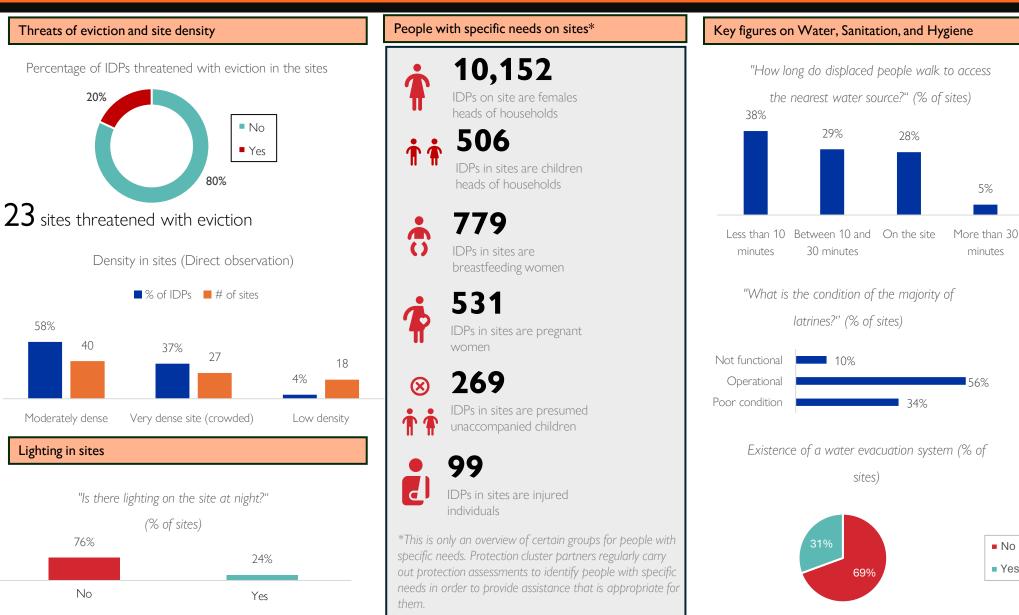
CERF Response Fund USAID

HAITI – MOBILITY TRACKING

Update on the displacement situation in sites of the Metropolitan Area of Port-au-Prince (20 April 2024)

Data Collection: 16 to 20 April 2024 Publication : 23 April 2024

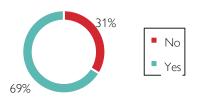




INTERNATIONAL ORGANISATION FOR MIGRATION

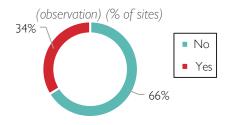
"Are there latrines at this

displacement site? (% of sites)



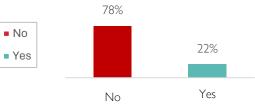
<u>26 sites</u> do not have latrines. For sites that have them, <u>the average is 3</u> <u>latrines per site (350 IDPs/latrine on</u> <u>average)</u>.

Visible evidence of open defecation?



Existence of a garbage collection

system (% of sites)



The following citation is required when using the data and information included in this report: "International Organization for Migration (IOM), April 2024. Weekly update on the displacement situation in MAPAP sites as of 20 April 2024. IOM, Haiti. For more information on terms and conditions for DTM reports and information products, please see: https://dtm.iom.int/terms-and-conditions.