

CERF Response Fund

USAID

HAITI – MOBILITY TRACKING

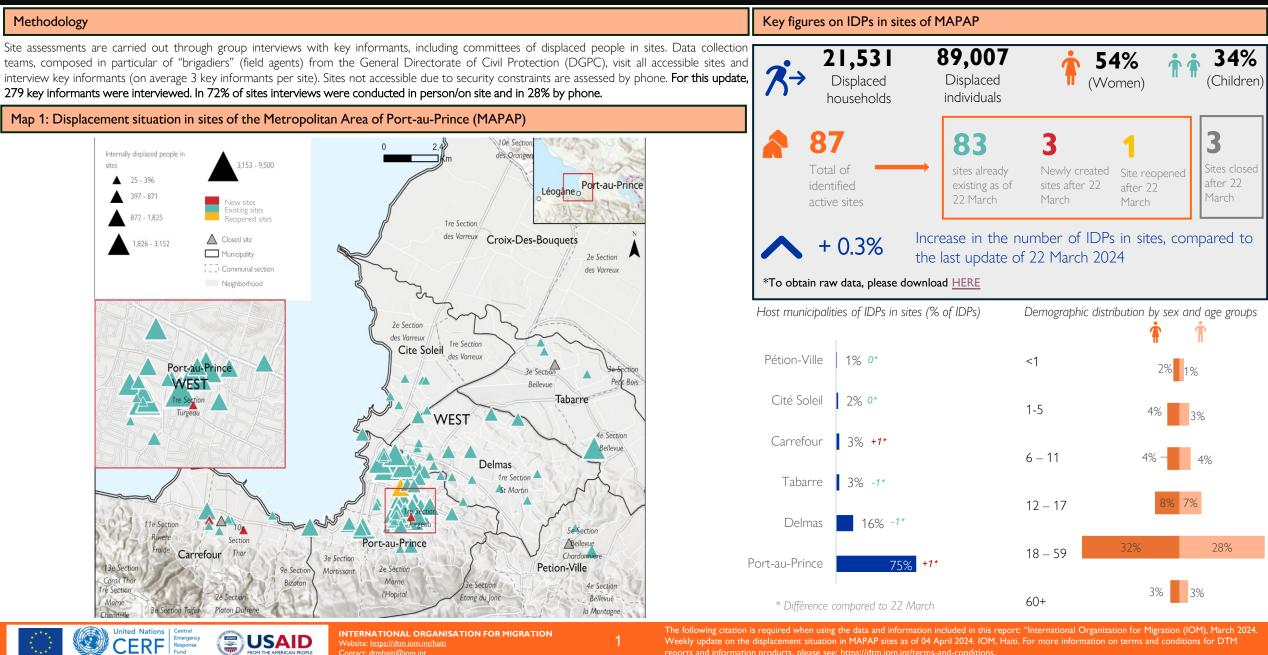
Update on the displacement situation in sites of the Metropolitan Area of Port-au-Prince (22 March 2024)

INTERNATIONAL ORGANISATION FOR MIGRATION

Website: https://dtm.iom.int/haiti Contact: dtmhaiti@iom.int

Data Collection:





The following citation is required when using the data and information included in this report: "International Organization for Migration (IOM), March 2024. Weekly update on the displacement situation in MAPAP sites as of 04 April 2024. IOM, Haiti. For more information on terms and conditions for DTM reports and information products, please see: https://dtm.iom.int/terms-and-conditions



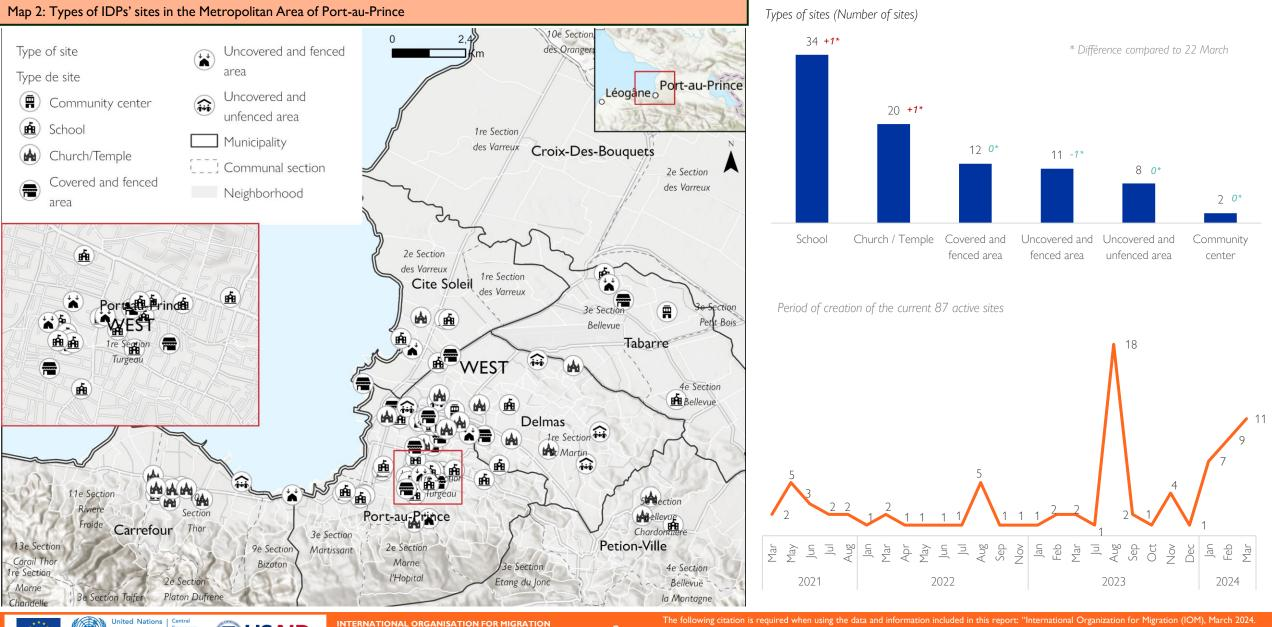
CERF Emergency Response Fund USAID

HAITI – MOBILITY TRACKING

Update on the displacement situation in sites of the Metropolitan Area of Port-au-Prince (22 March 2024)

Data Collection: 01 to 04 April 2024 Publication : 05 April 2024





The following citation is required when using the data and information included in this report: "International Organization for Migration (IOM), March 2024. Weekly update on the displacement situation in MAPAP sites as of 04 April 2024. IOM, Haiti. For more information on terms and conditions for DTM reports and information products, please see: https://dtm.iom.int/terms-and-conditions.



nited Nations

CERF Response

Emergenc

USAID

HAITI – MOBILITY TRACKING Update on the displacement situation in sites of the Metropolitan Area of Port-au-Prince (22 March 2024)

Data Collection:



Number of IDF

1,436

152

233

285

755

871

1,056

396

Variation compared to

22 March

+36%

+36%

+41%

+44%

+48%

+66%

+100% (Reopened site)

+395%

Map 3: Variation in the number of IDPs in sites Sites having experienced significant variations compared to 22 March 2,4 10e Section 0 - 395 des Orangei Variation (%) 65 Municipality Neighborhood Site name ٢m -100 (Closed site) Municipality \bigtriangleup Port-au-Prince Léogâneo St-Charles - Lamentin Paroisse Saint Charles Carrefour -99 - -1 Communal section 0 (No variation) Neighborhood 1re Section Eglise Tabernacle de la des Varreux Carrefour Waney **Croix-Des-Bouquets** grace 1 - 65 2e Section des Varreux École communautaire de St Delmas Delmas 32 Michel 2e Section \triangle Port-au-Prince Bas Peu de Chose Radio Mélodie des Varreux 1re Section **Cite Soleil** des Varreux Cité Soleil Wharf Jeremie Nan Martelly Port-au Prince 3e Section \wedge t Bois WEST Bellevue Ecole Nationale Virginie Port-au-Prince Bas Peu de Chose 1re Section Tabarre sampeur Turgeau WES7 Centre d'Urgence de la Port-au-Prince Poste Marchand 4e Section \triangle Sante (Lakou Mouzin) Bellevue Carrefour Bas Thorland Nan Tchavez Delmas 1re Section \triangle At Martin Closed sites : Eglise de Dieu la sainteté de Waney 97 11e Section Turgeau 5 Section 2. CAMEP Section Port-au-Prince Rellevue Première Eglise indépendante de frères 3. Froide Carrefour Thor Chardonnie **3e** Section Petion-Ville 13e Section 2e Section 9e Section Martissant Corail Tho Morne Bizoton 3e Section 4e Section 1re Section l'Hopital 2e Section Etang du Jonc Bellevue Morne Section Taifer Platon Dufrene la Montagne Chandelle

The following citation is required when using the data and information included in this report: "International Organization for Migration (IOM), March 2024. Weekly update on the displacement situation in MAPAP sites as of 04 April 2024. IOM, Haiti. For more information on terms and conditions for DTM reports and information products, please see: https://dtm.iom.int/terms-and-conditions.

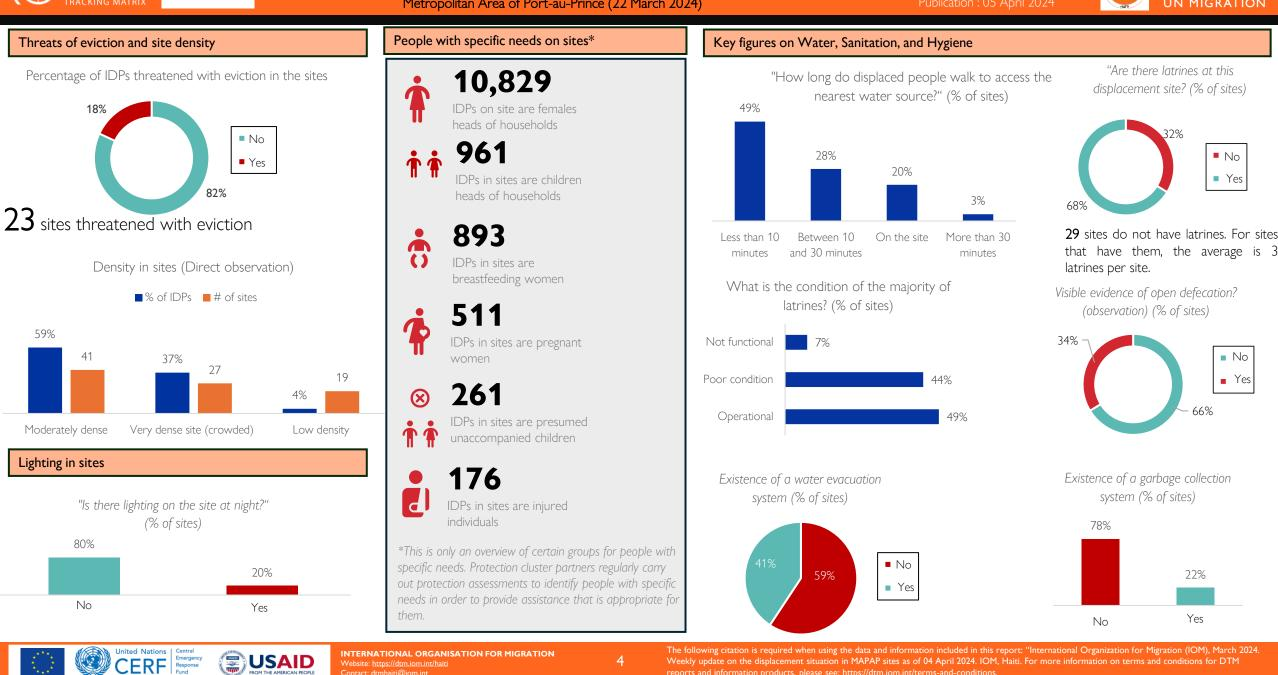
INTERNATIONAL ORGANISATION FOR MIGRATION



HAITI – MOBILITY TRACKING

Update on the displacement situation in sites of the Metropolitan Area of Port-au-Prince (22 March 2024)





Weekly update on the displacement situation in MAPAP sites as of 04 April 2024. IOM, Haiti. For more information on terms and conditions for DTM reports and information products, please see: https://dtm.iom.int/terms-and-conditions.