Wau PoC area adjacent to UNMISS

01 - 31 December 2016



Context

Wau POC area adjacent to UNMISS was established in June 2016, following violence in and around Wau town, making it the most recently established POC in South Sudan. It is also the most congested POC in the country, with more than 29,021 IDPs sheltering on just 134,514 m² of land.

Additional space to decongest the site

Current priority needs

- 2 Completion of security earthworks around the perimeter
- **3** Registration of new arrivals

Sector overview

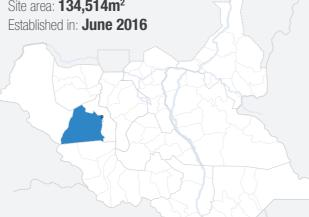
	Sector	Indicator	Target	Achieved		Implementing Agencies
A	СССМ	Land area per person	30m ²	4.6m ²		IOM
	Shelter/NFI	% of IDPs covered with non-food items Average floor area/person	100% >3.5m ²	100%	0	IOM
***	WASH	Water availability (liters per person per day) Number of people per water tap Number of people per latrine Number of people per shower	>15 <250 <50 <100	15.7 253 48 223	•	IOM IOM Oxfam, UNICEF
	Education	Students to teacher ratio % of enrollment in primary school	<50:1 100%	22:1 31%	•	UNICEF, AFOD
#	Food/Livelihood	% of household receiving food ration	100%	94%		ACTED, WFP
1000	Health	Crude mortality rate Mortality below 5 years of age	<2 <2	0.2 0.42	•	IMC, IOM, MSF, UNICEF, WHO
©	Nutrition	% of SAM prevalence below 5 years of age (by MUAC) % of GAM prevalence below 5 years of age (by MUAC)		4% 21%	•	Johanniter
**	Protection	% of general protection cases identified and referred % of people with special records indentified and referred	100% d 100%	- [0	UNHCR, WDG IOM
	GBV Child Protection	People reached with GBV prevention/response message Missing and unaccompanied children identified/assisted		1,602	0	UNFPA, IMC UNICEF, Hold the Child
Ta	arget reached	Target more than 50% reache	d	Target less than 50% reached		

Site overview



Lattitude: **7.717**⁰ Longitude: **27.966**⁰



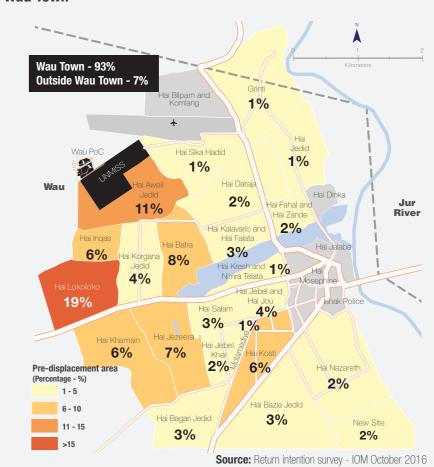


Methodology - return intention survey

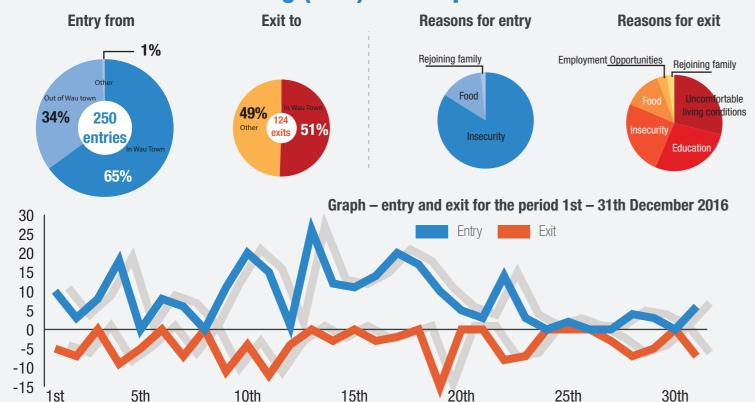
Quantitative data was collected during the survey to determine the pre-displacement area of residence for IDPs in the PoC. A sample of 383 households or 7.5% of the estimated number of households (at the time 5.112) was considered at a random interval of shelters, and at random intervals of persons exiting the PoC gate. Data is as of October 2016.

Pre-displacement area of residence





Movement Trend Tracking (MTT) for the period



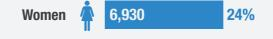
Site population

Population demographic

Current population as of December 2016

5,599 households 29,021 individuals









Population distribution

