

Upper Nile State Movement Trend Tracking Report 30 April – 6 May 2017

Methodology

Movement Trend Tracking (MTT) is one of the components of the Displacement Tracking Matrix (DTM) to provide a better understanding of displacement dynamics. MTT tracks the movement of people who are moving on a semi-permanent to permanent basis. These people are identified as people moving with luggage. IOM DTM enumerators record entries and exits at the gates or key transit points of a site or area in order to provide a snapshot of the overall number of entries and exits to and from an area. Other key information including sex-age breakdown of the household, intentions, length of time planning to stay in an area and other key information are recorded.

In Upper Nile State, DTM conducts MTT in two transit areas, Abrouc and Renk, and five sites: Malakal Protection of Civilian (PoC) site, Melut PoC, Dethoma 1 and 2 spontaneous settlements and Khoradar collective

center. Datasets are available for each of the sites. Please contact <u>southsudanDTM@iom.int</u> for any queries.

Upper Nile State Conflict and Displacement Context

The movement of IDPs between Abruoc and Magenis is believed to be ongoing. However, reports suggest that the majority of groups are arriving in Magenis only to travel on to other areas of Sudan. The arrival of a small UNMISS contingent to Abruoc on 6 May might encourage some groups to stay in that location and may even become a pull factor to IDPs in more remote surrounding areas, particularly if humanitarians are able to return to supply the full range of services including access to water. However, ongoing concerns about the intent of the nearby SPLA will continue to encourage significant numbers to make the journey to Magenis.

On 6 May, the SPLA took Johnson Olony's last stronghold in Kaka on the west bank of the Nile. The ambition that the SPLA has shown in its effective defeat of Johnson Olony on the west bank was surprising. It is likely that the failure of Sudan to supply weaponry to Olony has meant that when faced with superior SPLA forces he conceded defeat early and withdrew with his forces largely intact. Despite SPLA reports to have advanced on Kaka from the north, presumably to cut off his retreat, they appear to have failed to have found a significant engagement. Now the SPLA will be faced with the difficult decision whether or not to pursue Olony into border areas with Sudan that may provoke a reaction from Khartoum. Provided Olony manages to maintain the support of his community, it is unlikely that the SPLA have successfully neutralized his threat. Over the past week, SPLA/iO units appear to have returned to areas of Panyikang County skirmishing with SPLA resulting in credible reports of significant territory. Olony will maintain the capacity to carry out similar raids on familiar terrain against SPLA in stretched positions along the west bank. However, the level of capabilities at Olony's disposal continues to remain unclear and as such the intensity of such clashes is currently uncertain. With the move of Olony's forces to the north, it is possible that we will see a resurgence of activity in Manyo County.

The most significant upcoming concern in Upper Nile currently continues to be in the south east Upper Nile area. On 2 May, there were reports of fighting between SPLA and SPLA/iO in areas between Mathiang and Guelgek in Longochuk. The incident confirmed previous reports that suggested SPLA units had been moving from Renk County toward Longochuk via Adar for the purposes of supporting operations against Pagak. Further to that fighting, there have been a growing number of reports of SPLA troop buildups in parts of Baliet. Troop movements are believed to be leaving the Gel Achel area, likely toward Ulang where there was fighting in the vicinity of Chuil earlier in April. While an advance on Pagak has seemed implausible, the level of ambition which was shown by the SPLA on the west bank means that a further significant advance in south east Upper Nile cannot be ruled out. There is growing evidence of preparation for a two pronged attack on south east Upper Nile through Ulang and Longochuk counties. The most likely scenario continues to be that whatever advances the SPLA make in the area will be limited and secure strategically important positions in preparation for a final attack on Maiwut County following this rainy season. However, there are significant implications for the large number of IDPs that continue to live in the area and would be pushed over the border to the Gambella region of Ethiopia should they feel threatened by military operations there.

Malakal POC

The MTT observed significant decrease with entrances and significant increase with exits at Malakal POC. Compare to 37 individuals entries last week, only 14 individuals/10 HHs entries were recorded. 80% of households were entrance with only one person without any other family members. Compare to 322 individuals/71 HHs, 429 individuals/109 HHs were recorded exiting. This is 33% more individuals than last reporting period.

86% of the entries were women and children and 14% were men. All the entered population reported they are intending to stay at Malakal PoC more than 6 months. 40% of them came from Sudan, mainly from Khartoum and others from White Nile. 60% came from South Sudan, specifically from Wau Shilluk and Agod.

85% of the movement exiting POC was women and children. **The majority of the families are going to White Nile (78%) and Khartoum (18%) in Sudan**, while others head to Renk and Maban. The majority of families (83%) do not plan to go back to Malakal PoC. Majority of them (94%) reported they are intending to stay more than 6 month at the intended point of destination. Many families reported reunification (42%) and insecurity (19%) as the main reasons for leaving the PoC. Others reported food and uncomfortable living condition in PoC as the reason to leave. **36 households (33%) identified as vulnerable with breast feeding children.** Physical disability and serious medical condition were also reported also.

Melut PoC

No entry and exit recorded.

Dethoma 1

The MTT recorded only 3 households and 10 individual entries to Dethoma 1. No exits were recorded. All the families came from Malakal. One family came with partial members, and others came with whole household. All the families responded they are intending to stay more than 6 months. The reasons for entering include food, insecurity and uncomfortable living conditions.

Dethoma 2

The MTT recorded only 4 households and 14 individual entries to Dethoma 2. No exits were recorded. All the families' place of origin was Malakal. Three families came from Malakal and one family came from Juba. All the families came with their whole household. All the families responded they are intending to stay more than 6 months. The reasons for entering include uncomfortable living condition, health and employment opportunities.

Khoradar

No entry and exit recorded.

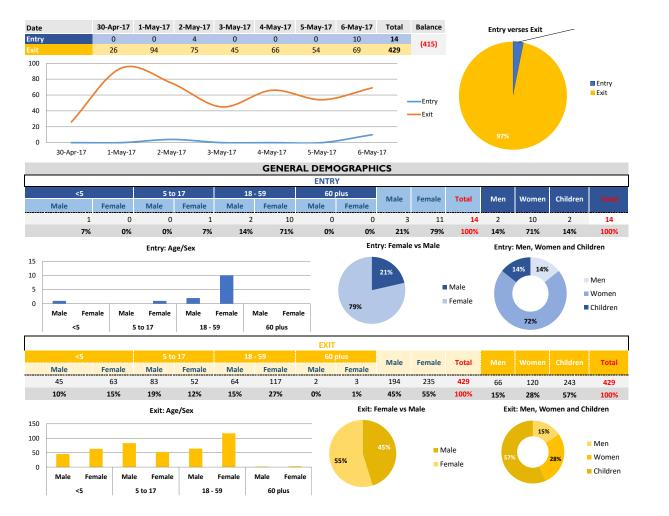
Renk

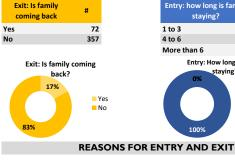
The movement in Renk is now stable with similar population of entries and exits. The MTT recorded 498 individuals entries and 553 exits compare to 471 entries and 564 exits in last reporting period. 65% of people left Renk to go to Khartoum or White Nile in Sudan and 36% left to head Malakal, Baliet, and Melut.

Mainly women and children were entering (72%) and except for 2 households, all the people entering were partial households. The majority of families are coming from Malakal (32%), White Nile (25%) followed by Juba (14%), Melut (14%), Khartoum (10%) and other locations. 81% of families indicate they plan to stay more than 6 months. The majority of families indicate family reunification as the main reason for coming to Renk followed by managing farmland, food, and insecurity.

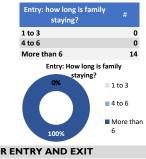
Mainly women and children were the ones who left Renk (86%) and all the households who left Renk were partial households. Many of exited population intend to go to Jebellen refugee camp in White Nile (34%) followed by Khartoum (13%), Melut (11%), Rebek (11%), Kosti (7%), and other locations. Few families also indicated their intention to go to Malakal, Baliet, Renk, and Juba.

Movement Trend Tracking (MTT) - SNAPSHOT Malakal PoC





No

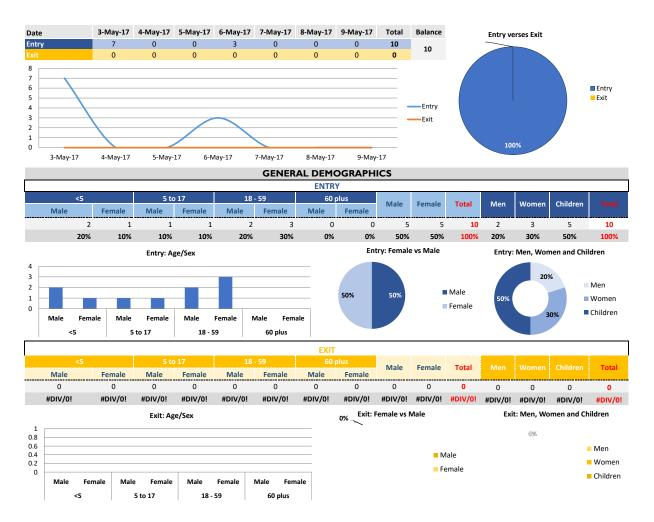


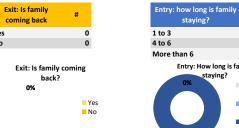
| ENTRY | Insecurity | Uncomfortabl e living conditions | Food | Health | Education | Rejoining family | Employment Opportunities | Managing farm | Other |
|--------|------------|--|------|--------|-----------|---------------------|-----------------------------|------------------|-------|
| 30-Apr | - | | - | - | - | - | | | - |
| 1-May | - | - | - | - | - | - | | | - |
| 2-May | - | | - | - | - | - | 4 | | - |
| 3-May | - | - | - | - | - | - | | | - |
| 4-May | - | | - | - | - | - | | | - |
| 5-May | - | - | - | - | - | - | | | - |
| 6-May | - | 6 | - | - | - | 4 | - | - | - |
| | | | | | | | | | |

| EXIT | Insecurity | Uncomfortabl e living conditions | Food | Health | Education | Rejoining family | Employment Opportunities | Managing farm | Other |
|--------|------------|--|------|--------|-----------|---------------------|-----------------------------|------------------|-------|
| 30-Apr | 1 | - | 3 | 4 | 7 | 11 | - | - | - |
| 1-May | 31 | 7 | - | 3 | 5 | 48 | - | - | - |
| 2-May | 35 | 3 | - | 11 | 2 | 24 | - | - | - |
| 3-May | 5 | 3 | - | 2 | 4 | 21 | 10 | - | - |
| 4-May | - | 18 | - | 8 | 13 | 23 | 4 | - | - |
| 5-May | 14 | - | - | 10 | 3 | 27 | - | - | - |
| 6-May | 2 | 13 | 8 | 14 | 4 | 28 | - | - | - |

| | | | | | | | LOCA | TION | | | | | | | | |
|--|--------|-----------|--------------------------|-----------|-----------|--------------------|------------|------|-----|--------------------|----------|-----------|----------|--------|-----|-----|
| County | | ntry | | | xit | | Entry fro | m | | | | Destinati | ion afte | r ovit | | |
| - | # | % | County | # | % | | Linery ino | | | | • | Jestinati | | | | |
| White Nile (Sudan) Khartoum (Sudan) | 5 2 | 38% | White Nile (Sudan) | 314 78 | 77% | | | | | | | | | | | |
| (sudan) luba | 2 | 15% 0% | Khartoum (Sudan) Juba | 78 0 | 19% 0% | | | | | | | 1 | | | | |
| Morobo | 0 | 0% | Morobo | 0 | 0% | | | | | Mundri East | | | | | | |
| Ferekeka | 0 | 0% | Terekeka | 0 | 0% | Mundri East | | | | | | | | | | |
| /ei | 0 | 0% | Yei | 0 | 0% | lbba | | | | Ibba | | | | | | |
| Budi | 0 | 0% | Budi | 0 | 0% | Ibba | | | | | | | | | | |
| kotos | 0 | 0% | Ikotos | 0 | 0% | Wau | | | | Wau | | | | | | |
| Kotos Kapoeta East | 0 | 0% | Kapoeta East | 0 | 0% | Wad | | | | | | | | | | |
| Kapoeta North | 0 | 0% | Kapoeta North | 0 | 0% | Jur River | | | | Jur River | | | | | | |
| Kapoeta South | 0 | 0% | Kapoeta South | 0 | 0% | | | | | | | | | | | |
| afon | 0 | 0% | Lafon | 0 | 0% | Renk | | | | Renk | | | | | | |
| Magwi | 0 | 0% | Magwi | 0 | 0% | | | | | Melut | | | | | | |
| Forit | 0 | 0% | Torit | 0 | 0% | Melut | | | | weiut | | | | | | |
| Akobo | 0 | 0% | Akobo | 0 | 0% | | | | | Malakal | | | | | | |
| Ayod | 0 | 0% | Ayod | 0 | 0% | Malakal | | | | Malakai | | | | | | |
| Bor South | 0 | 0% | Bor South | 0 | 0% | | | | | Maban | - | | | | | |
| Canal | 0 | 0% | Canal | 0 | 0% | Maban | | | | | | | | | | |
| Duk | 0 | 0% | Duk | 0 | 0% | Longochuk | | | | Longochuk | | | | | | |
| angak | 0 | 0% | Fangak | 0 | 0% | Longochuk | | | | _ | | | | | | |
| Nyirol | 0 | 0% | Nyirol | 0 | 0% | Baliet | | | | Baliet | | | | | | |
| Pibor | 0 | 0% | Pibor | 0 | 0% | ballet | | | | | | | | | | |
| Pochalla | 0 | 0% | Pochalla | 0 | 0% | Pariang | | | | Pariang | | | | | | |
| Twic East | 0 | 0% | Twic East | 0 | 0% | | | | | | | | | | | |
| Jror | 0 | 0% | Uror | 0 | 0% | Mayom | | | | Mayom | | | | | | |
| Abiemnhom | 0 | 0% | Abiemnhom | 0 | 0% | | | | | | | | | | | |
| Guit | 0 | 0% | Guit | 0 | 0% | Leer | | | | Leer | | | | | | |
| Koch | 0 | 0% | Koch | 0 | 0% | | | | | Guit | | | | | | |
| _eer | 0 | 0% | Leer | 0 | 0% | Guit | | | | Guit | | | | | | |
| Mayendit | 0 | 0% | Mayendit | 0 | 0% | Unan | | | | Uror | | | | | | |
| Mayom | 0 | 0% | Mayom | 0 | 0% | Uror | | | | | | | | | | |
| Panyijiar | 0 | 0% | Panyijiar | 0 | 0% | Pochalla | | | | Pochalla | | | | | | |
| Pariang | 0 | 0% | Pariang | 0 | 0% | r ochana | | | | | | | | | | |
| Rubkona | 0 | 0% | Rubkona | 0 | 0% | Nyirol | | | | Nyirol | | | | | | |
| 3aliet | 0 | 0% | Baliet | 0 | 0% | | | | | | | | | | | |
| ashoda | 2 | 15% | Fashoda | 0 | 0% | Duk | | | | Duk | | | | | | |
| ongochuk | 0 | 0% | Longochuk | 0 | 0% | | | | | | | | | | | |
| uakpiny/Nasir | 0 | 0% | Luakpiny/Nasir | 0 | 0% | Bor South | | | | Bor South | | | | | | |
| Maban | 0 | 0% | Maban | 6 | 1% | | | | | Alisha | | | | | | |
| Maiwut | 0 | 0% | Maiwut | 0 | 0% | Akobo | | | | Akobo | | | | | | |
| Malakal | 4 | 31% | Malakal | 0 | 0% | Magui | | | | Magwi | | | | | | |
| Vlanyo | 0 | 0% | Manyo | 0 | 0% | Magwi | | | | widgwi | | | | | | |
| Velut | 0 | 0% | Melut | 0 | 0% | Kapoeta South | | | | Kapoeta South | | | | | | |
| Panyikang | 0 | 0% | Panyikang | 0 | 0% | Rapoeta South | | | | | | | | | | |
| Renk Jlang | 0 | 0% 0% | Renk | 12 0 | 3% 0% | Kapoeta East | | | | Kapoeta East | | | | | | |
| Jiang Iur River | 0 | 0% | Ulang | 0 | 0% | | | | | | | | | | | |
| lur River Raga | 0 | 0% | Jur River Raga | 0 | 0% | Budi | | | | Budi | | | | | | |
| vaga Nau | 0 | 0% | Wau | 0 | 0% | | | | | | | | | | | |
| zo | 0 | 0% | Ezo | 0 | 0% | Terekeka | | | | Terekeka | | | | | | |
| bba | 0 | 0% | Ibba | 0 | 0% | | | | | | | | | | | |
| Maridi | 0 | 0% | Maridi | 0 | 0% | Juba | | | | Juba | | | | | | |
| Mundri East | 0 | 0% | Mundri East | 0 | 0% | | | | | White Nile (Sud) | | | | | | |
| Mundri West | 0 | 0% | Mundri West | 0 | 0% | White Nile (Sudan) | | | | White Nile (Sudan) | | | | | | |
| Fotal | 13 | 100% | Total | 410 | 100% | 0 | 1 2 | 3 4 | 1 5 | 6 | 0 50 | 100 | 150 | 200 | 250 | 300 |

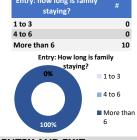
Movement Trend Tracking (MTT) - SNAPSHOT Dethoma I





Yes

No



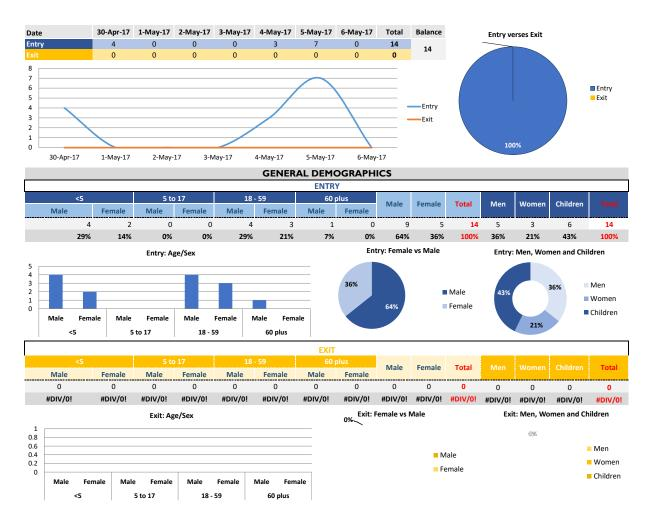
| REASONS | FOR ENTRY | AND EXIT |
|---------|-----------|----------|
|---------|-----------|----------|

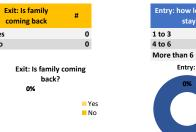
| ENTRY | Insecurity | Uncomfortabl e living conditions | Food | Health | Education | Rejoining family | Employment Opportunities | Managing farm | Other |
|-------|------------|--|------|--------|-----------|---------------------|-----------------------------|------------------|-------|
| 3-May | 5 | 2 | - | - | - | | | | - |
| 4-May | - | - | - | - | - | | | | - |
| 5-May | - | - | - | - | - | - | - | - | - |
| 6-May | - | - | 3 | - | - | | | | - |
| 7-May | - | - | - | - | - | | | | - |
| 8-May | - | - | - | - | - | | | | - |
| 9-May | - | - | - | - | - | - | - | - | - |

| EXIT | Insecurity | Uncomfortabl e living conditions | Food | Health | Education | Rejoining family | Employment Opportunities | Managing farm | Other |
|-------|------------|--|------|--------|-----------|---------------------|-----------------------------|------------------|-------|
| 3-May | - | - | - | - | - | - | - | - | - |
| 4-May | | - | - | - | - | - | - | - | - |
| 5-May | - | - | - | | - | - | - | - | - |
| 6-May | - | - | - | - | - | - | - | - | - |
| 7-May | | - | - | - | - | - | - | - | |
| 8-May | - | - | - | - | - | - | - | - | - |
| 9-May | - | - | - | - | - | - | - | - | - |

| | | | | | | | L | OCATIO | ON | | | | | | | | |
|--------------------|-------|------|--------------------|---|---------|--------------------|------|---------|-----|---|--|--------|----------|--------------|------|-----|---|
| County | Entry | | | | Exit | | Ent | ry from | | | | | Destinat | tion after e | avit | | |
| | # | % | County | # | % | | LIIU | i y nom | | | | | Destina | lion alter e | | | |
| White Nile (Sudan) | 0 | 0% | White Nile (Sudan) | 0 | #DIV/0! | | | | | | | | | | | | |
| Khartoum (Sudan) | 0 | 0% | Khartoum (Sudan) | 0 | #DIV/0! | | | | | | | 1 | 1 | 1 | 1 | I | 1 |
| Juba | 0 | 0% | Juba | 0 | #DIV/0! | | | | L I | | | | | | | | |
| Morobo | 0 | 0% | Morobo | 0 | #DIV/0! | Mundri East | | | | | Mundi | East | | | | | |
| Terekeka | 0 | 0% | Terekeka | 0 | #DIV/0! | | | | | | | Ibba | | | | | |
| Yei | 0 | 0% | Yei | 0 | #DIV/0! | Ibba | | | | | | IDDa | | | | | |
| Budi | 0 | 0% | Budi | 0 | #DIV/0! | | | | | | | Wau | | | | | |
| Ikotos | 0 | 0% | Ikotos | 0 | #DIV/0! | Wau | | | | | | wau | | | | | |
| Kapoeta East | 0 | 0% | Kapoeta East | 0 | #DIV/0! | | | | | | lur | River | | | | | |
| Kapoeta North | 0 | 0% | Kapoeta North | 0 | #DIV/0! | Jur River | | | | | 501 | | | | | | |
| Kapoeta South | 0 | 0% | Kapoeta South | 0 | #DIV/0! | | | | | | | Renk | | | | | |
| Lafon | 0 | 0% | Lafon | 0 | #DIV/0! | Renk | | | | | | | | | | | |
| Magwi | 0 | 0% | Magwi | 0 | #DIV/0! | Melut | | | | | | /lelut | | | | | |
| Torit | 0 | 0% | Torit | 0 | #DIV/0! | weiut | | | | | | | | | | | |
| Akobo | 0 | 0% | Akobo | 0 | #DIV/0! | Malakal | | | | | M | lakal | | | | | |
| Ayod | 0 | 0% | Ayod | 0 | #DIV/0! | IVIGICINGI | | | | | | | | | | | |
| Bor South | 0 | 0% | Bor South | 0 | #DIV/0! | Maban | | | | | N | aban | | | | | |
| Canal | 0 | 0% | Canal | 0 | #DIV/0! | | | | | | | | | | | | |
| Duk | 0 | 0% | Duk | 0 | #DIV/0! | Longochuk | | | | | Long | chuk | | | | | |
| Fangak | 0 | 0% | Fangak | 0 | #DIV/0! | 5 | | | | | | | | | | | |
| Nyirol | 0 | 0% | Nyirol | 0 | #DIV/0! | Baliet | | | | | | Baliet | | | | | |
| Pibor | 0 | 0% | Pibor | 0 | #DIV/0! | | | | | | | | | | | | |
| Pochalla | 0 | 0% | Pochalla | 0 | #DIV/0! | Pariang | | | | | Pa | riang | | | | | |
| Twic East | 0 | 0% | Twic East | 0 | #DIV/0! | | | | | | | ayom | | | | | |
| Uror | 0 | 0% | Uror | 0 | #DIV/0! | Mayom | | | | | 101 | ayoni | | | | | |
| Abiemnhom | 0 | 0% | Abiemnhom | 0 | #DIV/0! | | | | | | | Leer | | | | | |
| Guit | 0 | 0% | Guit | 0 | #DIV/0! | Leer | | | | | | Leei | | | | | |
| Koch | 0 | 0% | Koch | 0 | #DIV/0! | Cuit | | | | | | Guit | | | | | |
| Leer | 0 | 0% | Leer | 0 | #DIV/0! | Guit | | | | | | | | | | | |
| Mayendit | 0 | 0% | Mayendit | 0 | #DIV/0! | Uror | | | | | | Uror | | | | | |
| Mayom | 0 | 0% | Mayom | 0 | #DIV/0! | 0101 | | | | | | | | | | | |
| Panyijiar | 0 | 0% | Panyijiar | 0 | #DIV/0! | Pochalla | | | | | Po | halla | | | | | |
| Pariang | 0 | 0% | Pariang | 0 | #DIV/0! | r oonana | | | | | | | | | | | |
| Rubkona | 0 | 0% | Rubkona | 0 | #DIV/0! | Nyirol | | | | | | lyirol | | | | | |
| Baliet | 0 | 0% | Baliet | 0 | #DIV/0! | | | | | | | | | | | | |
| Fashoda | 0 | 0% | Fashoda | 0 | #DIV/0! | Duk | | | | | | Duk | | | | | |
| Longochuk | 0 | 0% | Longochuk | 0 | #DIV/0! | | | | | | | | | | | | |
| Luakpiny/Nasir | 0 | 0% | Luakpiny/Nasir | 0 | #DIV/0! | Bor South | | | | | Bor | outh | | | | | |
| Maban | 0 | 0% | Maban | 0 | #DIV/0! | | | | | | | haha . | | | | | |
| Maiwut | 0 | 0% | Maiwut | 0 | #DIV/0! | Akobo | | | | | | kobo | | | | | |
| Malakal | 10 | 100% | Malakal | 0 | #DIV/0! | | | | | | | loguri | | | | | |
| Manyo | 0 | 0% | Manyo | 0 | #DIV/0! | Magwi | | | | | I IIIIIIIIIIIIIIIIIIIIIIIIIIIIIIIIIIII | lagwi | | | | | |
| Melut | 0 | 0% | Melut | 0 | #DIV/0! | Kapoeta South | | | | | Kapoeta | outh | | | | | |
| Panyikang | 0 | 0% | Panyikang | 0 | #DIV/0! | Rapueta South | | | | | Rapoeta | | | | | | |
| Renk | 0 | 0% | Renk | 0 | #DIV/0! | Kapoeta East | | | | | Kapoet | East | | | | | |
| Ulang | 0 | 0% | Ulang | 0 | #DIV/0! | napoeta Eust | | | | | | | | | | | |
| Jur River | 0 | 0% | Jur River | 0 | #DIV/0! | Budi | | | | | | Budi | | | | | |
| Raga | 0 | 0% | Raga | 0 | #DIV/0! | | | | | | | | | | | | |
| Wau | 0 | 0% | Wau | 0 | #DIV/0! | Terekeka | | | | | Ter | ekeka | | | | | |
| Ezo | 0 | 0% | Ezo | 0 | #DIV/0! | | | | | | | | | | | | |
| Ibba | 0 | 0% | Ibba | 0 | #DIV/0! | Juba | | | | | | Juba | | | | | |
| Maridi | 0 | 0% | Maridi | 0 | #DIV/0! | | | | | | | | | | | | |
| Mundri East | 0 | 0% | Mundri East | 0 | #DIV/0! | White Nile (Sudan) | | | | | White Nile (S | ıdan) | | | | | |
| Mundri West | 0 | 0% | Mundri West | 0 | #DIV/0! | 0 | 2 | 4 | 6 8 | 1 | 0 12 | 0 | 0.2 | 0.4 | 0.6 | 0.8 | 1 |
| Total | 10 | 100% | Total | 0 | #DIV/0! | 0 | | | 0 | - | | | | | | | |

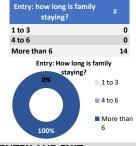
Movement Trend Tracking (MTT) - SNAPSHOT Dethoma 2





Yes

No



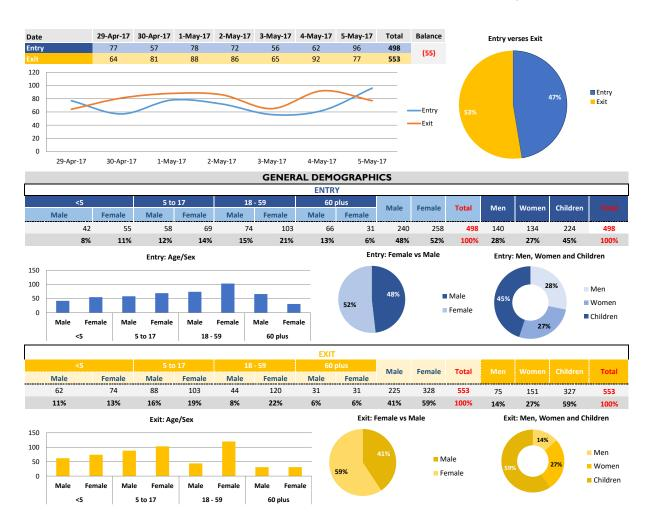
REASONS FOR ENTRY AND EXIT

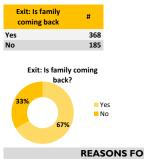
| ENTRY | Insecurity | Uncomfortabl e living conditions | Food | Health | Education | Rejoining family | Employment Opportunities | Managing farm | Other |
|--------|------------|--|------|--------|-----------|---------------------|-----------------------------|------------------|-------|
| 30-Apr | - | 4 | - | | - | | - | | - |
| 1-May | - | - | - | | - | | | | - |
| 2-May | - | - | - | - | - | - | - | - | - |
| 3-May | - | - | - | | - | | - | - | - |
| 4-May | - | - | - | | - | | 3 | | - |
| 5-May | - | 4 | - | 3 | - | | - | - | - |
| 6-May | - | - | - | - | - | - | - | - | - |

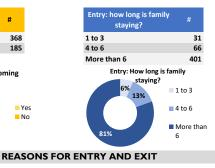
| EXIT | Insecurity | Uncomfortabl e living conditions | Food | Health | Education | Rejoining family | Employment Opportunities | Managing farm | Other |
|--------|------------|--|------|--------|-----------|---------------------|-----------------------------|------------------|-------|
| 30-Apr | - | - | - | | | - | - | - | - |
| 1-May | | - | - | - | - | - | - | - | - |
| 2-May | - | - | - | | | - | - | - | - |
| 3-May | - | - | - | - | - | - | - | - | - |
| 4-May | | - | - | - | - | - | - | - | - |
| 5-May | - | - | - | - | - | - | - | - | - |
| 6-May | - | - | - | - | - | - | - | - | - |

| | | | | | | | LO | CATIO | N | | | | | | | | |
|------------------------|---------|-----------|--------------------|--------|--------------------|--------------------|--------|-------|---|----|--------------------|-----|-----------|-----------|------|-----|---|
| County | En | | | | xit | | Entry | from | | | | | Destinati | ion after | ovit | | |
| | # | % | County | # | % | | Liitiy | nom | | | | | Destinati | ion alter | exit | | |
| White Nile (Sudan) | 0 | 0% | White Nile (Sudan) | 0 | #DIV/0! | | | | | | | | | | | | |
| Khartoum (Sudan) | 0 | 0% | Khartoum (Sudan) | 0 | #DIV/0! | | | | | | | I | 1 | 1 | 1 | I. | 1 |
| Juba | 4 | 29% | Juba | 0 | #DIV/0! | | | | | | Mundri East | | | | | | |
| Morobo | 0 | 0% | Morobo | 0 | #DIV/0! | Mundri East | | | | | Wulluff East | | | | | | |
| Terekeka | 0 | 0% | Terekeka | 0 | #DIV/0! | | | | | | Ibba | | | | | | |
| Yei | 0 | 0% | Yei | 0 | #DIV/0! | Ibba | | | | | 1554 | | | | | | |
| Budi | 0 | 0% | Budi | 0 | #DIV/0! | | | | | | Wau | | | | | | |
| Ikotos | 0 | 0% | Ikotos | 0 | #DIV/0! | Wau | | | | | | | | | | | |
| Kapoeta East | 0 | 0% | Kapoeta East | 0 | #DIV/0! | Jur River | | | | | Jur River | | | | | | |
| Kapoeta North | 0 | 0% | Kapoeta North | 0 0 | #DIV/0! | Jul River | | | | | | | | | | | |
| Kapoeta South Lafon | 0 | 0% | Kapoeta South | | #DIV/0! | Renk | | | | | Renk | | | | | | |
| | 0 | 0% 0% | Lafon | 0 0 | #DIV/0! | henk | | | | | | | | | | | |
| Magwi Torit | | 0% | Magwi Torit | 0 | #DIV/0! | Melut | | | | | Melut | | | | | | |
| Akobo | 0 | 0% 0% | Akobo | 0 | #DIV/0! #DIV/0! | | | | | | | | | | | | |
| Ayod | 0 | 0% | Ayod | 0 | #DIV/0! | Malakal | | | | | Malakal | | | | | | |
| Bor South | 0 | 0% | Bor South | 0 | #DIV/0! | | | | | | Maban | | | | | | |
| Canal | 0 | 0% | Canal | 0 | #DIV/0! | Maban | | | | | Waban | | | | | | |
| Duk | 0 | 0% | Duk | 0 | #DIV/0! | | | | | | Longochuk | | | | | | |
| Fangak | 0 | 0% | Fangak | 0 | #DIV/0! | Longochuk | | | | | Longoonuk | | | | | | |
| Nyirol | 0 | 0% | Nyirol | 0 | #DIV/0! | Baliet | | | | | Baliet | | | | | | |
| Pibor | 0 | 0% | Pibor | 0 | #DIV/0! | Ballet | | | | | | | | | | | |
| Pochalla | 0 | 0% | Pochalla | 0 | #DIV/0! | Pariang | | | | | Pariang | | | | | | |
| Twic East | 0 | 0% | Twic East | 0 | #DIV/0! | - childing | | | | | | | | | | | |
| Uror | 0 | 0% | Uror | 0 | #DIV/0! | Mayom | | | | | Mayom | | | | | | |
| Abiemnhom | 0 | 0% | Abiemnhom | 0 | #DIV/0! | | | | | | | | | | | | |
| Guit | 0 | 0% | Guit | 0 | #DIV/0! | Leer | | | | | Leer | | | | | | |
| Koch | 0 | 0% | Koch | 0 | #DIV/0! | | | | | | Cuit | | | | | | |
| Leer | 0 | 0% | Leer | 0 | #DIV/0! | Guit | | | | | Guit | | | | | | |
| Mayendit | 0 | 0% | Mayendit | 0 | #DIV/0! | | | | | | Uror | | | | | | |
| Mayom | 0 | 0% | Mayom | 0 | #DIV/0! | Uror | | | | | | | | | | | |
| Panyijiar | 0 | 0% | Panyijiar | 0 | #DIV/0! | Pochalla | | | | | Pochalla | | | | | | |
| Pariang | 0 | 0% | Pariang | 0 | #DIV/0! | Fochalia | | | | | | | | | | | |
| Rubkona | 0 | 0% | Rubkona | 0 | #DIV/0! | Nyirol | | | | | Nyirol | | | | | | |
| Baliet | 0 | 0% | Baliet | 0 | #DIV/0! | | | | | | | | | | | | |
| Fashoda | 0 | 0% | Fashoda | 0 | #DIV/0! | Duk | | | | | Duk | | | | | | |
| Longochuk | 0 | 0% | Longochuk | 0 | #DIV/0! | | | | | | | | | | | | |
| Luakpiny/Nasir | 0 | 0% | Luakpiny/Nasir | 0 | #DIV/0! | Bor South | | | | | Bor South | | | | | | |
| Maban | 0 | 0% | Maban | 0 | #DIV/0! | | | | | | Akobo | | | | | | |
| Maiwut | 0 | 0% | Maiwut | 0 | #DIV/0! | Akobo | | | | | AKODO | | | | | | |
| Malakal | 10 0 | 71% 0% | Malakal Manyo | 0 0 | #DIV/0! | Magwi | | | | | Magwi | | | | | | |
| Manyo Melut | 0 | 0% 0% | Manyo Melut | 0 | #DIV/0! | ividgwi | | | | | 1410g WI | | | | | | |
| | 0 | 0% | Panyikang | 0 | #DIV/0! #DIV/0! | Kapoeta South | | | | | Kapoeta South | | | | | | |
| Panyikang Renk | 0 | 0% | Renk | 0 | #DIV/0! #DIV/0! | hapoeta bouth | | | | | | | | | | | |
| Ulang | 0 | 0% | Ulang | 0 | #DIV/0! | Kapoeta East | | | | | Kapoeta East | | | | | | |
| Jur River | 0 | 0% | Jur River | 0 | #DIV/0! | | | | | | | | | | | | |
| Raga | 0 | 0% | Raga | 0 | #DIV/0! | Budi | | | | | Budi | | | | | | |
| Wau | 0 | 0% | Wau | 0 | #DIV/0! | | | | | | | | | | | | |
| Ezo | 0 | 0% | Ezo | 0 | #DIV/0! | Terekeka | | | | | Terekeka | | | | | | |
| Ibba | 0 | 0% | Ibba | 0 | #DIV/0! | h.h. | | | | | Juba | | | | | | |
| Maridi | 0 | 0% | Maridi | 0 | #DIV/0! | Juba | | | | | Juba | | | | | | |
| Mundri East | 0 | 0% | Mundri East | 0 | #DIV/0! | White Nile (Sudan) | | | | | White Nile (Sudan) | | | | | | |
| Mundri West | 0 | 0% | Mundri West | 0 | #DIV/0! | · · · <u> </u> | 2 4 | 6 | | | | 0 (|).2 (| 0.4 | 0.6 | | |
| | | | | | | 0 | | | 8 | 10 | | | | | | 0.8 | 1 |

Movement Trend Tracking (MTT) - SNAPSHOT Renk







| ENTRY | Insecurity | Uncomfortabl e living conditions | Food | Health | Education | Rejoining family | Employment Opportunities | Managing farm | Other |
|--------|------------|--|------|--------|-----------|---------------------|-----------------------------|------------------|-------|
| 29-Apr | - | 5 | 4 | - | - | 34 | 17 | 14 | 3 |
| 30-Apr | 8 | - | 9 | - | - | 29 | - | 11 | - |
| 1-May | 10 | - | 7 | - | - | 30 | 10 | 14 | 7 |
| 2-May | 7 | 5 | - | - | 7 | 37 | - | 10 | 6 |
| 3-May | - | - | 10 | - | - | 18 | 5 | 19 | 4 |
| 4-May | 11 | - | 4 | - | - | 32 | 11 | 4 | - |
| 5-May | 22 | 15 | 10 | - | - | 29 | 6 | 11 | 3 |

| EXIT | Insecurity | Uncomfortabl e living conditions | Food | Health | Education | Rejoining family | Employment Opportunities | Managing farm | Other |
|--------|------------|--|------|--------|-----------|---------------------|-----------------------------|------------------|-------|
| 29-Apr | 15 | - | 15 | 5 | - | 17 | 7 | 5 | - |
| 30-Apr | 6 | - | 13 | 3 | - | 34 | 17 | 8 | - |
| 1-May | 4 | - | 51 | - | - | 7 | 18 | 8 | - |
| 2-May | - | - | 40 | - | 6 | 21 | 5 | 14 | - |
| 3-May | - | - | 29 | - | - | 10 | 16 | 10 | - |
| 4-May | 7 | - | 33 | 3 | - | 12 | 12 | 19 | 6 |
| 5-May | 17 | 6 | 23 | - | - | 20 | - | 10 | 1 |

| | | | | | | | | LOCATI | LOCATION | | | | | | | | | | | | | |
|--------------------------|-------------------|-----------|--------------------|---------|-----------|--------------------|------------|--------|----------|----|--------------------|------|----|------------------------|----|----|----|----|--|--|--|--|
| County | County Entry Exit | | | | | | Entry from | | | | | | | Destination after exit | | | | | | | | |
| | # | % | County | # | % | | | | | | | | | | | | | | | | | |
| White Nile (Sudan) | 0 | 0% | White Nile (Sudan) | 0 | 0% | | | | | | | | | | | | | | | | | |
| Khartoum (Sudan) Juba | 0 | 0% 22% | Khartoum (Sudan) | 0 28 | 0% | | | | | | | 1 | 1 | 1 | | | 1 | 1 | | | | |
| Morobo | 71 0 | 0% | Juba Morobo | 28 | 15% 0% | | | | | | Mundri East | | | | | | | | | | | |
| Terekeka | 0 | 0% | Terekeka | 0 | 0% | Mundri East | | | | | | | | | | | | | | | | |
| Yei | 0 | 0% | Yei | 0 | 0% | the base | | | | | Ibba | | | | | | | | | | | |
| Budi | 0 | 0% | Budi | 0 | 0% | Ibba | | | | | | | | | | | | | | | | |
| Ikotos | 0 | 0% | Ikotos | 0 | 0% | Wau | | | | | Wau | | | | | | | | | | | |
| Kapoeta East | 0 | 0% | Kapoeta East | 0 | 0% | Waa | | | | | | | | | | | | | | | | |
| Kapoeta North | 0 | 0% | Kapoeta North | 0 | 0% | Jur River | | | | | Jur River | | | | | | | | | | | |
| Kapoeta South | 0 | 0% | Kapoeta South | 0 | 0% | | | | | | Renk | | | | | | | | | | | |
| Lafon | 0 | 0% | Lafon | 0 | 0% | Renk | | | | | Relik | | | | | | | | | | | |
| Magwi | 0 | 0% | Magwi | 0 | 0% | | | | | | Melut | | | _ | | | - | | | | | |
| Torit | 0 | 0% | Torit | 0 | 0% | Melut | | | | | | | | | | | | | | | | |
| Akobo | 0 | 0% | Akobo | 0 | 0% | Malakal | | | | | Malakal | | | | | | | | | | | |
| Ayod | 0 | 0% | Ayod | 0 | 0% | IVIdIdKdI | | | | | | | | | | | | | | | | |
| Bor South | 0 | 0% | Bor South | 0 | 0% | Maban | | | | | Maban | | | | | | | | | | | |
| Canal | 0 | 0% | Canal | 0 | 0% | | | | | | | | | | | | | | | | | |
| Duk | 0 | 0% | Duk | 0 | 0% | Longochuk | | | | | Longochuk | | | | | | | | | | | |
| Fangak | 0 | 0% | Fangak | 0 | 0% | | | | | | Baliet | | | | | | | | | | | |
| Nyirol Pibor | 0 | 0% | Nyirol | 0 | 0% | Baliet | | | | | Ballet | | | | | | | | | | | |
| Pibor Pochalla | 0 | 0% 0% | Pibor Pochalla | 0 | 0% 0% | | | | | | Pariang | | | | | | | | | | | |
| Twic East | 0 | 0% | Twic East | 0 | 0% | Pariang | | | | | | | | | | | | | | | | |
| Uror | 0 | 0% | Uror | 0 | 0% | Mayom | | | | | Mayom | | | | | | | | | | | |
| Abiemnhom | 0 | 0% | Abiemnhom | 0 | 0% | Wayon | | | | | | | | | | | | | | | | |
| Guit | 0 | 0% | Guit | 0 | 0% | Leer | | | | | Leer | | | | | | | | | | | |
| Koch | 0 | 0% | Koch | 0 | 0% | | | | | | | | | | | | | | | | | |
| Leer | 0 | 0% | Leer | 0 | 0% | Guit | | | | | Guit | | | | | | | | | | | |
| Mayendit | 0 | 0% | Mayendit | 0 | 0% | | | | | | Uror | | | | | | | | | | | |
| Mayom | 0 | 0% | Mayom | 0 | 0% | Uror | | | | | 0101 | | | | | | | | | | | |
| Panyijiar | 0 | 0% | Panyijiar | 0 | 0% | Pochalla | | | | | Pochalla | | | | | | | | | | | |
| Pariang | 0 | 0% | Pariang | 0 | 0% | POUIdild | | | | | | | | | | | | | | | | |
| Rubkona | 0 | 0% | Rubkona | 0 | 0% | Nyirol | | | | | Nyirol | | | | | | | | | | | |
| Baliet | 0 | 0% | Baliet | 30 | 16% | | | | | | | | | | | | | | | | | |
| Fashoda | 0 | 0% | Fashoda | 0 | 0% | Duk | | | | | Duk | | | | | | | | | | | |
| Longochuk | 0 | 0% | Longochuk | 0 | 0% | | | | | | | | | | | | | | | | | |
| Luakpiny/Nasir | 0 | 0% | Luakpiny/Nasir | 0 | 0% | Bor South | | | | | Bor South | | | | | | | | | | | |
| Maban Maiwut | 0 | 0% 0% | Maban Maiwut | 8 0 | 4% 0% | | | | | | Akobo | | | | | | | | | | | |
| Malakal | 158 | 50% | Malakal | 33 | 0% 17% | Akobo | | | | | AK000 | | | | | | | | | | | |
| Manyo | 158 | 0% | Manyo | 0 | 0% | Magwi | | | | | Magwi | | | | | | | | | | | |
| Melut | 72 | 23% | Melut | 61 | 32% | | | | | | | | | | | | | | | | | |
| Panyikang | 0 | 0% | Panyikang | 0 | 0% | Kapoeta South | | | | | Kapoeta South | | | | | | | | | | | |
| Renk | 15 | 5% | Renk | 32 | 17% | | | | | | | | | | | | | | | | | |
| Ulang | 0 | 0% | Ulang | 0 | 0% | Kapoeta East | | | | | Kapoeta East | | | | | | | | | | | |
| Jur River | 0 | 0% | Jur River | 0 | 0% | | | | | | p | | | | | | | | | | | |
| Raga | 0 | 0% | Raga | 0 | 0% | Budi | | | | | Budi | | | | | | | | | | | |
| Wau | 0 | 0% | Wau | 0 | 0% | Terekeka | | | | | Terekeka | | | | | | | | | | | |
| Ezo | 0 | 0% | Ezo | 0 | 0% | TETEKEKA | | | | | i ci ekeka | | | | | | | | | | | |
| Ibba | 0 | 0% | Ibba | 0 | 0% | Juba | | | | | Juba | | | - | | | | | | | | |
| Maridi | 0 | 0% | Maridi | 0 | 0% | 5454 | | | | | | | | | | | | | | | | |
| Mundri East | 0 | 0% | Mundri East | 0 | 0% | White Nile (Sudan) | | | | | White Nile (Sudan) | | | | | | | | | | | |
| Mundri West | 0 | 0% | Mundri West | 0 | 0% | | 0 5 | 50 1 | 100 15 | 50 | 200 (|) 10 | 20 | 30 | 40 | 50 | 60 | 70 | | | | |
| Total | 316 | 100% | Total | 192 | 100% | | - | - | | | | | | | | | | | | | | |