



# **UGANDA MULTI-HAZARD INFOGRAPHIC**

Response/DRR Platform







## Overview of affected population



34%



2,718 Individuals **453** Households INTERNALLY DISPALCED

Male





Female 66%

CHILDREN<18 Ö

38%



**ADULTS (19 - 64)** 



### March 2022 observations

- O Fires, heavy storms/hailstorms, floods, lightning, transport related accidents and drought were the main disasters experienced in March.
- O A total of 9,918 individual were affected representing 3,672 households. 2.718 individuals from 453 households were internally displaced by disasters.
- O Adults (19-64) were the most affected (47%), followed by children <18 (38%) and the elderly >64 (15%).
- O The most pressing needs are health and hygiene related.
- O So far in 2022, 14,671 individuals have been affected by disasters, representing 4,800 households. A total of 3,198 individuals representing 533 households have been Internally displaced.
- O Overall, near normal (average) to above normal (enhanced) rainfall is predicted over most parts of the country with high probability of occurrence over parts of north-eastern Uganda. This is most likely to trigger hazards such as floods, heavy storms/hail and landslides in areas prone to such disasters (notably the Elgon, Teso and Rwenzori regions).

## 2022 Cumulative observations

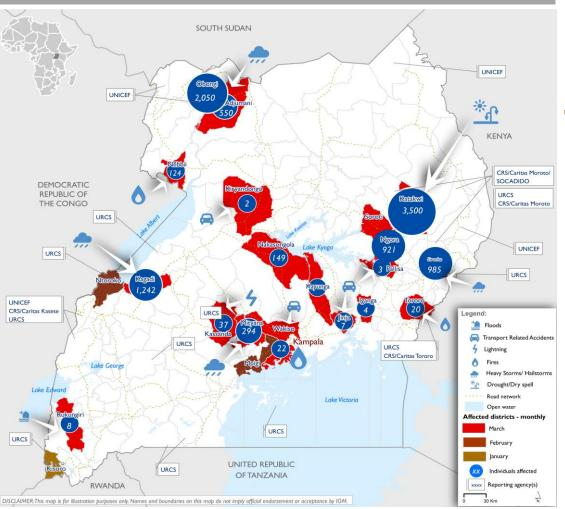
14,671 Individuals 4.800 Households



3.198 IDPs

**533** Households

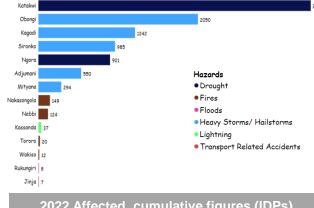
## Affected Districts by Disasters - March 2022



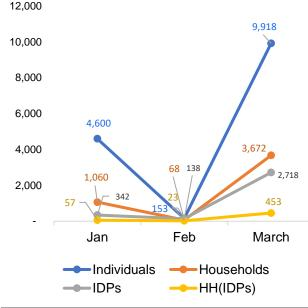
#### Needs rank assessment per Subcounty

		Adjunasi	lganga	Juja	a Kagadi Kassanda			Katakwi Kiryandos		Mityana		Nakasongola	Nobbi	Ngora (	Obong	Palisa	Rukungir	i Sironko	Tororo	Waliso					
	Sebcounty	Pacara	Control Division	Kakira Tova Council	Muhorro	Kassanda	Toroma	Magara	Kiryandongo	Ssekanyongi	Bbanda	Migeers Town Council	Nyarasur	Ngoro	hulo	Pallisa	Bilings	Sironko Town Council	Western Division	Kacangati Town Council	Kakiri Tova Council	Division A	Kakiri Town Council	Kakiri Town Council	Kasangati Town Coun
frgiese promotion 2 2 2 5 5 5 2 2 5 3 1 3 2 5 1 2 4 3 5 5 2 2 1 3 3 3 5 5 5 5 5 5 5 5 5 5 5 5 5 5 5 5	fealth	2	2	5	1	2	2		3		3			2	1	2	- 4	2	- 1	3	- 1	3	3	1	2
	lygiene promotion	2	2	5	5	2	2	- 5	3	- 1	3	2	5	-1	2	4	3	5	2	2	- 1	3	3	5	1

## Most affected districts in March



## 2022 Affected cumulative figures (IDPs)



#### **Data Sources**





