UGANDA MULTI-HAZARD INFOGRAPHIC

DISTRICTS AFFECTED BY DISASTERS FROM NOVEMBER TO DATE 2021

Response/DRR Platform

SOUTH SUDAN

UNICEF

KENYA

URCS

Terror attack

Collapsed building

Transport accidents

CRS/Caritas Moroto SOCADIDO

CRS/Caritas Moroto

Kaabon

CRS/Caritas Tororo





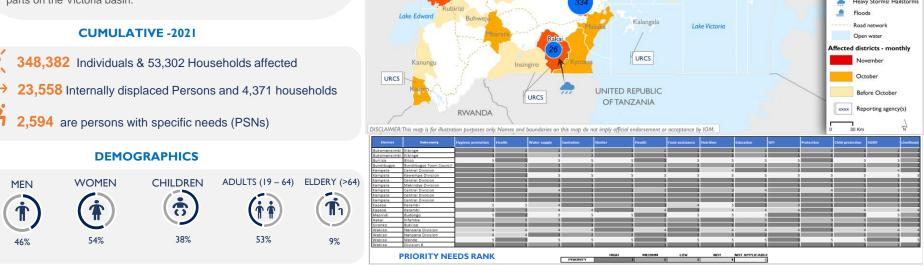
OVERVIEW

3,071 Individuals & 642 Households affected 45 Internally displaced Persons and 381 households **37** Are persons with specific needs (PSNs)

November to date 2021

- O In November, the nation experienced floods, heavy storms/hailstorms, transport-related accidents. Structures/Buildings/Earth/Quarry and the two explosions that rocked Kampala city, killing at least seven people.
- O Floods were reported in Kasese in the west and Kampala, affecting 685 individuals. At least 994 persons were affected by heavy storms/hailstorms in Rakai, Kasese, Sironko and Bukomansimbi; 850 by fires in Wakiso and Bundibugyo; 358 by terrorism in Kampala; and 182 by transport-related accidents and collapse of buildings in Masindi, Buliisa, Kampala and Wakiso.
- O Hazards affected 3,071 persons in 642 households; 46% of the affected were male, 54% were female and 53% adults.
- O 745 individuals and 381 households were internally displaced, with 37 identified as persons with special needs.
- O There is high priority need for hygiene promotion, health, water supply, sanitation, shelter, food assistance, NFIs, among others.
- O Precipitation levels continue to decrease as the SOND rainy season comes to an end. Basing on the UNMA rainfall forecast, below-normal rains are expected in the eastern and north-eastern regions and some parts on the Victoria basin.





DEMOCRATIC

REPUBLIC OF

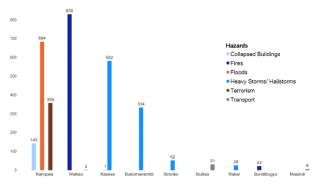
THE CONGO

URCS

UNICEF


CRS/Caritas Kasese

MOST AFFECTED DISTRICTS





PSN AFFECTED BY DISASTER



RAINFALL FORECAST FOR DECEMBER 2021

