



UGANDA MULTI-HAZARD INFOGRAPHIC

Response/DRR Platform

Published: 1st March 2022







Overview of affected population

153 Individuals68 Households





Demographics





56% FAMALE

CHILDREN<18

MALE 44%





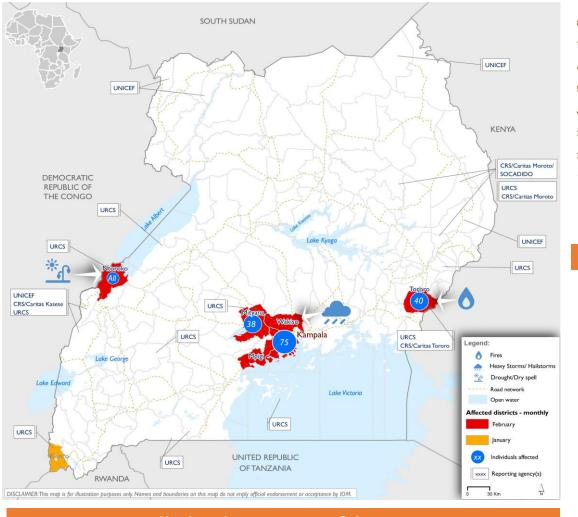


0,

February 2022 observations

- Fires, heavy storms/hailstorms and drought are the major hazards that were reported in February. Fires were reported in Tororo district, heavy storms/hailstorms (Mityana, Wakiso & Mpigi) and drought (District in the cattle corridor like Ntoroko & Karamoja sub-region).
- O A total of 153 individual were affected representing 68 households and 23 households were internally displaced.
- O Adults(19-64) were the mostly affected (73%), followed by children <18 (22%) and the elderly >64 (6%).
- O The most pressing needs are psycho-social support, food and shelter.
- O Overall, above normal (enhanced) rainfall is predicted across much of the country, with probability of higher than average precipitation over parts of Northeastern Uganda, as forecast by UNMA (Uganda National Meteorological Authority). The onset of seasonal rains is expected from late February to early March and from mid March to early April in several areas. These have a high potential to trigger hazards like floods, heavy storms/hailstorm & landslides.

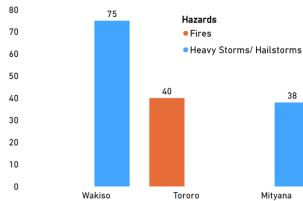
Affected Districts by Disasters – February 2022



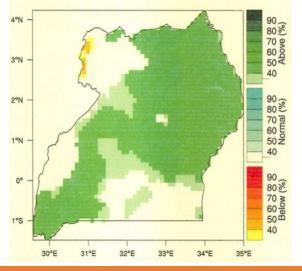
Needs rank assessment per Subcounty

Tororo Western Division 4 5 4 4 2 4	District Subcounty Health Water supply Sanitation Hygiene promo Shelter Food assistance Nutrition Education NFI Protection Child protection SGBV	Livelihood
	Tororo Western Division 4 5 4 4 2 4 4 4 4 4 4 4	4 1
Wakiso Division A 3 3 3 3 1 3 1 3 4 4 1 1 1 1 1		3 3
	Wakiso Division A 3 3 3 1 3 4 4 1 1 1 1	1 1

Most affected districts



March to May 2022 Seasonal Rainfall Outlook



Data Sources











