

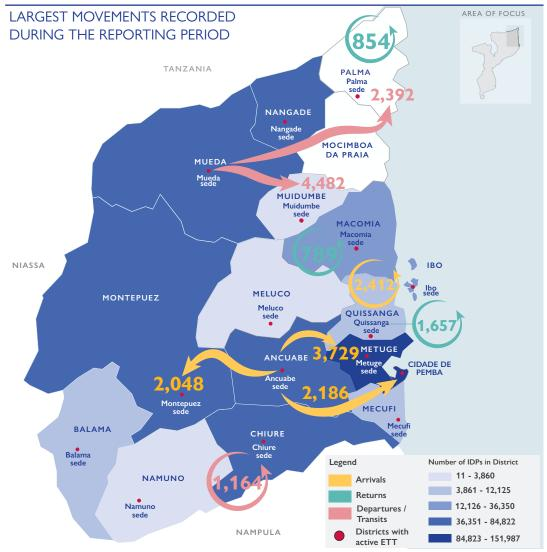
DISPLACEMENT TRACKING MATRIX - Mozambique EMERGENCY TRACKING TOOL (ETT)

DTM Emergency Tracking Tool (ETT) is deployed to track and provide up-to-date information on sudden displacement and other population movements



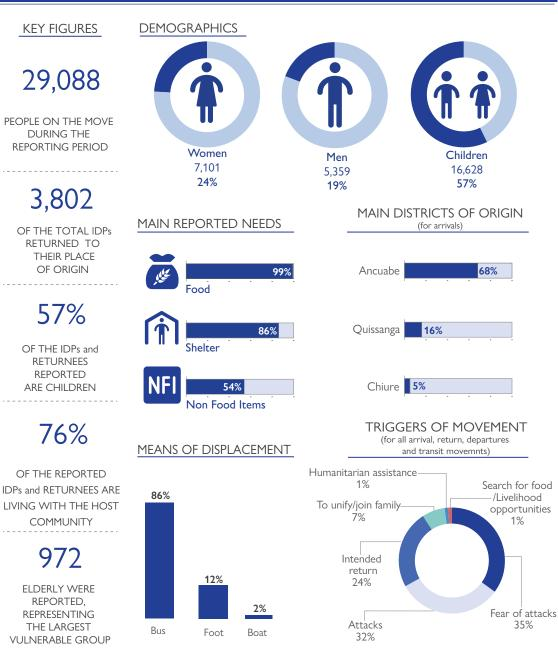
ETT Report: No. 164/29 June - 12 July 2022

During the reporting period (29 June to 12 July 2022), a total of 297 movements were recorded - 215 arrivals (15,957 individuals), 13 transits (6,874 individuals), 30 returns (3,802 individuals), and 39 departures (2,455 individuals). The largest arrival movements were recorded in Metuge (4,712 individuals), Quissanga (2,915 individuals), Cidade de Pemba (2,186 individuals), Montepuez (2,048 individuals), and Macomia (1,005 individuals). The largest transit movement was recorded in Mueda (6,874 individuals). The largest return movements were observed in Quissanga (1,657 individuals), Palma (854 individuals) and Macomia (789 individuals). The largest departure movements were observed in Chiure (1,164 individuals) and Montepuez (456 individuals). Of the total population, 37 per cent of mobile groups were displaced for the first time, and 63 per cent of reported individuals have been displaced more than once prior to this movement.



The depiction and use of boundaries, geographic names, and related data shown on maps and included in this report are not warranted to be error free nor do they imply judgment on the legal status of any territory, endorsement or acceptance of such boundaries by IOM.

Creation date: 13 July 2022 | Source: IOM ETT | Feedback: DTMMozambique@iom.int | Displacement.iom.int/Mozambique | @IOM_Mozambique



When quoting, paraphrasing, or in any other way using the information mentioned in this report, the source needs to be stated appropriately as follows: : "The International Organization for Migration July, 2022, Displacement Tracking Matrix"



8

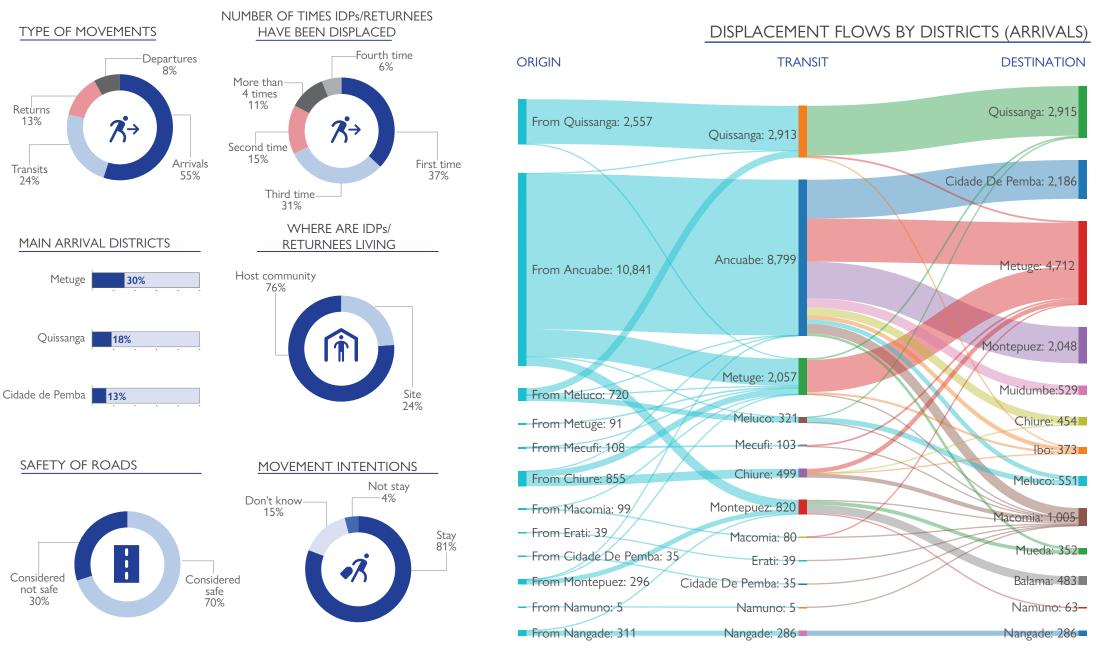
USAID

SUPPORTED BY:

🖉 Irish Aid

Rialtas na hÉireann Government of Ireland





 Website : https://displacement.iom.int/mozambique

 Feedback: DTMMozambique@iom.int

 @IOM_Mozambique

When quoting, paraphrasing, or in any other way using the information mentioned in this report, the source needs to be stated appropriately as follows:"The International Organization for Migration, July, 2022, Displacement Tracking Matrix"







VULNERABILITIES BY LOCALITY (ARRIVALS)

| District/Locality | Total number of Individuals | Unaccompanied/separated children | Pregnant women | Elderly | People with disabilities | People with chronic disease |
|---|-----------------------------|----------------------------------|----------------|---------|--------------------------|-----------------------------|
| Metuge | 4,712 | 120 | 122 | 154 | 27 | 1 |
| Mieze | 2,856 | 117 | 84 | 122 | | |
| Nacuta | 1,805 | 3 | 38 | | | - |
| Nangua1 | 51 | - | | 2 | | - |
| Quissanga | 2,915 | - | 29 | 82 | | |
| Bilibiza | 926 | - | - | 20 | | 3 |
| Maua | 387 | - | - | 13 | | - |
| Nacoja Nivico | 20 365 | - | 1 | | | - |
| Tandanhangue | 66 | - | | 7 | | 2 |
| Tapara | 460 | - | 5 | | | |
| Tororo | 691 | - | 6 | 14 | - | - |
| Cidade De Pemba | 2,186 | - | 17 | 63 | 11 | - |
| Alto Gingone | 41 | - | - | - | - | - |
| Cariacó | 57 | - | 2 | 2 | | - |
| Chuíba | 152 | - | - | 16 | - | - |
| Eduardo Mondlane | 144 | - | - | - | - | - |
| Ingonane | 659 248 | - | 3 | 10 | | |
| Mahate Maringanha | 248 | - | - 1 | 4 | | - |
| Metula | 344 | - | - | 2 | | - |
| Muxara | 187 | - | 4 | | | - |
| Natite | 99 | - | 7 | 15 | 5 | - |
| Montepuez | 2,048 | - | 28 | 22 | 3 | - |
| Cidade de Montepuez | 112 | - | 4 | - | | - |
| Mapupulo | 71 | - | 7 | | | - |
| Massingir | 56 | - | - | 1 | | - |
| M'Pupene Unidade | 1,780 | - | 15 | | | |
| Macomia | 1,005 | - 5 | 17 | | | |
| | | 5 | 17 | | | 2 |
| Nanga A Napulubo | 12 721 | - 5 | - 10 | 1 | | - 2 |
| Sede | 272 | - | 7 | | | |
| Meluco | 551 | 14 | 14 | | | |
| Sede | 551 | 14 | 14 | | | |
| Muidumbe | 529 | 3 | 12 | | | |
| Muatide | 310 | 3 | 10 | | | |
| Sede | 219 | - 3 | 2 | | | - 5 |
| Balama | 483 | 19 | 7 | | | - |
| Sede | 16 | 2 | | | | |
| Ntete | 467 | 17 | 7 | - 4 | | |
| Chiure | 454 | 7 | 7 | | | - |
| Meriha | 127 | | 1 | | | |
| Vila de Chiúre | 327 | 7 | 6 | 8 | | |
| lbo | 373 | 6 | 9 | | | - |
| Quirimba | 321 | - | 4 | | | |
| Vila do Ibo | 52 | 6 | 5 | | | - |
| Mueda | 352 | - | 10 | 38 | - | - |
| Vila de Mueda | 352 | - | 10 | | | - |
| Nangade | 286 | - | - | 2 | | - |
| Bairro Chitunda | 90 | - | | - | - | |
| Bairro Chitchida Bairro Ndenganamade | 34 | - | | | | |
| Bairro Ntanga | 162 | - | - | 2 | | - |
| Namuno | 63 | 2 | - | 6 | | - |
| Sede | 63 | 2 | - | - | | |
| Grand Total | 15,957 | 176 | 272 | | | 13 |



Humanitarian Aid and Civil Protection Website : https://displacement.iom.int/mozambique Feedback: DTMMozambique@iom.int @IOM_Mozambique When quoting, paraphrasing, or in any other way using the information mentioned in this report, the source needs to be stated appropriately as follows: "The International Organization for Migration, July, 2022, Displacement Tracking Matrix"

