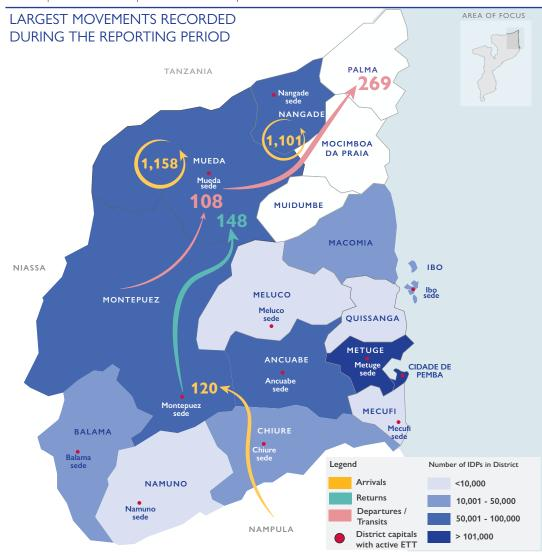


DISPLACEMENT TRACKING MATRIX - Mozambique EMERGENCY TRACKING TOOL (ETT)

DTM Emergency Tracking Tool (ETT) is deployed to track and provide up-to-date information on sudden displacement and other population movements

130

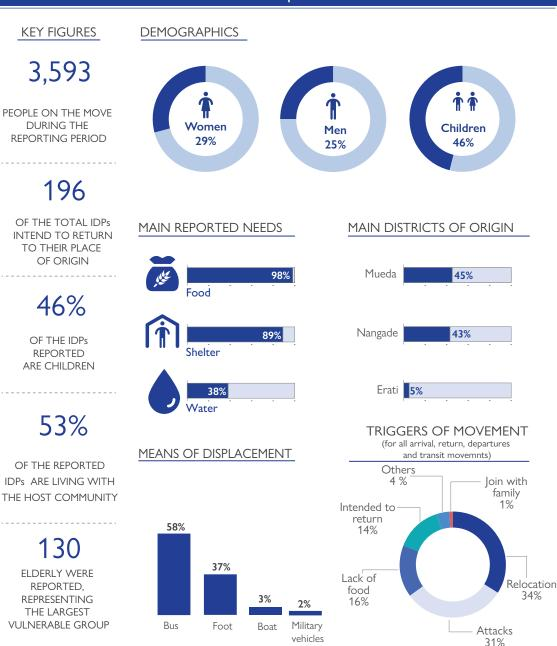
During the reporting period (27 October to 02 November 2021), a total of 65 movements were recorded - 30 arrivals (2,565 individuals), 22 departures (307 individuals), 7 transits (525 individuals), and 6 returns (196 individuals), Most arrivals were recorded in Mueda (1,158 individuals), Nangade (1,101 individuals), Montepuez (178 individuals) and Ibo (114 individuals). The largest departure was recorded in Montepuez (108 individuals). All intended return movements were observed from Montepuez (196 individuals). An estimated 31% of the population were displaced for the first time. Approximately 69% of reported IDPs were displaced more than once prior to this latest movement



The depiction and use of boundaries, geographic names, and related data shown on maps and included in this report are not warranted to be error free nor do they imply judgment on the legal status of any territory, endorsement or acceptance of such boundaries by IOM.

Creation date: 03 November 2021 | Source: IOM ETT | Feedback: DTMMozambique@iom.int | Displacement.iom.int/Mozambique | @IOM_Mozambique

ETT Report: No. 128/ 27 October - 02 November 2021



When quoting, paraphrasing, or in any other way using the information mentioned in this report, the source needs to be stated appropriately as follows: : "The International Organization for Migration November, 2021, Displacement Tracking Matrix"

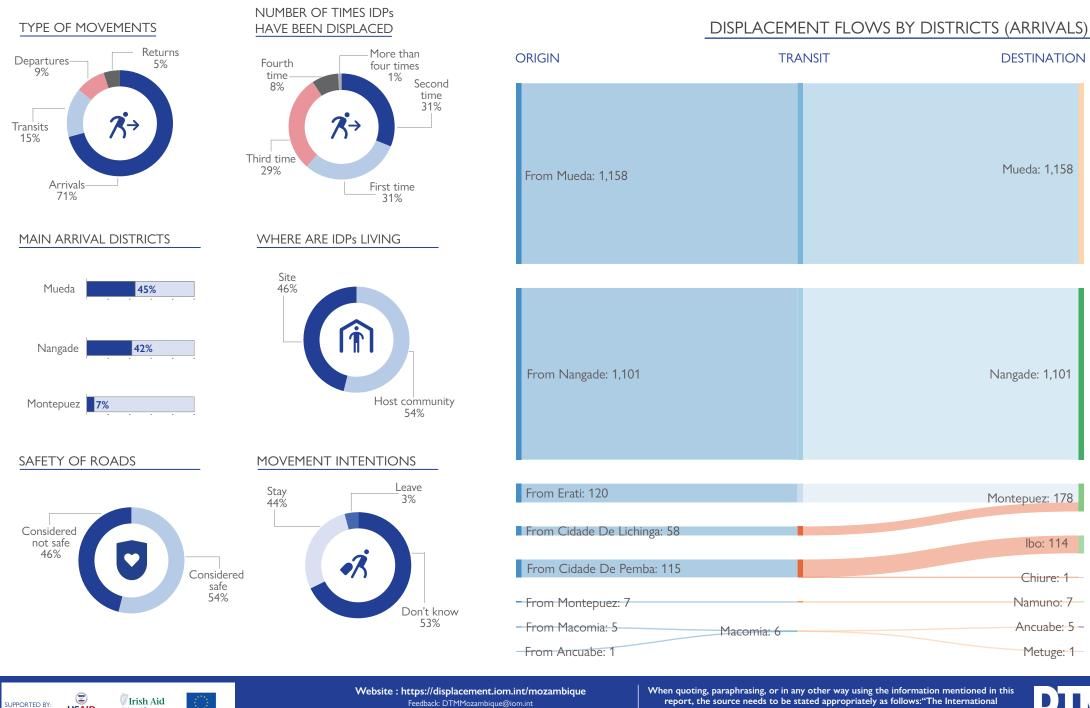


USAID

Rialtas na hÉireann Government of Ireland

Humanitarian Aid and Civil Protection





@IOM_Mozambique

report, the source needs to be stated appropriately as follows:"The International Organization for Migration, November, 2021, Displacement Tracking Matrix"





ABOUT THE EMERGENCY TRACKING TOOL (ETT)

Due to the volume and fluidity of population movements in Cabo Delgado and Nampula, IOM's Displacement Tracking Matrix (DTM) rolled out its Emergency Tracking Tool (ETT) methodology in key areas presenting rapid and important movements of populations, in order to ensure the tracking of population on the move and to identify areas of displacement and settlements, and support the identification of critical needs. Mapping displacement trends on a weekly basis complements the information obtained through other activities of the DTM data collection in the country.

The objective of the Emergency Tracking Tool (ETT) is to collect information on large and sudden population movements. Findings from the Emergency Tracking tool aim to provide support to the Government and the humanitarian community by disseminating data on IDPs for effective humanitarian response planning amongst affected populations.

Emergency tracking teams and enumerators are deployed to Ancuabe, Namuno, Balama, Chiure, Ibo, Mueda, Nangade, Montepuez, Meluco, Mecufi, and Cidade de Pemba districts to collect data on displacement. movements on a daily basis. Due to recent attacks, the DTM team has temporarily stopped assessments in Macomia, Muidumbe, Palma and Mocimboa da Praia districts.

VULNERABILITIES BY LOCALITY (ARRIVALS)

| District/Locality | Total number of individuals | Unaccompanied / separated children | Pregnant women | Elderly | People with disability | People with chronic disease |
|-------------------|-----------------------------|------------------------------------|----------------|---------|------------------------|-----------------------------|
| Ancuabe | 5 | - | - | - | - | - |
| Namcapa | 5 | - | - | - | - | - |
| Chiure | 1 | - | - | - | - | - |
| Namissiri | 1 | | - | - | - | - |
| lbo | 114 | - | - | 12 | - | - |
| Muanacombo | 54 | - | - | 1 | - | - |
| Palussansa | 60 | - | - | 11 | - | - |
| Metuge | 1 | - | - | - | - | - |
| 1 de Maio | 1 | - | - | - | - | - |
| Montepuez | 178 | - | 1 | 7 | - | - |
| Marcune | 58 | - | - | 1 | - | - |
| Muanona | 120 | - | 1 | 6 | - | - |
| Mueda | 1,158 | - | 18 | 63 | 13 | - |
| Mpeme | 1,149 | - | 18 | 62 | 13 | - |
| Negomano | 9 | - | - | 1 | - | - |
| Namuno | 7 | - | - | - | - | - |
| Victoria | 7 | - | - | - | - | - |
| Nangade | 1,101 | - | 13 | 31 | 2 | 4 |
| Chitunda | 425 | - | 10 | 14 | 2 | 2 |
| Holota | 225 | - | 1 | 9 | - | 2 |
| Ndenganamade | 201 | | 2 | 2 | - | - |
| Ntanga | 250 | - | - | 6 | - | - |
| Grand Total | 2,565 | - | 32 | 113 | 15 | 4 |



Website : https://displacement.iom.int/mozambique Feedback: DTMMozambique@iom.int @IOM_Mozambique When quoting, paraphrasing, or in any other way using the information mentioned in this report, the source needs to be stated appropriately as follows: "The International Organization for Migration, November, 2021, Displacement Tracking Matrix"

