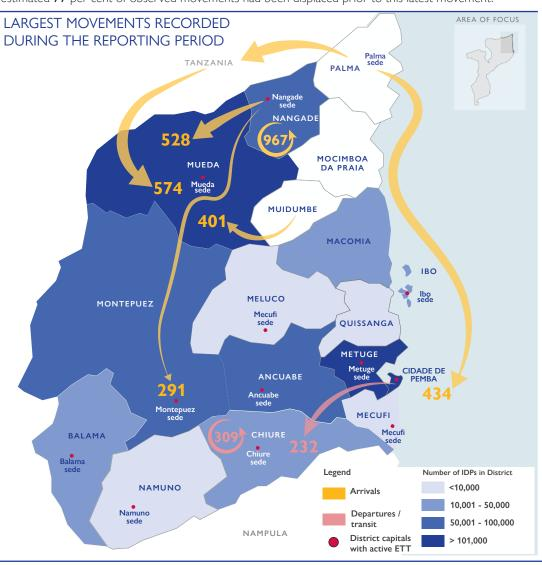


# **DISPLACEMENT TRACKING MATRIX - Mozambique EMERGENCY TRACKING TOOL (ETT)**

DTM Emergency Tracking Tool (ETT) is deployed to track and provide up-to-date information on sudden displacement and other population movements

ETT Report: No. 116/18 - 24 August 2021

During the reporting period (18 to 24 August 2021), a total of 114 movements were recorded - 95 arrivals (4,886 individuals), 19 departures (700 individuals), The largest arrivals were recorded in Mueda (1,804 individuals), Nangade (967 individuals), Cidade de Pemba (869 individuals), Montepuez (740 individuals), and Ibo (187 individuals). A total 1,467 individuals originated from Palma district. More than one quarter of the population (27%) were displaced for the first time following attacks in Muidumbe and Nangade. An estimated 77 per cent of observed movements had been displaced prior to this latest movement.



**KEY FIGURES** 

5,586

PEOPLE ON THE MOVE **DURING THE** REPORTING PERIOD

26%

OF THE IDP MOVEMENTS

ORIGINATED FROM **PALMA** 

49%

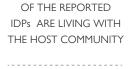
### MAIN REPORTED NEEDS







# 70%





#### **DEMOGRAPHICS**





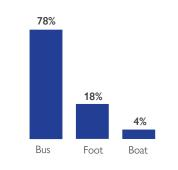
#### MAIN DISTRICTS OF ORIGIN



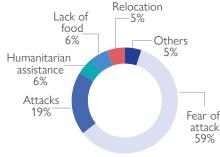




#### MEANS OF DISPLACEMENT



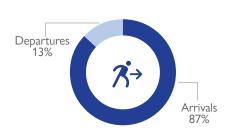
#### REASON OF DISPLACEMENT Relocation Lack of -5%





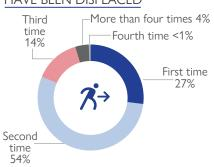


#### TYPE OF MOVEMENTS

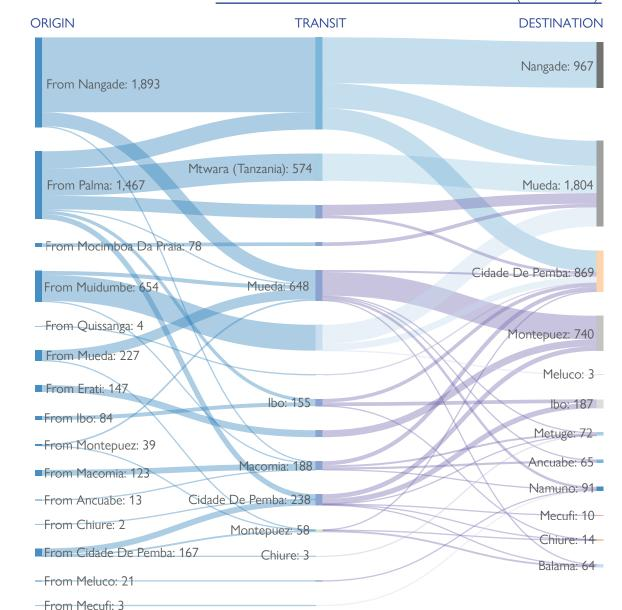


# NUMBER OF TIMES IDPS HAVE BEEN DISPLACED

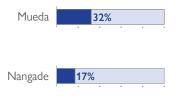
WHERE ARE IDPs LIVING



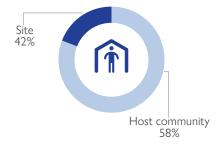
#### DISPLACEMENT FLOWS BY DISTRICTS (ARRIVALS)



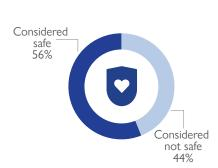
#### MAIN ARRIVAL DISTRICTS

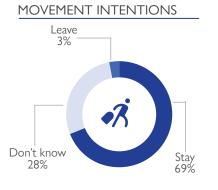






#### SAFETY OF ROADS















## ABOUT THE EMERGENCY TRACKING TOOL (ETT)

Due to the volume and fluidity of population movements in Cabo Delgado and Nampula, IOM's Displacement Tracking Matrix (DTM) rolled out its Emergency Tracking Tool (ETT) methodology in key areas presenting rapid and important movements of populations, in order to ensure the tracking of population on the move and to identify areas of displacement and settlements, and support the identification of critical needs. Mapping displacement trends on a weekly basis complements the information obtained through other activities of the DTM data collection in the country.

The objective of the Emergency Tracking Tool (ETT) is to collect information on large and sudden population movements. Findings from the Emergency Tracking tool aim to provide support to the Government and the humanitarian community by disseminating data on IDPs for effective humanitarian response planning amongst affected populations.

Emergency tracking teams and enumerators are deployed to Ancuabe, Namuno, Balama, Chiure, Ibo, Mueda, Nangade, Montepuez, Meluco, Mecufi, and Cidade de Pemba districts to collect data on displacement. movements on a daily basis. Due to recent attacks, the DTM team has temporarily stopped assessments in Macomia, Muidumbe, Palma and Mocimboa da Praia districts.

#### **VULNERABILITIES BY LOCALITY (ARRIVALS)**

District	Total Individuals	Unaccompanied/Separated Children	Pregnant Women	Ederly	Person with disability
Mueda	1,804	4	26	45	-
Cimento	57	-	4	2	-
Eduardo	171	-	2	7	-
Lilondo	71	1	5	3	-
Maputo	51	-	-	6	-
Negomano	574	1	6	16	-
Vila de Mueda	880	2	9	11	-
Nangade	967	1	7	37	2
Chitunda	410	-	3	19	2
Holota	200	-	1	11	-
Ndenganamade	229	1	3	5	-
Ntanga	128	-	-	2	-
Cidade De Pemba	869	-	9	63	25
Alto Gingone	50	-	-	-	-
Cariacó	345	-	8	19	12
Chuíba	61	-	1	6	3
Eduardo Mondlane	214	-	-	20	-
Metula	12	-	-	-	-
Natite	106	-	-	12	10
Paquitequete	81	-	-	6	-
Montepuez	740	4	7	27	-
Bairro de Upajo	146	2	-	7	-
Centro de Massaci	205	-	3	5	-
Centro de Ujama	242	2	-	9	-
Bairro de Marcune	147	-	4	6	-
Ibo	187	2	1	27	-
Cimento	13	-	-	-	-
Cumuamba	31	-	1	-	-
Igreja	11	-	-	-	-
Muanacombo	47	-	-	7	-

District	Total Individuals	Unaccompanied/Separated Children	Pregnant Women	Ederly	Person with disability
Palussansa	85	2	-	20	-
Namuno	91	-	1	-	-
Bem-Vindo	9	-	-	-	-
Expansão	12	-	-	-	-
Milipone	34	-	-	-	-
Namihuro	23	-	1	-	-
Vitória	13	-	-	-	-
Metuge	72	-	-	-	-
3 de Fevereiro	9	-	-	-	-
Bandar	6	-	-	-	-
Manono	15	-	-	-	-
Napai	42	-	-	-	-
Ancuabe	65	-	-	5	-
Namcapa	7	-	-	1	-
Natove	18	-	-	1	-
Ntele	40	-	-	3	-
Balama	64	7	2	6	2
Ingonane	13	4	-	1	-
Marimba A	33	3	2	3	-
Marimba B	13	-	-	2	2
Ntanta	5	-	-	-	-
Chiure	14	-	-	-	-
Micone	7	-	-	-	-
Ncuerete	7	-	-	-	-
Mecufi	10	-	-	-	2
Maueia	10	-	-	-	2
Meluco	3	-	-	-	-
Minapo	1	-	-	-	-
Muambula	2	-	-	-	-
Grand Total	4,886	18	53	210	31





