

# DISPLACEMENT TRACKING MATRIX - Mozambique EMERGENCY TRACKING TOOL (ETT)

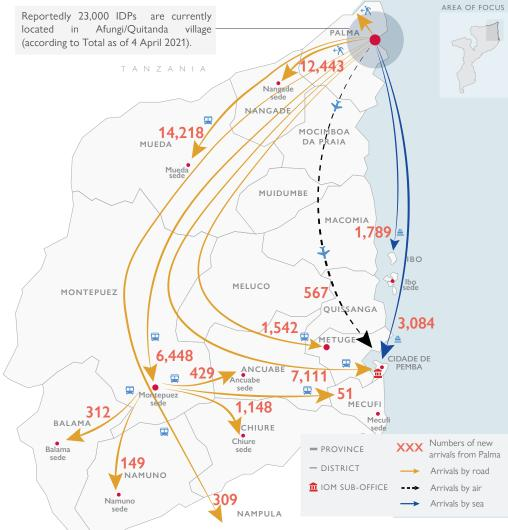
DTM Emergency Tracking Tool (ETT) is deployed to track and provide up-to-date information on sudden displacement and other population movements

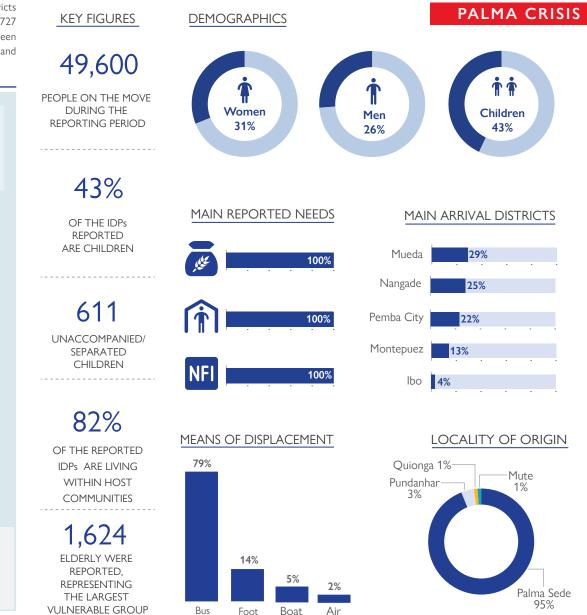
ETT Report: No. 81/ 27 March - 14 May 2021 15:00h

UN MIGRATION

Following the recent attacks in Palma Sede, DTM teams in Nangade, Mueda, Montepuez, Mecufi, Ibo and Pemba districts continue to register significant rise in IDP arrivals since 27 March. On the 14th of May 2021, an estimated number of 727 IDPs were registered in the receiving districts bringing the total number of IDPs to **49,600** people who have been displaced from Palma. IDPs continue to arrive in Nangade on foot and by bus from Nangade to Mueda, Montepuez, and Pemba.

#### For live update, click here





The depiction and use of boundaries, geographic names, and related data shown on maps and included in this report are not warranted to be error free nor do they imply judgment on the legal status of any territory, or any endorsement or acceptance of such boundaries by IOM.

Creation date: 14 May 2021 | Source: IOM ETT | Feedback: DTMMozambique@iom.int | Displacement.iom.int/Mozambique | @IOM\_Mozambique

When quoting, paraphrasing, or in any other way using the information mentioned in this report, the source needs to be stated appropriately as follows: : "The International Organization for Migration May, 2021, Displacement Tracking Matrix"



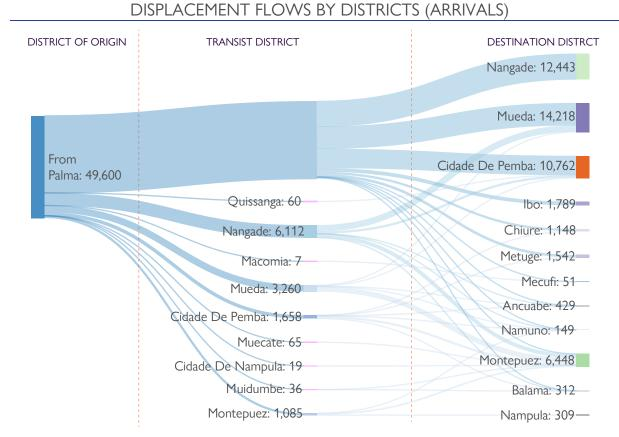


## ABOUT THE EMERGENCY TRACKING TOOL

The objective of the Emergency Tracking Tool (ETT) is to collect information on large and sudden population movements, and to provide support to the Government and th humanitarian community by disseminating data on IDPs for ensuring effective humanitarian response to the affected population. Emergency tracking teams and enumerators are deployed to Cidade de Pemba, Mueda, Meluco, Nangade, Montepuez, Ancuabe, Namuno, Balama, Chiure, Ibo, Metuge and Mecufi districts to collect data on displacement movements on a daily basis.

#### VULNERABILITY BY POSTO OF ARRIVAL

District	Posto	Unaccompanied/ Separated Children	Pregnant Women	Ederly	Person w/ disability
Ancuabe	Ancuabe	-	1	6	1
Ancuabe	Mesa	1	1	1	-
Ancuabe	Metoro	-	-	-	-
Balama	Balama	15	17	8	3
Chiure	Chiure	18	29	53	9
Cidade De Pemba	Cidade De Pemba	44	73	323	15
lbo	Ibo	52	24	108	7
Mecufi	Mecufi	-	-	-	-
Mecufi	Murrebue	-	1	-	-
Metuge	Metuge	17	13	28	17
Montepuez	Mapupulo	31	24	122	10
Montepuez	Montepuez	62	53	296	26
Montepuez	Namanhumbir	1	-	-	-
Mueda	Mueda	37	219	252	30
Mueda	Negomano	8	14	13	-
Nampula	Cidade De Nampula	-	-	-	-
Namuno	Namuno	-	4	-	3
Nangade	Nangade	325	247	414	94
Grand Total		611	720	1624	215



### DEMOGRAPHIC EVOLUTION PER DAY



2021-04-01 2021-04-07 2021-04-13 2021-04-19 2021-04-25 2021-05-07 2021-05-13

When quoting, paraphrasing, or in any other way using the information mentioned in this report, the source needs to be stated appropriately as follows: : The International Organization for Migration May, 2021, Displacement Tracking Matrix"

Website : https://displacement.iom.int/mozambique Feedback: DTMMozambique@iom.int @IOM Mozambigue

