

## DISPLACEMENT TRACKING MATRIX - Mozambique EMERGENCY TRACKING TOOL (ETT)

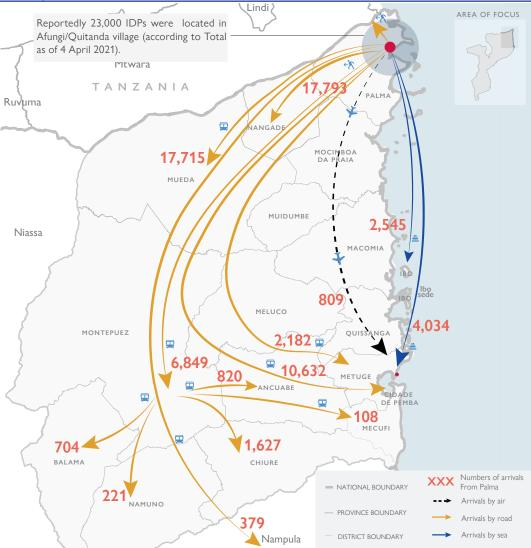
DTM Emergency Tracking Tool (ETT) is deployed to track and provide up-to-date information on sudden displacement and other population movements

ETT Report: No. 98/ 27 March - 2nd June 2021 15:00h

UN MIGRATION

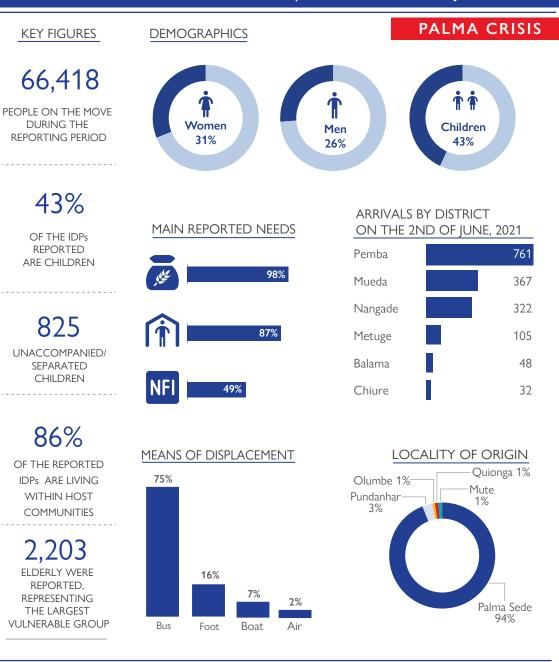
Following the recent attacks in Palma Sede, DTM teams in Nangade, Mueda, Montepuez, Ancuabe, Metuge, Balama, Namuno, Chiure, Mecufi, Ibo and Pemba districts continue to register significant rise in IDP arrivals since 27 March. On the 2nd of June 2021, an estimated number of **1,635** IDPs were registered in the districts of Balama, Pemba, Mueda, Nangade, Metuge and Chiure districts bringing the total number of IDPs to **66,418** people who have been displaced from Palma.

## For live update, click here



The depiction and use of boundaries, geographic names, and related data shown on maps and included in this report are not warranted to be error free nor do they imply judgment on the legal status of any territory, or any endorsement or acceptance of such boundaries by IOM.

Creation date: 2nd June 2021 | Source: IOM ETT | Feedback: DTMMozambique@iom.int | Displacement.iom.int/Mozambique | @IOM\_Mozambique



When quoting, paraphrasing, or in any other way using the information mentioned in this report, the source needs to be stated appropriately as follows: : "The International Organization for Migration June, 2021, Displacement Tracking Matrix"



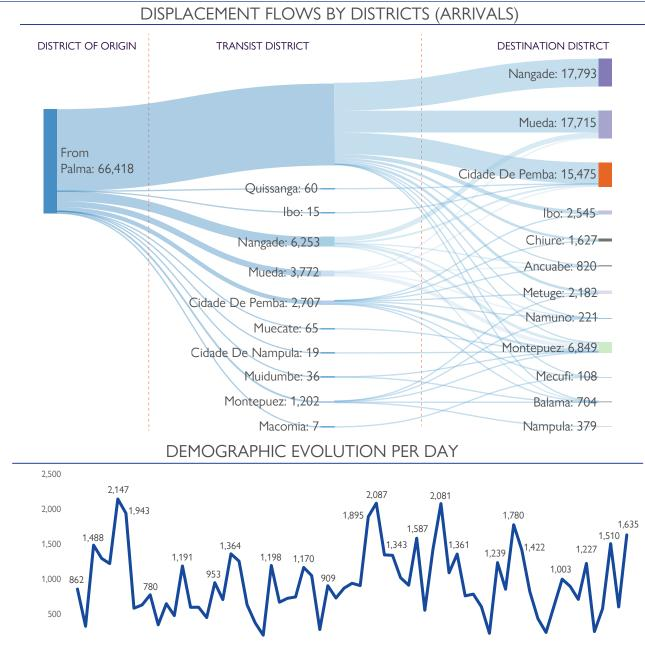


## ABOUT THE EMERGENCY TRACKING TOOL

The objective of the Emergency Tracking Tool (ETT) is to collect information on large and sudden population movements, and to provide support to the Government and the humanitarian community by disseminating data on IDPs for ensuring effective humanitarian response to the affected population. Emergency tracking teams and enumerators are deployed to Cidade de Pemba, Mueda, Nangade, Montepuez, Ancuabe, Namuno, Balama, Chiure, Ibo, Metuge and Mecufi districts to collect data on displacement movements on a daily basis.

## VULNERABILITY BY POSTO OF ARRIVAL

District	Posto	Unaccompanied/ Separated Children	Pregnant Women	Ederly	Person w/ disability
Ancuabe	Ancuabe	-	1	7	2
Ancuabe	Mesa	1	2	3	-
Ancuabe	Metoro	-	3	11	-
Balama	Balama	44	34	29	6
Chiure	Chiure	20	33	70	9
Cidade De Pemba	Cidade De Pemba	45	111	445	20
lbo	Ibo	72	48	196	18
Mecufi	Murrebue	-	1	-	-
Metuge	Metuge	25	22	58	24
Montepuez	Mapupulo	42	28	141	10
Montepuez	Montepuez	62	53	296	26
Montepuez	Namanhumbir	1	-	-	-
Mueda	Mueda	40	262	331	35
Mueda	Negomano	8	19	36	1
Namuno	Namuno	-	6	-	3
Nangade	Nangade	465	309	580	123
Grand Total		825	932	2,203	277



2021-03-25

2021-04-07

2021-04-19

When quoting, paraphrasing, or in any other way using the information mentioned in this report, the source needs to be stated appropriately as follows: : The International Organization for Migration, June, 2021, Displacement Tracking Matrix"

2021-05-13

2021-05-25

2021-05-01

Website : https://displacement.iom.int/mozambique Feedback: DTMMozambique@iom.int @IOM\_Mozambique

