

DISPLACEMENT TRACKING MATRIX - Mozambique EMERGENCY TRACKING TOOL (ETT)

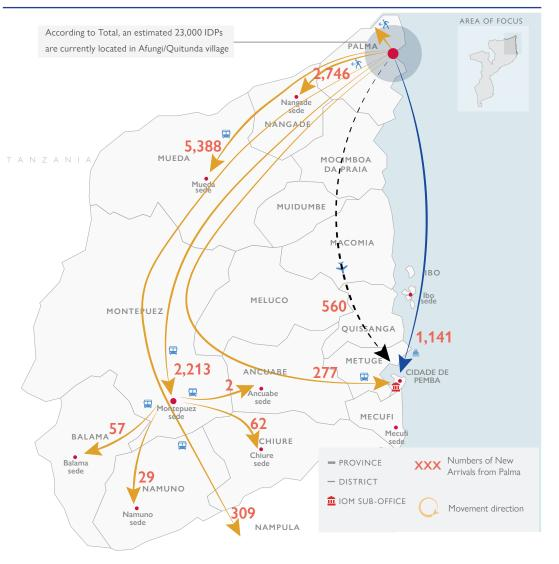


DTM Emergency Tracking Tool (ETT) is deployed to track and provide up-to-date information on sudden displacement and other population movements

ETT Report: No. 47/ 27 March - 07 April 2021 17:00h

Following the recent attacks in Palma Sede, DTM teams in Nangade, Mueda, Montpuez, and Pemba districts have registered a significant rise in IDP arrivals since 27 March. As of 07 April 2021 17:00h, an estimated number of 12,784 IDPs had been registered arriving by foot, bus, boat and air from Palma to the four districts. People who have been displaced continue to arrive in Nangade on foot and by bus from Nangade to Mueda, Montepuez, and Pemba.

For live update, click here



KEY FIGURES

12,784

PEOPLE ON THE MOVE DURING THE REPORTING PERIOD



OF THE IDPs REPORTED ARE CHILDREN

138

UNACCOMPANIED/ SEPARATED CHILDREN

68%

OF THE REPORTED IDPs ARE LIVING WITHIN HOST COMMUNITIES

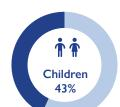
370

ELDERLY WERE REPORTED, REPRESENTING THE LARGEST VULNERABLE GROUP

DEMOGRAPHICS







PALMA CRISIS

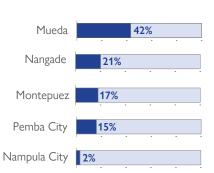
MAIN REPORTED NEEDS



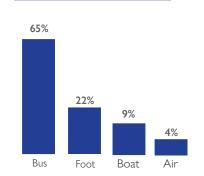




MAIN ARRIVAL DISTRICTS



MEANS OF DISPLACEMENT



REASON OF DISPLACEMENT







ABOUT THE EMERGENCY TRACKING TOOL

The objective of the Emergency Tracking Tool (ETT) is to collect information on large and sudden population movements, and to provide support to the Government and th humanitarian community by disseminating data on IDPs for ensuring effective humanitarian response to the affected population. Emergency tracking teams and enumerators are deployed to Cidade de Pemba, Mueda, Meluco, Nangade, Montepuez, Ancuabe, Namuno, Balama, Chiure, Ibo and Mecufi districts to collect data on displacement movements on a daily basis.

VULNERABILITY BY LOCALITY OF ARRIVAL

Locality	Total Individuals	Unaccompanied/ Separated Children	Pregnant Women	Elderly	Person w/ Disability
Mueda	5,388	15	65	87	7
Bairro Lilondo	209	-	2	3	-
Bairro Maputo	51	-	1	3	-
Bairro Rovuma-2	196	-	1	1	-
Mpembe	965	-	2	11	-
Vila de Mueda	3,967	15	59	69	7
Nangade	2,746	90	55	92	19
Sede	2,746	90	55	92	19
Montepuez	2,213	20	21	151	4
Centro de Nacaca	242	5	1	14	-
Centro de Nanyopo B	72	1	-	-	-
Centro de Ntele	616	1	8	32	1
Centro de Piloto	183	-	-	16	-
Cidade de Montepuez	1,057	13	11	87	3
Mapupulo	33	-	1	2	-
M'Pupene	10	-	-	-	-
Cidade De Pemba	1,978	12	24	38	3
Alto Gingone	560	2	14	12	-
Eduardo Mondlane	55	-	2	1	-
Ingonane	206	-	-	12	-
Josina Machel	22	-	-	-	-
Mahate	25	-	-	-	-
Maringanha	29	1	-	2	-
Muxara	12	-	1	-	-
Natite	74	-	1	4	-
Paquitequete	995	9	6	7	3
Cidade De Nampula	309	-	-	-	-
Cidade de Nampula	309	-	-	-	-
Chiure	62	-	1	2	-
Nahavara	11	-	-	-	-
Vila de Chiúre	51	-	1	2	-
Balama	57	1	2	-	-
Ingonane	14	1	0	-	-
Marimba A	8	-	1	-	-
Marimba B	14	-	-	-	-
Ntanta	21	-	1	-	-
Namuno	29	-	-	-	3
Milipone	29	-	-	-	3
Ancuabe	2	-	-	-	-
Sede	2	-	-	-	-
Grand Total	12,784	138	168	370	36

DISPLACEMENT FLOWS BY DISTRICTS (ARRIVALS)

ORIGIN DESTINATION Mueda: 5,388 Nangade: 2,746 From Palma: 12,805 Cidade De Pemba: 1,978 Nangade: 3,094 Chiure: 62 Namuno: 29 Cidade De Pemba: 21 Ancuabe: 2 Montepuez: 1,084 Balama: 57 Mueda: 33 Montepuez: 2,213













