

Tropical Storm Freddy Resettlement sites

Sofala, Caia, Nhacuecha (June 2023)





WASH

👔 Shelter

Households sleeping in emergency shelter?

How many households owned their land or house in their places of origin before the cyclone? **100%**

Type of latrines on site	Individual
Is there a functional/non-functional latrines	[?] Non-functiona
Is there hand washing station with water and soap close to latrines/bathing spaces?	None
Have hygiene promotion campaigns been conducted at this site?	No
ls there a functional/non-functional bathing space?	No
Main water source	Handpumb
Main problems with water	None
Average amount of water obtained per day per person?	5-10 ltrs
Time taken in a queue to obtain water	31-60 min.
How well does the drainage system function?	More or less functioning
Families living in areas where open defecation is visually visible	All
Families that live in areas where dumped garbage is visible	All
Families with access to bathing facilities	None
Families with enough soap to fulfil their needs?	Around 50%
Families with enough water for bathing?	Around 50%
Families with enough water for drinking?	Around 50%

🕏 Health

= Education

Primary school aged children

Secondary school aged children

Walking distance to the nearest educational facility

Percentage of IDP children

has access to school Is the primary school functional

has access to school?

attending school

Yes

Yes

Yes

100%

>60 mins

	Access to health care services	No
al	Time taken to reach the nearest health facility	>60 min.
	Type of Health facility	N/A
	Main reasons preventing IDPs from accessing health care services	No facilities
	Are most women seeing a health proffessional during pregnancy?	No
	Availability of medicine at the site	Do not know
	Has Cholera been reported at this site since the cyclone?	No
	Community members know where to go to seek treatment and care for chronic illnesses or serious medical conditions?	Yes
	Availability of APE to provide basic care	Yes, on site but not active

	NFI NFI need	S	
	Blankets	•	Very significant
	Sleeping mats	•	Very significant
	Kitchen sets	•	Significant
	Plastic sheet	•	Significant
ies	Mosquito nets	•	Very significant
	Solar lamp	•	Very significant
	Tarp	•	Very significant
now	Buckets	•	Slightly significant
	Cooking fuel	•	Significant
	Clothes		Very significant
	Lighting	•	Significant

Challenges with accessing NFIs Lack of Finance

No

No

No

No

None

Food	•
Water	•

miority Needs

Water	•	Very significant
Shelter	•	Very significant
Household Items	•	Very significant
Healthcare	•	Significant
Education	•	Slightly significan
Latrines	•	Very significant
Energy	•	Slightly significan
Land/ground	•	Slightly significant

Very significant

🌺 Food Security	
Have people received food from a distribution at this site (last month)? How many households have received	No
the most recent food distribution?	None
Does the majority of IDPs have access to farming lands? Time taken to reach the farming lands?	No 1-2 hrs
Have households received agriculture inputs?	No
How many households have received the most recent agriculture inputs distribution?	None
How many households have livestock?	None
Primary cooking fuel	Wood

DISCLAIMER: The depiction and use of boundaries, geographic names, and related data shown on maps and included in this report are not warranted to be error free nor do they imply judgment on the legal status of any territory, endorsement or acceptance of such boundaries by IOM.

100%

Creation date: June 2023 | Source: IOM-DTM, INGD | Feedback: DTMMozambique@iom.int | Displacement.iom.intr/Mozambique | @IOM_Mozambique



nada ⁽⁾ Irish Aid ^{Rialtas na hÉireann} ^{Government of Ireland}

Protection

Community Committee?

for GBV survivors?

documentation?

Is there a protection desk on-site

Is there a mechanism for referral

Primary source of energy used for lighting in and around latrines/toilets?

Is there a structure to report incidents? Yes

Does the majority have legal

Is there a functioning Child Protection



Tropical Storm Freddy Resettlement sites

Sofala, Dondo, Bloco 09 (June 2023)





23)		
KEY FIG	JRES	Demographics
Households/Families	Internally Displaced Persons	604 yrs 18:59 yrs 6-17 yrs 1.5 yrs < 1 yr 51% 149%
Site Information		🛠 Return Intentions
e Status:	Open	Does the majority want to go back to the place of origin? No
te Open:	30 March 2023	Intended period of stay > 3 months
here a Site Management Agency:	Yes	
me of site agent:	IOM UNICEF	
here Site Management committe:	Yes	••• V7 1 1 100
e management focal point:	INGD	Vulnerabilities (Reported Estimates)
he site physically accessible:	Yes	** Vulnerability disaggregation gathered for this assessment represent estimates and perceptions provided by key
ssibility of inaccessibility in the ent of a disaster:	No	informants and may not always be accurate/may be subject to under-representation. Pregnant women > 18 years of age 3
he site safe and secure:	Yes	G Persons with physical disabilities < 18 years 1
e the majority of IDPs currently ng on site:	Yes	Persons with physical disabilities > 18 years 4
-5 on site:		Persons with chronic illnesses or serious 1 medical conditions
		T T Orphaned minors 8

Indian ocean WASH

VVASH	
Type of latrines on site	Communal
Is there a functional/non-functional latrines	Functional
Is there hand washing station with water and soap close to latrines/bathing spaces?	None
Have hygiene promotion campaigns been conducted at this site?	Yes
Is there a functional/non-functional bathing space?	Yes
Main water source	Handpumb
Main problems with water	Long distance
Average amount of water obtained per day per person?	10-15 ltrs
Time taken in a queue to obtain water	31-60 min.
How well does the drainage system function?	More or less functioning
Families living in areas where open defecation is visually visible	None
Families that live in areas where dumped garbage is visible	None
Families with access to bathing facilities	None
Families with enough soap to fulfil their needs?	Around 25%
Families with enough water for bathing?	Around 50%
Families with enough water for drinking?	Around 75%
Chalter	
î Shelter	

3	Н	lea	lth	1	

= Education

Primary school aged children

Is the primary school functional

Secondary school aged children

Walking distance to the nearest educational facility

has access to school

has access to school? Percentage of IDP children

attending school

Yes

Yes

Yes

100%

31- 60 mins

ricaltri	
Access to health care services	Yes
Time taken to reach the nearest health facility	31-60 mins
Type of Health facility	On-site
Main reasons preventing IDPs from accessing health care services	N/A
Are most women seeing a health proffessional during pregnancy?	Yes
Availability of medicine at the site	Yes, good quality
Has Cholera been reported at this since the cyclone?	Νο
Community members know where to go to seek treatment and care for chronic illnesses or serious medical conditions?	Yes
Availability of APE to provide basic care	No

	NFI NFI need	ds
	Blankets	 Very significant
	Sleeping mats	Significant
	Kitchen sets	Significant
	Plastic sheet	Significant
	Mosquito nets	Slightly significant
	Solar lamp	Slightly significant
	Tarp	Very significant
y	Buckets	Slightly significant
	Cooking fuel	Slightly significant
	Clothes	Significant
	Lighting	Significant
	Challenges with acc	cessing NFIs Lack of Finance

100	Prio	ritv N	leeds

🛊 Single-female headed households

Priority	Needs	
Food	•	Very significant
Water	•	Very significant
Shelter	•	Very significant
Household Items	•	Very significant
Healthcare	•	Slightly significant
Education	•	Slightly significant
Latrines	•	Slightly significant
Energy	•	Slightly significant
Land/ground	•	Very significant

10

		🌺 Food Security	
Protection		Have people received food from a	No
Is there a protection desk on-site	No	distribution at this site (last month)? How many households have received	None
Is there a functioning Child Protection Community Committee?	No	the most recent food distribution?	None
ls there a mechanism for referral	Yes	Does the majority of IDPs have access to farming lands?	Yes
for GBV survivors?		Time taken to reach the farming lands?	2-3 hrs
Does the majority have legal documentation?	Yes	Have households received agriculture inputs?	No
Primary source of energy used for lighting in and around latrines/toilets?	Mobile phone lantern	How many households have received the most recent agriculture inputs distribution?	None
inginang in and a contentation concest.		How many households have livestock?	None
Is there a structure to report incidents?	Yes	Primary cooking fuel	Wood

DISCLAIMER: The depiction and use of boundaries, geographic names, and related data shown on maps and included in this report are not warranted to be error free nor do they imply judgment on the legal status of any territory, endorsement or acceptance of such boundaries by IOM.

100%

Creation date: June 2023 | Source: IOM-DTM, INGD | Feedback: DTMMozambique@iom.int | Displacement.iom.int/Mozambique | @IOM_Mozambique

How many households owned their land or house in their places of origin before the cyclone?

Households sleeping in emergency shelter?

🖉 Irish Aid

tas na hÉireann ernment of Ireland



Tropical Storm Freddy Resettlement sites

Niassa, Lago, Mepochi (June 2023)





WASH

Shelter

Households sleeping in outdoor shelter?

Type of latrines on site	Individual
Is there a functional/non-functional latrines	[?] Functional
Is there hand washing station with water and soap close to latrines/bathing spaces?	Yes, but without soap
Have hygiene promotion campaigns been conducted at this site?	Yes
Is there a functional/non-functional bathing space?	Yes
Main water source	Handpumb
Main problems with water	None
Average amount of water obtained per day per person?	10-15 ltrs
Time taken in a queue to obtain water	No wait
How well does the drainage system function?	Very well
Families living in areas where open defecation is visually visible	None
Families that live in areas where dumped garbage is visible	None
Families with access to bathing facilities	None
Families with enough soap to fulfil their needs?	Around 25%
Families with enough water for bathing?	All
Families with enough water for drinking?	All

ŻHealth

= Education

Primary school aged children

Secondary school aged children

Walking distance to the nearest

has access to school Is the primary school functional

has access to school?

attending school

educational facility

Percentage of IDP children

Access to health care services	Yes
Time taken to reach the nearest health facility	< 15 min.
Type of Health facility	Mobile brigade
Main reasons preventing IDPs from accessing health care services	N/A
Are most women seeing a health proffessional during pregnancy?	Yes
Availability of medicine at the site	Yes, good quality
Has Cholera been reported at this since the cyclone?	No
Community members know where to go to seek treatment and care for chronic illnesses or serious medical conditions?	Yes
Availability of APE to provide basic care	Yes, nearby

by village, Active

Yes

Yes

Yes

75%

Do not know

	Sleeping mats	•	Very significant
	Kitchen sets		Insignificant
	Plastic sheet	•	Very significant
	Mosquito nets	•	Very significant
	Solar lamp	•	Very significant
	Tarp	•	Very significant
,	Buckets	•	Significant
	Cooking fuel		Insignificant
	Clothes	•	Significant
	Lighting	•	Very significant

Protection

Community Committee?

for GBV survivors?

documentation?

Is there a protection desk on-site

Is there a mechanism for referral

Primary source of energy used for

lighting in and around latrines/toilets?

Is there a structure to report incidents? Yes

Does the majority have legal

Is there a functioning Child Protection

NFI NFI needs

Blankets

Challenges with accessing NFIs Lack of Finance

No

No

Yes

Yes

None

Very significant

	· · · · ·
Water	•
Shelter	•
Household Items	•
Healthcare	
	_

Millionity Needs

Food Very significant Significant Significant Significant Insignificant Education Slightly significant Latrines Insignificant Energy Very significant Land/ground Very significant

Eood Security	
Have people received food from a distribution at this site (last month?	Yes
How many households have received the most recent food distribution?	All
Does the majority of IDPs have access to farming lands?	Yes
Time taken to reach the farming lands?	1-2 hrs
Have households received agriculture inputs?	No
How many households have received the most recent agriculture inputs distribution?	None
How many households have livestock?	None
Primary cooking fuel	Wood

DISCLAIMER: The depiction and use of boundaries, geographic names, and related data shown on maps and included in this report are not warranted to be error free nor do they imply judgment on the legal status of any territory, endorsement or acceptance of such boundaries by IOM.

100%

Creation date: June 2023 | Source: IOM-DTM, INGD | Feedback: DTMMozambique@iom.int | Displacement.iom.int/Mozambique | @IOM_Mozambique

How many households owned their land or house in their places of origin before the cyclone?



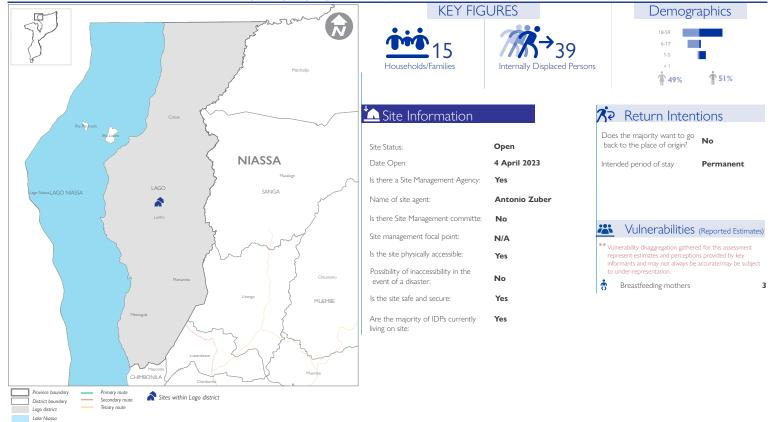
🖉 Irish Aid tas na hÉireann ernment of Ireland



Tropical Storm Freddy Resettlement sites

Niassa, Lago, Ng'ongo (June 2023)





🕇 WASH

Shelter

Households sleeping in emergency shelter?

How many households owned their land or house in their places of origin before the cyclone? **100%**

Type of latrines on site	Individual &	Communal
Is there a functional/non-fu	nctional latrines	[?] Functional
Is there hand washing stationand soap close to latrines/b		Yes, but without soap
Have hygiene promotion ca conducted at this site?	ampaigns been	Yes
Is there a functional/non-fu bathing space?	nctional	Yes
Main water source		Handpumb
Main problems with water		None
Average amount of water of per day per person?	obtained	5-10 ltrs
Time taken in a queue to c	btain water	No wait
How well does the drainag function?	e system	Very well
Families living in areas when defecation is visually visible	re open	None
Families that live in areas w garbage is visible	here dumped	None
Families with access to bat	hing facilities	None
Families with enough soap needs?	to fulfil their	Around 50%
Families with enough wate	er for bathing?	Around 25%
Families with enough wate	r for drinking?	All

ਤ Health

= Education

Primary school aged children

Secondary school aged children

Walking distance to the nearest

has access to school Is the primary school functional

has access to school?

attending school

educational facility

Percentage of IDP children

Access to health care services	Yes	
Time taken to reach the nearest health facility	16-30 mir	۱.
Type of Health facility	Mobile brigade	
Main reasons preventing IDPs from accessing health care services	N/A	
Are most women seeing a health proffessional during pregnancy?	Yes	
Availability of medicine at the site	Yes, good qua	lity
Has Cholera been reported at this site since the cyclone?	No	
Community members know where to go to seek treatment and care for chronic illnesses or serious medical conditions?	Yes	
Availability of APE to provide basic care	Yes, nearl	у

e basic care village, Active

Yes

No

Yes

75%

Do not know

	Kitchen sets	•	Significant
	Plastic sheet	•	Slightly significant
	Mosquito nets	•	Very significant
	Solar lamp	•	Very significant
	Tarp	•	Very significant
ty	Buckets	•	Slightly significant
	Cooking fuel		Insignificant
	Clothes	•	Significant
	Lighting	•	Very significant

Protection

Community Committee?

for GBV survivors?

documentation?

Is there a protection desk on-site

Is there a mechanism for referral

Primary source of energy used for

lighting in and around latrines/toilets?

Is there a structure to report incidents? Yes

Irish Aid Rialtas na hÉireann Government of Ireland

Does the majority have legal

Is there a functioning Child Protection

NFI NFI needs

Blankets

Sleeping mats

Challenges with accessing NFIs Lack of Finance

No

No

No

Yes

Mobile

phone lan

Very significant

Very significant

mi Priority	Nloods
	INCEUS



	🌺 Food Security	
	Have people received food from a	
	distribution at this site (last month)?	Yes
	How many households have received the most recent food distribution?	All
	Does the majority of IDPs have access to farming lands?	Yes
	Time taken to reach the farming lands?	1-2 hrs
	Have households received agriculture inputs?	No
rn	How many households have received the most recent agriculture inputs distribution?	None
	How many households have livestock?	None
	Primary cooking fuel	Wood

DISCLAIMER: The depiction and use of boundaries, geographic names, and related data shown on maps and included in this report are not warranted to be error free nor do they imply judgment on the legal status of any territory, endorsement or acceptance of such boundaries by IOM.

100%

Creation date: June 2023 | Source: IOM-DTM, INGD | Feedback: DTMMozambique@iom.int | Displacement.iom.int/Mozambique | @IOM_Mozambique

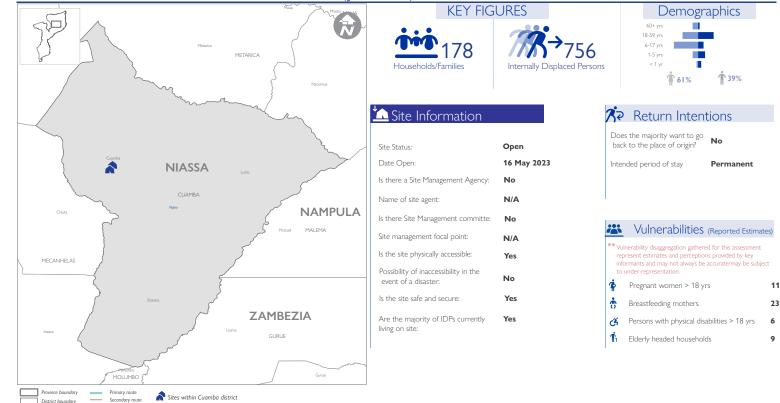




Tropical Storm Freddy Resettlement sites

Niassa, Cuamba, Nincar (June 2023)





WASH

Type of latrines on site Individual &	Communal
Is there functional/non-functional latrines?	Functional
Is there hand washing station with water and soap close to latrines/bathing spaces?	Yes, but without soap
Have hygiene promotion campaigns been conducted at this site?	Yes
Is there a functional/non-functional bathing space?	Yes
Main water source	Handpumb
Main problems with water	None
Average amount of water obtained per day per person?	10-15 ltrs
Time taken in a queue to obtain water	No wait
How well does the drainage system function?	More or less functioning
Families living in areas where open defecation is visually visible	None
Families that live in areas where dumped garbage is visible	None
Families with access to bathing facilities	Around 25%
Families with enough soap to fulfil their needs?	Around 25%
Families with enough water for bathing and cooking?	Around 75%
Families with enough water for drinking?	All

Tetiary route

ŻHealth

Education

Primary school aged children

Secondary school aged children

Walking distance to the nearest

has access to school Is the primary school functional

has access to school?

attending school

educational facility

Percentage of IDP children

Access to health care services	Yes
Time taken to reach the nearest health facility	>60 min.
Type of Health facility	N/A
Main reasons preventing IDPs from accessing health care services	No facilities
Are most women seeing a health proffessional during pregnancy?	Do not know
Availability of medicine at the site	Yes, good quality
Has Cholera been reported at this site since the cyclone?	No
Community members know where to to seek treatment and care for chronic illnesses or serious medical conditions?	^{go} Yes
Availability of APE to provide basic care	Yes, nearby village, Active

Yes

Yes

No

75%

>60 min.

		15	
	Blankets	•	Significant
	Sleeping mats	•	Significant
	Kitchen sets	•	Significant
	Plastic sheet	•	Very significant
	Mosquito nets	•	Very significant
	Solar lamp	•	Very significant
	Tarp	•	Very significant
	Buckets	•	Significant
	Cooking fuel	•	Very significant
	Clothes	•	Significant
	Lighting	•	Very significant
Т			

NFI NFI needs

Protection

Community Committee?

for GBV survivors?

documentation?

Is there a protection desk on-site

Is there a mechanism for referral

Primary source of energy used for

lighting in and around latrines/toilets?

Is there a structure to report incidents? Yes

Does the majority have legal

Is there a functioning Child Protection

Challenges with accessing NFIs Lack of Finance

Food	•
Water	•

miority Needs

Water	
VValer	Very significant
Shelter	Very significant
Household Items	Very significant
Healthcare	Very significant
Education	Very significant
Latrines	Significant
Land/ground	Very significant
Energy	Very significant

Very significant

	Eood Security	
	Have people received food from a distribution at this site (last month)?	No
No	How many households have received the most recent food distribution?	None
Yes	Does the majority of IDPs have access to farming lands?	Yes
	Time taken to reach the farming lands?	1-2 hrs
Yes	Have households received agriculture inputs?	No
Mobile phone lantern	How many households have received the most recent agriculture inputs distribution?	None
	How many households have livestock?	None
Yes	Primary cooking fuel	Wood

👔 Shelter

Households sleeping in emergency shelter? 100% How many households owned their land or house in their places of origin before the cyclone?

DISCLAIMER: The depiction and use of boundaries, geographic names, and related data shown on maps and included in this report are not warranted to be error free nor do they imply judgment on the legal status of any territory, endorsement or acceptance of such boundaries by IOM.

Creation date: June 2023 | Source: IOM-DTM, INGD | Feedback: DTMMozambique@iom.int | Displacement.iom.int/Mozambique | @IOM_Mozambique



🖉 Irish Aid tas na hÉireann ernment of Ireland



Tropical Storm Freddy Resettlement sites

Niassa, Cuamba, Njato (June 2023)





WASH

• • • • · · · · · · · · · · · · · · · ·	
Type of latrines on site Indi	vidual & Communal
Is there functional/non-functional	latrines? Functional
Is there hand washing station wit and soap close to latrines/bathing	
Have hygiene promotion campaig conducted at this site?	gns been Yes
Is there a functional/non-function bathing space?	nal Yes
Main water source	Tanks
Main problems with water	None
Average amount of water obtain per day per person?	ed 10-15 ltrs
Time taken in a queue to obtain	water No wait
How well does the drainage syst function?	em More or less functioning
Families living in areas where ope defecation is visually visible	n None
Families that live in areas where garbage is visible	dumped None
Families with access to bathing fa	acilities None
Families with enough soap to ful needs?	fil their Around 25%
Families with enough water for and cooking?	bathing Around 75%
Families with enough water for a	drinking? All

letiary route

👔 Shelter

Households sleeping in emergency shelter?	100%
How many households owned their land or house in their places of origin before the cyclone?	100%

ŻHealth

Access to health care services	Yes
Time taken to reach the nearest health facility	>60 min.
Type of Health facility	Mobile brigade
Main reasons preventing IDPs from accessing health care services	No answer
Are most women seeing a health proffessional during pregnancy?	Yes
Availability of medicine at the site	Yes, good quality
Has Cholera been reported at this site since the cyclone?	No
Community members know where to go to seek treatment and care for chronic illnesses or serious medical conditions?	Yes
Availability of APE to provide basic care	Yes, nearby village, active

Education

Primary school aged children has access to school	Yes
Is the primary school functional	Yes
Secondary school aged children has access to school?	Yes
Percentage of IDP children attending school	80%
Walking distance to the nearest educational facility	>60 min.

NFI NFI need	ds	
Blankets	•	Significant
Sleeping mats	•	Significant
Kitchen sets	•	Slightly significant
Plastic sheet	•	Very significant
Mosquito nets	•	Very significant
Solar lamp	•	Very significant
Tarp	•	Significant
Buckets	•	Slightly significant
Cooking fuel	•	Significant
Clothes	•	Significant
Lighting	•	Very significant

Challenges with accessing NFIs Lack of Finance

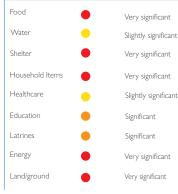
Prote	ection	

Is there a protection desk on-site	No
Is there a functioning Child Protection Community Committee?	No
ls there a mechanism for referral for GBV survivors?	Νο
Does the majority have legal documentation?	Yes
Primary source of energy used for lighting in and around latrines/toilets?	Mobile phone lanter

Is there a structure to report incidents? Yes

as na hÉireann ernment of Irejand

mi Priority Needs



2

4

5

	🌺 Food Security	
	Have people received food from a distribution at this site (last month)?	Yes
	How many households have received the most recent food distribution?	All
	Does the majority of IDPs have access to farming lands?	Yes
	Time taken to reach the farming lands?	1-2 hrs
	Have households received agriculture inputs?	No
rn	How many households have received the most recent agriculture inputs distribution?	None
	How many households have livestock?	None
	Primary cooking fuel	Wood

e following citation is required when using any data and information included in this report and information prode "International Organization for Migration (IOM), [June , 2023], DTM [DTM Site Profile]. IOM, [Mozambique]." For more information on terms and conditions of DTM reports and information products, please refer to:

DISCLAIMER: The depiction and use of boundaries, geographic names, and related data shown on maps and included in this report are not warranted to be error free nor do they imply judgment on the legal status of any territory, endorsement or acceptance of such boundaries by IOM. Creation date: June 2023 | Source: IOM-DTM, INGD | Feedback: DTMMozambique@iom.int | Displacement.iom.int/Mozambique | @IOM_Mozambique



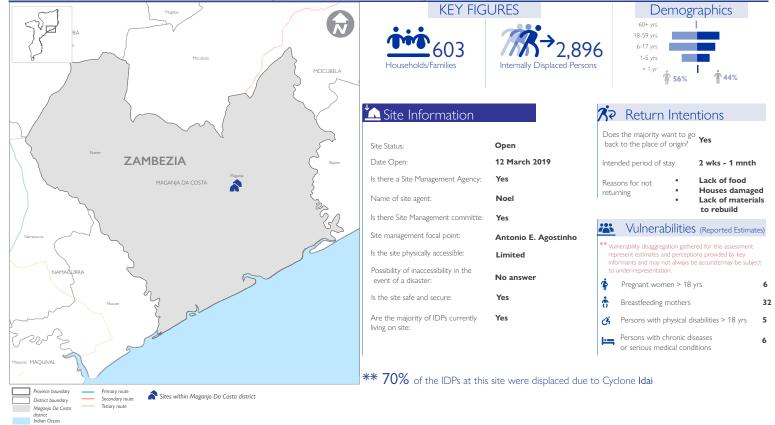




Tropical Storm Freddy Resettlement sites

Zambezia, Maganja Da Costa, Pareirao (June 2023)





WASH

•	
Type of latrines on site	Communal
Is there functional/non-functional latrines?	Functional
Is there hand washing station with water and soap close to latrines/bathing spaces?	Νο
Have hygiene promotion campaigns been conducted at this site?	Yes
Is there a functional/non-functional bathing space?	Yes
Main water source	Handpumbs, small water systems
Main problems with water	None
Average amount of water obtained per day per person?	>15 ltrs
Time taken in a queue to obtain water	<15 min.
How well does the drainage system function?	More or less functioning
Families living in areas where open defecation is visually visible	Don't know
Families that live in areas where dumped garbage is visible	None
Families with access to bathing facilities	None
Families with enough soap to fulfil their needs?	None
Families with enough water for bathing and cooking?	Around 75%
Families with enough water for drinking?	All
1 Shelter	

SHealth

Education

Primary school aged children

Secondary school aged children

Walking distance to the nearest

has access to school Is the primary school functional

has access to school?

attending school

educational facility

Percentage of IDP children

Access to health care services	Yes
Time taken to reach the nearest health facility	<15 min.
Type of Health facility	On-site
Main reasons preventing IDPs from accessing health care services	No answer
Are most women seeing a health proffessional during pregnancy?	Yes
Availability of medicine at the site	Yes, good quality
Has Cholera been reported at this site since the cyclone?	No
Community members know where to go to seek treatment and care for chronic illnesses or serious medical conditions?	Yes
Availability of APE to provide basic care	Yes, nearby

arby village, active

Yes

Yes

Yes

50%

16-30 min.

NFI NFI nee	ds	
Blankets	•	Slightly significant
Sleeping mats	•	Significant
Kitchen sets	•	Significant
Plastic sheet		Insignificant
Mosquito nets	•	Slightly significant
Solar lamp	•	Very significant
Tarp	•	Very significant
Buckets	•	Significant
Cooking fuel	•	Slightly significant
Clothes	•	Significant
Lighting	•	Very significant

Challenges with accessing NFIs Lack of Finance

No

No

Yes

No

Portabl

solar la

mi Priority	/ Needs
Food	•



	Eood Security	
	Have people received food from a distribution at this site?	Yes
	How many households have received the most recent food distribution?	All
	Does the majority of IDPs have access to farming lands?	No
	Time taken to reach the farming lands?	N/A
	Have households received agriculture inputs?	No
le ntern	How many households have received the most recent agriculture inputs distribution?	None
	How many households have livestock?	None
	Primary cooking fuel	Wood

DISCLAIMER: The depiction and use of boundaries, geographic names, and related data shown on maps and included in this report are not warranted to be error free nor do they imply judgment on the legal status of any territory, endorsement or acceptance of such boundaries by IOM. Creation date: June 2023 | Source: IOM-DTM, INGD | Feedback: DTMMozambique@iom.int | Displacement.iom.int/Mozambique | @IOM_Mozambique

100%

100%

Households sleeping in emergency shelter?

in their places of origin before the cyclone?

How many households owned their land or house



Protection

Community Committee?

for GBV survivors?

documentation?

Is there a protection desk on-site

Is there a mechanism for referral

Primary source of energy used for

lighting in and around latrines/toilets?

Is there a structure to report incidents? Yes

Does the majority have legal

Is there a functioning Child Protection



NICOADALA

Primary route

ZAMBEZIA

MOZAMBIQUE

NAMACURRA

Tropical Storm Freddy Resettlement sites

Zambezia, Cidade De Quelimane, Namitangurine (June 2023)



Site Information

Is there a Site Management Agency:

Is there Site Management committee

Site management focal point:

Is the site physically accessible:

Possibility of inaccessibility in the

Are the majority of IDPs currently

Site Status:

Date Open:

Name of site agent:

event of a disaster: Is the site safe and secure:

living on site:

Yes

Yes

Yes

5%

31-60 min.



Open

Yes

SDPI

Yes

Lucia

Yes

No

Yes

Yes

20 January 2015

De	emogra	aphics	Ī
60+ yrs			
18-59 yrs			
6-17 yrs			
1-5 yrs			
< 1 yr	Å	1 have	
	64%	1 30%	

Mozambique

- CCCM CLUSTER

		najority w e place of		Yes	
Inte	nded p	eriod of s	tay	1-3 mnths	
	isons fo urning	r not	• •	Lack of food Houses damage Lack of materia to rebuild	
*	Vi	ulneral	bilities	(Reported Estimate	es)
re	ulnerabilit present (formants	y disaggreg estimates ar	ation gathe Id perceptio ot always b	(Reported Estimate red for this assessment ons provided by key e accurate/may be subject	
re	ulnerabilit present (formants) under-n	y disaggrega estimates ar and may no	ation gathe Id perceptio ot always b on.	red for this assessment ons provided by key e accurate/may be subjec	t
re in to	ulnerabilit present (formants) under-n Pregi	ey disaggrega estimates ar and may no epresentatio	ation gather id perception of always b on. nen > 18 y	red for this assessment ons provided by key e accurate/may be subjec y rs	t 2
re ini to	ulnerabilit present (formants) under-n Pregi Single	ey disaggrega estimates ar and may no epresentation nant worm e female h	ation gather ad perception of always bo on. een > 18 y readed ho	red for this assessment ons provided by key e accurate/may be subjec y rs	

nce boundarv District boundary Quelimane dis

MOPELA

Res within Quelimane district

WASH

Type of latrings on site	Individual &	Commun	al
Type of latrines on site			
Is there functional/non-func	tional latrines?	Function	al
Is there hand washing station and soap close to latrines/b		No	
Have hygiene promotion ca conducted at this site?	ampaigns been	Yes	
ls there a functional/non-fu bathing space?	nctional	Yes	
Main water source		Handpun Tanks	nbs,
Main problems with water		None	
Average amount of water of per day per person?	obtained	>15 ltrs	
Time taken in a queue to c	btain water	<15 min.	
How well does the drainag function?	e system	Well	
Families living in areas when defecation is visually visible	re open	Around	25%
Families that live in areas w garbage is visible	here dumped	Don't kn	ow
Families with access to bat	hing facilities	None	
Families with enough soap needs?	to fulfil their	None	
Families with enough wate and cooking?	er for bathing	Around	75%
Families with enough wate	r for drinking?	AII	
î Shelter			

ŻHealth

= Education

Primary school aged children

Secondary school aged children

Walking distance to the nearest educational facility

has access to school Is the primary school functional

has access to school? Percentage of IDP children

attending school

riculti	
Access to health care services	Yes
Time taken to reach the nearest health facility	31-60 min.
Type of Health facility	Mobile brigade
Main reasons preventing IDPs from accessing health care services	No answer
Are most women seeing a health proffessional during pregnancy?	Yes
Availability of medicine at the site	Yes but unaffordab
Has Cholera been reported at this site since the cyclone?	No
Community members know where to go to seek treatment and care for chronic illnesses or serious medical conditions?	Yes
Availability of APE to provide basic care	Yes, onsite & active

NFI NFI needs Blankets Significant Sleeping mats Significant Kitchen sets Very significant Plastic sheet Significant Mosquito nets Solar lamp Tarp -rdable Buckets Cooking fuel Clothes

Significant Very significant Significant Significant Significant Significant Very significant Lighting

Challenges with accessing NFIs Lack of Finance

Protection

Is there a protection desk on-site	No
Is there a functioning Child Protection Community Committee?	Unknown
ls there a mechanism for referral for GBV survivors?	Yes
Does the majority have legal documentation?	Yes
Primary source of energy used for lighting in and around latrines/toilets?	Mobile solar lante

Is there a structure to report incidents? Yes

🖉 Irish Aid as na hÉireann ernment of Irejand

mi Priority Needs Food Slightly significant Water Significant Shelter Very significant Household Items Slightly significant Healthcare Slightly significant Education Significant Latrines Significant Energy Very significant

	🌺 Food Security	
	Have people received food from a distribution at this site (last month)?	Yes
wn	How many households have received the most recent food distribution?	25%
	Does the majority of IDPs have access to farming lands?	Yes
	Time taken to reach the farming lands?	2-3 hrs
	Have households received agriculture inputs?	Yes
antern	How many households have received the most recent agriculture inputs distribution?	Unknown
	How many households have livestock?	Unknown
	Primary cooking fuel	Wood

e following citation is required when using any data and information included in this report and information produ "International Organization for Migration (IOM), [June , 2023]. DTM [DTM Site Profile]. IOM, [Mozambique]." For more information on terms and conditions of DTM reports and information products, please refer to:

DISCLAIMER: The depiction and use of boundaries, geographic names, and related data shown on maps and included in this report are not warranted to be error free nor do they imply judgment on the legal status of any territory, endorsement or acceptance of such boundaries by IOM. Creation date: June 2023 | Source: IOM-DTM, INGD | Feedback: DTMMozambique@iom.int | Displacement.iom.int/Mozambique | @IOM_Mozambique

40%

90%

Households sleeping in emergency shelter? How many households owned their land or house

in their places of origin before the cyclone?

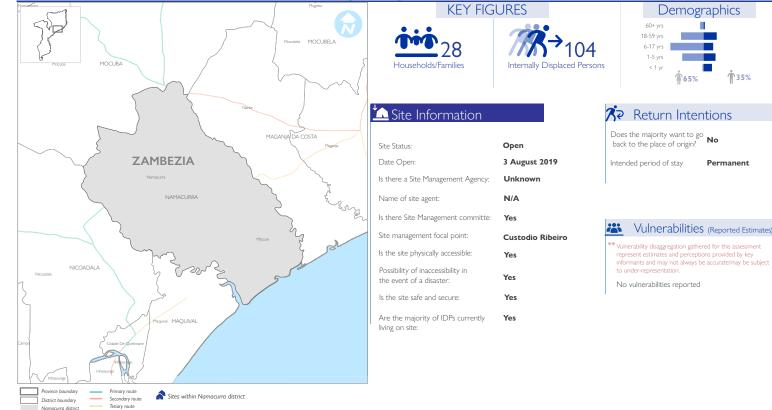




Tropical Storm Freddy Resettlement sites

Zambezia, Namacurra, Gogodane (June 2023)





WASH

Indian Ocean

Type of latrines on site	Communal
Is there functional/non-functional latrines?	Functional
Is there hand washing station with water and soap close to latrines/bathing spaces?	No
Have hygiene promotion campaigns been conducted at this site?	Yes
Is there a functional/non-functional bathing space?	No
Main water source	Handpumbs, Open well
Main problems with water	None
Average amount of water obtained per day per person?	>15 ltrs
Time taken in a queue to obtain water	16-30 min.
How well does the drainage system function?	Poor
Families living in areas where open defecation is visually visible	Around 25%
Families that live in areas where dumped garbage is visible	Don't know
Families with access to bathing facilities	None
Families with enough soap to fulfil their needs?	None
Families with enough water for bathing and cooking?	All
Families with enough water for drinking?	All
î Shelter	

Ż	Health	
>	nealth	

Education

Primary school aged children

Secondary school aged children

Walking distance to the nearest educational facility

has access to school Is the primary school functional

has access to school?

attending school

Percentage of IDP children

Access to health care services	Yes
Time taken to reach the nearest health facility	31-60 min.
Type of Health facility	Mobile brigade
Main reasons preventing IDPs from accessing health care services	No answer
Are most women seeing a health proffessional during pregnancy?	Yes
Availability of medicine at the site	Yes but unaffordable
Has Cholera been reported at this site since the cyclone?	Yes
Community members know where to go to seek treatment and care for chronic illnesses or serious medical conditions?	Yes
Availability of APE to provide basic care	Yes, nearby

arby village, active

Yes

No

Yes

30%

16-30 min.

	NFI NFI needs	
	Blankets	Very significant
	Sleeping mats	Significant
	Kitchen sets	Significant
	Plastic sheet	Very significant
	Mosquito nets	Slightly significant
	Solar lamp	Very significant
	Tarp	Very significant
е	Buckets	Slightly significant
	Cooking fuel	Slightly significant
	Clothes	Slightly significant
	Lighting	Very significant

Protection

Community Committee?

for GBV survivors?

documentation?

Is there a protection desk on-site

Is there a mechanism for referral

Primary source of energy used for

lighting in and around latrines/toilets?

Is there a structure to report incidents? Yes

🖉 Irish Aid tas na hÉireann ernment of Irejand

Does the majority have legal

Is there a functioning Child Protection

Challenges with accessing NFIs Lack of Finance

Yes

Yes

Yes

Yes

Portable

solar lante

Food	•
Water	

riority Needs



Significant

	🚵 Food Security	
	Have people received food from a distribution at this site (last month)?	Yes
	How many households have received the most recent food distribution?	All
	Does the majority of IDPs have access to farming lands?	Yes
	Time taken to reach the farming lands?	2-3 hrs
	Have households received agriculture inputs?	Yes
'n	How many households have received the most recent agriculture inputs distribution?	25%
	How many households have livestock?	Unknow
	Primary cooking fuel	Wood

Households sleeping in emergency shelter? 100% How many households owned their land or house 100% in their places of origin before the cyclone?

DISCLAIMER: The depiction and use of boundaries, geographic names, and related data shown on maps and included in this report are not warranted to be error free nor do they imply judgment on the legal status of any territory, endorsement or acceptance of such boundaries by IOM.

Creation date: June 2023 | Source: IOM-DTM, INGD | Feedback: DTMMozambique@iom.int | Displacement.iom.int/Mozambique | @IOM_Mozambique



Tropical Storm Freddy Resettlement sites

Zambezia, Luabo, Socovinho (June 2023)





	🔊 Return Intentions
Open	Does the majority want to go back to the place of origin? Do not know
5 March 2008	Intended period of stay

N/A

Yes

Limited

Limited

Yes

Yes

Unknown

Horacio Evaristo

→42

Displaced Persons

Vulnerabilities (Reported Estimates)

valuer admity diagge egation gathered for this assessment represent estimates and perceptions provided by key informants and may not always be accurate/may be subject to under-representation.

No vulnerabilities reported

WASH

Indian Ocean

Type of latrines on site	Individual
Is there functional/non-functional latrines?	Functional
Is there hand washing station with water and soap close to latrines/bathing spaces?	No
Have hygiene promotion campaigns been conducted at this site?	Yes
Is there a functional/non-functional bathing space?	Yes
Main water source	Handpumbs, Lagoons, Sma water system
Main problems with water	Flavor/Taste
Average amount of water obtained per day per person?	>15 ltrs
Time taken in a queue to obtain water	<15 min.
How well does the drainage system function?	More or less functioning
Families living in areas where open defecation is visually visible	Don't know
Families that live in areas where dumped garbage is visible	None
Families with access to bathing facilities	None
Families with enough soap to fulfil their needs?	None
Families with enough water for bathing and cooking?	All
Families with enough water for drinking?	All
Chaltan	

-		
	Health	

	S Health	
	Access to health care services	Yes
	Time taken to reach the nearest health facility	<15 min.
	Type of Health facility	On-site
	Main reasons preventing IDPs from accessing health care services	None
	Are most women seeing a health proffessional during pregnancy?	Yes
all n	Availability of medicine at the site	No
	Has Cholera been reported at this site since the cyclone?	No
	Community members know where to go to seek treatment and care for chronic illnesses or serious medical conditions?	Yes
;	Availability of APE to provide basic care	Yes, near village, ad

NFI NFI nee	eds	
Blankets	•	Very significant
Sleeping mats	•	Slightly significant
Kitchen sets	•	Significant
Plastic sheet	•	Significant
Mosquito nets	•	Significant
Solar lamp	•	Very significant
Tarp	•	Very significant
Buckets	•	Significant
Cooking fuel		Insignificant
Clothes	•	Significant
Lighting	•	Significant

Challenges with accessing NFIs Lack of Finance

<u>ini</u>	Priority	Needs
Food		•



	🌺 Food Security	
	Have people received food from a distribution at this site (last month)?	Yes
	How many households have received the most recent food distribution?	All
	Does the majority of IDPs have access to farming lands?	Yes
	Time taken to reach the farming lands?	1-2 hrs
	Have households received agriculture inputs?	No
d	How many households have received the most recent agriculture inputs distribution?	None
	How many households have livestock?	None
	Primary cooking fuel	Wood

Shelter

Households sleeping in permanent shelter?

How many households owned their land or house in their places of origin before the cyclone?

= Education

Primary school aged children

Secondary school aged children

Walking distance to the nearest

has access to school Is the primary school functional

has access to school? Percentage of IDP children

attending school

educational facility

DISCLAIMER: The depiction and use of boundaries, geographic names, and related data shown on maps and included in this report are not warranted to be error free nor do they imply judgment on the legal status of any territory, endorsement or acceptance of such boundaries by IOM. Creation date: June 2023 | Source: IOM-DTM, INGD | Feedback: DTMMozambique@iom.int | Displacement.iom.int/Mozambique | @IOM_Mozambique

100%

arby ige, active

Protection

Yes

Yes

Yes

50%

<15 min.

Is there a protection desk on-site	No
Is there a functioning Child Protection Community Committee?	Yes
ls there a mechanism for referral for GBV survivors?	Yes
Does the majority have legal documentation?	No
Primary source of energy used for lighting in and around latrines/toilets?	Firewood
Is there a structure to report incidents?	Yes

e following citation is required when using any data and information included in this report and information prode "International Organization for Migration (IOM), [June , 2023], DTM [DTM Site Profile]. IOM, [Mozambique]." For more information on terms and conditions of DTM reports and information products, please refer to:

🖉 Irish Aid as na hÉireann ernment of Irejand



Tropical Storm Freddy Resettlement sites

Zambezia, Luabo, Ilha Salia (June 2023)





	175
1.1	/
Households	/Families



Open 14 March 2007

No

N/A

Yes

Jose V. Motela

Limited

Limited

Yes

Yes



Does the majority want to go back to the place of origin? Yes Intended period of stay >3 months

Culnerabilities (Reported Estimates)

valifier ability disagg egalor garliered for this assessment represent estimates and perceptions provided by key informants and may not always be accurate/may be subject to under-representation.

No vulnerabilities reported

Indian Ocean **WASH**

Type of latrines on site Communal 8	& Individual
Is there functional/non-functional latrines?	Functional
Is there hand washing station with water and soap close to latrines/bathing spaces?	Νο
Have hygiene promotion campaigns been conducted at this site?	Yes
Is there a functional/non-functional bathing space?	Yes
Main water source	Handpumbs, Lagoons
Main problems with water	None
Average amount of water obtained per day per person?	>15 ltrs
Time taken in a queue to obtain water	<15 min.
How well does the drainage system function?	More or less functioning
Families living in areas where open defecation is visually visible	Around 50%
Families that live in areas where dumped garbage is visible	None
Families with access to bathing facilities	None
Families with enough soap to fulfil their needs?	None
Families with enough water for bathing and cooking?	Around 50%
Families with enough water for drinking?	Around 75%
1 Shelter	
Households sleeping outdoor?	25%

ਤHealth

= Education

Primary school aged children

Secondary school aged children

Walking distance to the nearest educational facility

has access to school Is the primary school functional

has access to school?

attending school

Percentage of IDP children

Access to health care services	Yes
Time taken to reach the nearest health facility	<15 min.
Type of Health facility	On-site
Main reasons preventing IDPs from accessing health care services	None
Are most women seeing a health proffessional during pregnancy?	Yes
	Yes, good quality
Has Cholera been reported at this site since the cyclone?	No
Community members know where to go to seek treatment and care for chronic illnesses or serious medical conditions?	Yes
Availability of Ar E to provide basic care	Yes, nearb

s. nearby village, active

Yes

Yes

No

40%

<15 min.

NFI NFI needs	
Blankets	Very significant
Sleeping mats	Slightly significant
Kitchen sets	Very significant
Plastic sheet	Slightly significant
Mosquito nets	Very significant
Solar lamp	Very significant
Tarp	Very significant
Buckets	Very significant
Cooking fuel (Insignificant
Clothes	Significant
Lighting	Very significant

Challenges with accessing NFIs Lack of Finance

miority Needs



	🌺 Food Security	
	Have people received food from a distribution at this site (last month)?	No
	How many households have received the most recent food distribution?	None
	Does the majority of IDPs have access to farming lands?	Yes
	Time taken to reach the farming lands?	1-2 hrs
	Have households received agriculture inputs?	Νο
d	How many households have received the most recent agriculture inputs distribution?	None
	How many households have livestock?	None
	Primary cooking fuel	Wood

DISCLAIMER: The depiction and use of boundaries, geographic names, and related data shown on maps and included in this report are not warranted to be error free nor do they imply judgment on the legal status of any territory, endorsement or acceptance of such boundaries by IOM.

75%

Creation date: June 2023 | Source: IOM-DTM, INGD | Feedback: DTMMozambique@iom.int | Displacement.iom.int/Mozambique | @IOM_Mozambique

Household sleeping in emergency shelter

SUPPORTED BY: USAID Foreign, Commonwealth & Canada



Protection

Community Committee?

for GBV survivors?

documentation?

Is there a protection desk on-site

Is there a mechanism for referral

Primary source of energy used for

lighting in and around latrines/toilets?

Is there a structure to report incidents? Yes

Does the majority have legal

Is there a functioning Child Protection

No

No

No

No

Firewoo



Tropical Storm Freddy Resettlement sites

Zambezia, Luabo, Gunda (June 2023)





WASH

Indian Ocean

Type of latrines on site	Individual
Is there functional/non-functional latrines?	Functional
Is there hand washing station with water and soap close to latrines/bathing spaces?	No
Have hygiene promotion campaigns been conducted at this site?	Yes
Is there a functional/non-functional bathing space?	Yes
Main water source	Handpumbs
Main problems with water	None
Average amount of water obtained per day per person?	>15 ltrs
Time taken in a queue to obtain water	<15 min.
How well does the drainage system function?	More or less functioning
Families living in areas where open defecation is visually visible	None
Families that live in areas where dumped garbage is visible	None
Families with access to bathing facilities	None
Families with enough soap to fulfil their needs?	None
Families with enough water for bathing and cooking?	All
Families with enough water for drinking?	All
1 Shelter	

2 Hoalth

S Health		
Access to health care services	Yes	
Time taken to reach the nearest health facility	>60 min.	
Type of Health facility	N/A	
Main reasons preventing IDPs from accessing health care services	No facility	y
Are most women seeing a health proffessional during pregnancy?	Yes	
Availability of medicine at the site	No	
Has Cholera been reported at this site since the cyclone?	No	
Community members know where to go to seek treatment and care for chronic illnesses or serious medical conditions?	Yes	
Availability of APE to provide basic care	No	

	le i de la compañía d
1=	Education

Primary school aged children has access to school Yes Is the primary school functional Yes Secondary school aged children has access to school? Yes Percentage of IDP children attending school 40% Walking distance to the nearest educational facility >60 min.		
Secondary school aged children Yes has access to school? Percentage of IDP children 40% attending school Walking distance to the nearest >60 min.	, 0	Yes
has access to school? Percentage of IDP children 40% attending school Walking distance to the nearest >60 min.	Is the primary school functional	Yes
attending school Walking distance to the nearest >60 min.		Yes
Vialking distance to the nearest	0	40%
	0	>60 min.

NFI NFI need	ds	
Blankets	•	Very significant
Sleeping mats	•	Significant
Kitchen sets	•	Very significant
Plastic sheet	•	Slightly significant
Mosquito nets	•	Siignificant
Solar lamp	•	Very significant
Tarp		Very significant
Buckets	•	Very significant
Cooking fuel		Insignificant
Clothes		Very significant
Lighting	•	Slightly significant
C 1		

Challenges with accessing NFIs Lack of Finance

Protection	٦
------------	---

Is there a protection desk on-site	No
Is there a functioning Child Protection Community Committee?	No
Is there a mechanism for referral for GBV survivors?	Yes
Does the majority have legal documentation?	No
Primary source of energy used for lighting in and around latrines/toilets?	Palha
Is there a structure to report incidents?	Yes

Energy

mi Priority Needs

Very significant

Very significant

Very significant

Very significant

Slightly significant

Insignificant

Insignificant

Insignificant

Food

Water

Shelter

Household Items

Healthcare

Education

Latrines

🚵 Food Security	
Have people received food from a distribution at this site (last month)? How many households have received	No
the most recent food distribution? Does the majority of IDPs have access to	None Yes
farming lands? Time taken to reach the farming lands?	2-3 hrs
Have households received agriculture inputs? How many households have received the	No
most recent agriculture inputs distribution?	None
How many households have livestock? Primary cooking fuel	None Wood

DISCLAIMER: The depiction and use of boundaries, geographic names, and related data shown on maps and included in this report are not warranted to be error free nor do they imply judgment on the legal status of any territory, endorsement or acceptance of such boundaries by IOM. Creation date: June 2023 | Source: IOM-DTM, INGD | Feedback: DTMMozambique@iom.int | Displacement.iom.int/Mozambique | @IOM_Mozambique

26%

How many households owned their land or house

Households sleeping in permanent shelter?

in their places of origin before the cyclone?