HAITI - MOBILITY TRACKING

Assessment of the displacement situation in the Center District (Round 1)

Dashboard #1
Data collection: 16 to 22 June 2023
Publication: 27 July 2023





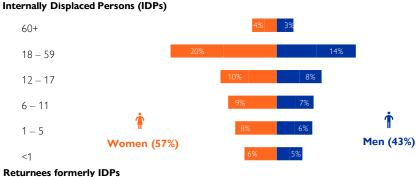
CONTEXT

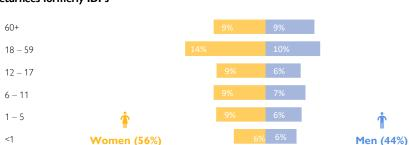
In recent years, widespread insecurity in Haiti has caused thousands of people to flee their areas of residence. Although the violence most often occurs in the Metropolitan Area of Port-au-Prince (MAPAP) located in the West district, other districts are also affected. This is the case of the Center district which is particularly affected by the displacement of populations fleeing the MAPAP to seek refuge there. In order to regularly inform authorities as well as other partners on the displacement situation in the Center, the General Directorate of Civil Protection (DGPC) and IOM's Displacement Tracking Matrix (DTM) launched in June 2023 activities of periodic assessments of the municipality sections and sites hosting displaced populations in this district. Data is collected through interviews with key informants in areas hosting displaced populations as well as through direct observation.

This dashboard presents the key results from the first assessment exercise at the Center (Round 1), which was conducted from 16 to 22 June 2023.

All the municipality sections in the Center were assessed, making a total of 35 sections. A total of 28,975 Internally Displaced Persons (IDPs) have been identified (6,257 households), more than half of whom are children (59%). Among the IDPs, 1% are accommodated in two spontaneous sites including a site located in the first section Juanaria (Municipality of Hinche) hosting 272 IDPs and another in the second section Lociane (Municipality of Thomassique) hosting 27 IDPs. The rest of the IDPs (99%) are hosted in host communities. In addition, the presence of 1,298 returnees formerly IDPs was identified in the district.

DEMOGRAPHIC DISTRIBUTION OF THE DISPLACED POPULATION BY SEX AND AGE GROUP





**		Host communities	IDP Sites
Internally displaced households	6,257	6,202	55
A→ Internally displaced persons (IDPs)	28,975	28,676 (99%)	299 (1%)
Returned Households (Former IDPs)	311	Returned individuals (former IDPs)	1,298

DISPLACED PERSONS BY HOST LOCATION

Municipality	IDPs	IDPs				Returned Persons	
	HCs	Sites	Total	%	Returned	%	
Boucan Carré	6,970	0	6,970	24%	0	0%	
Lascahobas	6,040	0	6,040	21%	0	0%	
Thomonde	4,275	0	4,275	15%	565	43%	
Mirebalais	4,113	0	4,113	14%	0	0%	
Hinche	2,596	272	2,868	10%	348	27%	
Saut d'Eau	2,100	0	2,100	7%	300	23%	
Thomassique	716	27	743	3%	0	0%	
Maissade	642	0	642	2%	0	0%	
Cerca Carvajal	485	0	485	2%	0	0%	
Cerca La Source	325	0	325	1%	85	7%	
Belladère	312	0	312	1%	0	0%	
Savanette	102	0	102	<1%	0	0%	
TOTAL	28,676	299	28,975	100%	1,298	100%	





HAITI - MOBILITY TRACKING

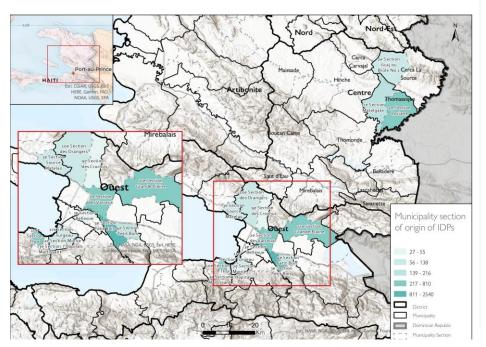
ssessment of the displacement situation the Center District (Round 1)

Dashboard #1
Data collection: 16 to 22 June 2023
Publication: 27 July 2023

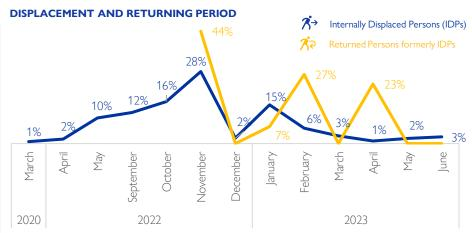








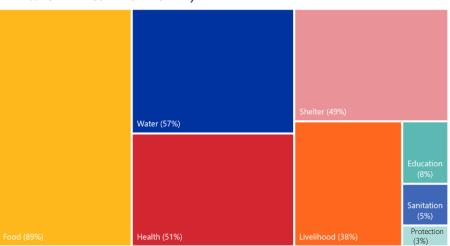
This map is for illustrative purposes only. The representations and use of boundaries and geographical names on this map may include errors and do not imply any judgment on the legal status of any territory or official endorsement or acceptance of such boundaries by IOM.



REASONS FOR DISPLACEMENT AND RETURN

🏞 Reasons for IDPs Displacements	%	パラ Returnees former IDPs	%
Attacks/Violence	94%	Improved security conditions in return areas	85%
Preventive displacement/Fear	6%	Increased insecurity in host locations	15%

PRIORITY HUMANITARIAN NEEDS FOR IDPS (% OF LOCATIONS IN WHICH EACH NEED WAS EXPRESSED AS PRIORITY)





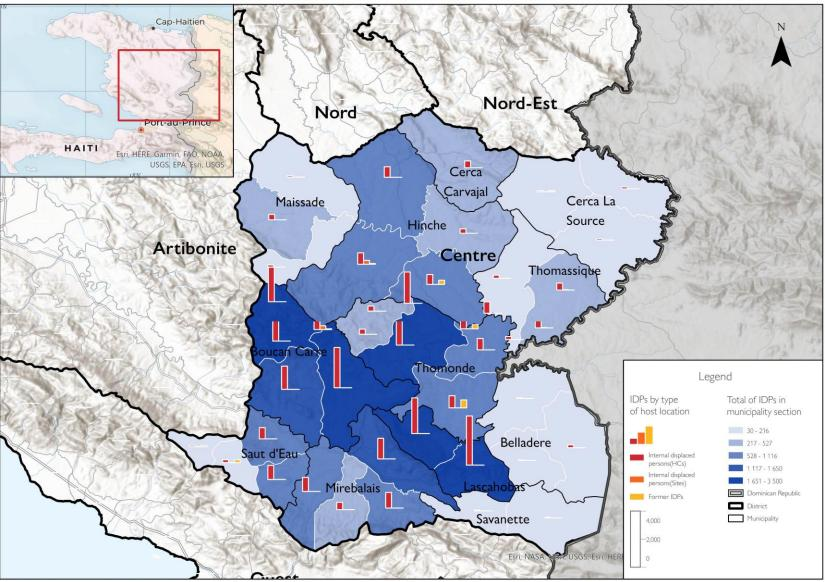


ssessment of the displacement situation the Center District (Round 1) Dashboard #1
Data collection: 16 to 22 June 2023
Publication: 27 July 2023





DISPLACEMENT SITUATION IN THE CENTER DISTRICT – Round 1



This map is for illustrative purposes only. The representations and use of boundaries and geographical names on this map may include errors and do not imply any judgment on the legal status of any territory or official endorsement or acceptance of such boundaries by IOM.



