

# UGANDA MULTI-HAZARD INFOGRAPHIC

Response/DRR Platform Published: 16th May 2024







## Overview of affected population - April 2024

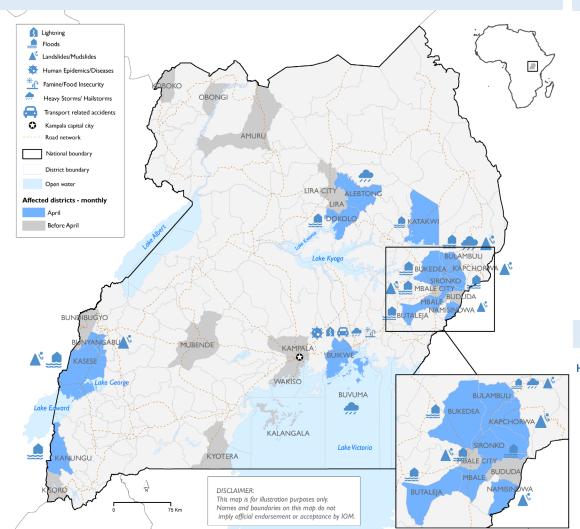


Note: The percentages presented are based on the disaggregated data provided

### April 2024 observations

- O April marked the mid of the first rainy season in Uganda and this triggered natural hazards like landslides/Mudslides in the Elgon and Rwenzori mountain ranges, floods, heavy storms and lightning. Other reported hazards include Human epidemics and disease outbreaks, famine/food insecurity and transport related accidents.
- O The hazards affected 37,866 individuals (11,015 households), with 12,731 people from 3,717 households internally displaced due to the adverse weather conditions.
- O Adults between 18 and 64 years were the most affected age group (56%), followed by children below the age of 18 (31%) and elderly above 64 (13%). Notably, more than half of affected people were female (54%).
- O Urgent needs have emerged, with Shelter, NFI and food assistance as critical priorities in the aftermath of the hazards.
- O Infrastructure damage was significant, with 1,721 houses completely destroyed, 1,401 houses partially damaged, and 147 water facilities and 16 schools affected.

## Districts affected in 2024



#### **Partners**









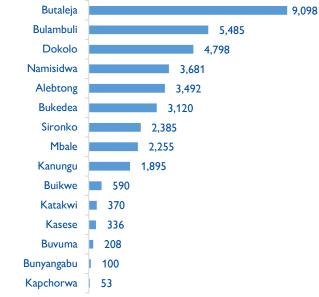




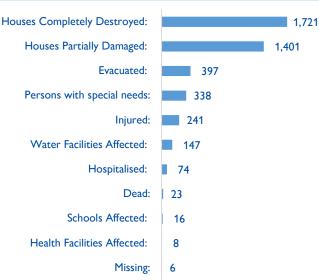




## Affected people by district in April 2024



## Hazard Impacts - April 2024





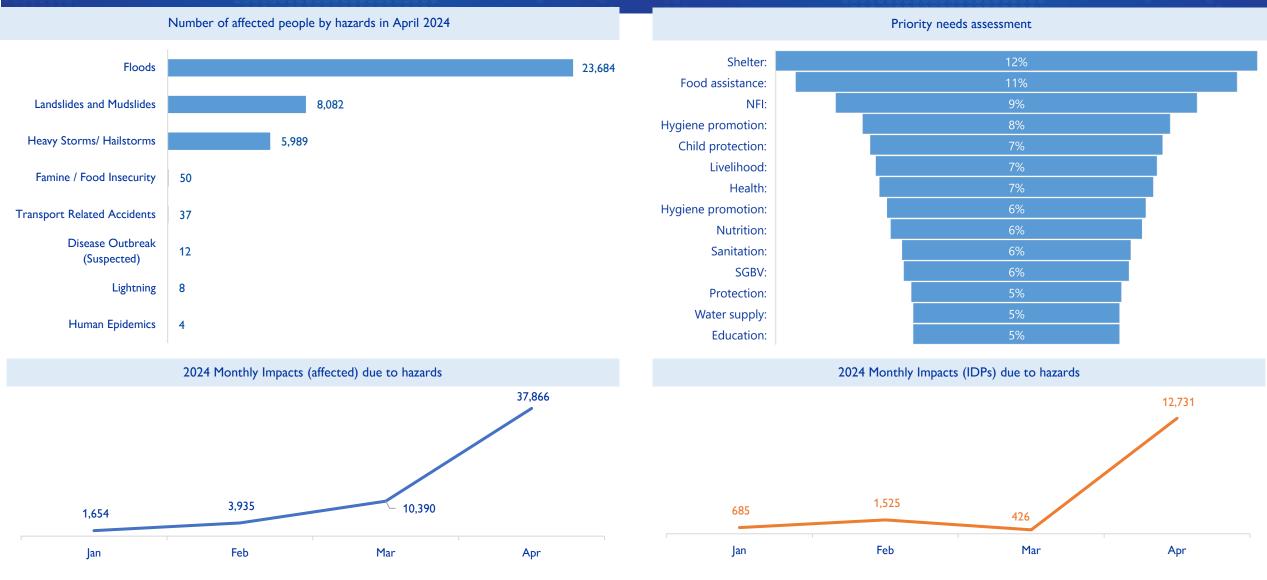
# UGANDA MULTI-HAZARD INFOGRAPHIC

RDH IOM Regional Data Hub East and Horn of Africa

Published: 16th May 2024



Response/DRR Platform



The following citation is required when using any data and information included in this report and information product: "International Organization for Migration (IOM), April 2024. Uganda Multi-hazard Infographic. IOM Uganda".