

HAITI : COVID-19 BORDER MONITORING

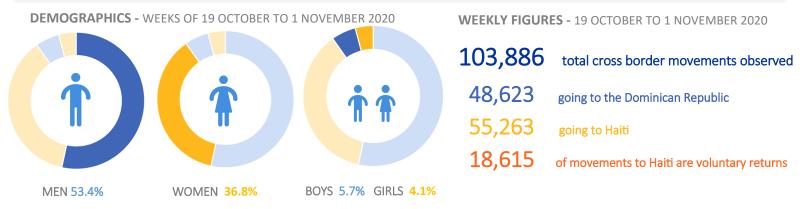
Flow Monitoring on 50 Border Crossing Points between Haiti and the Dominican Republic HAITI - WEEKLY SITREP - 19 OCTOBER TO 1 NOVEMBER 2020 BI-MONTHLY SITREP 26 1 November 2020 23:00 (GMT –4)



CONTEXT

The COVID-19 outbreak first reported in the People's Republic of China in late 2019 was declared a pandemic by the World Health Organisation (WHO) on 11 March 2020. As of 1 November, approximately 46,404,000 confirmed cases had been reported in 213 countries, areas or territories according to WHO and the neighboring country Dominican Republic already reported that 127,591 individuals tested positive to the virus with 2,250 who have died from the disease. On 20 March, the first two cases were confirmed in Haiti and the country remains at high risk of rapid contagion given the weak health system, the proximity and porous border with the Dominican Republic and the limited external connections now possible. In response, the Government of Haiti has communicated many important instructions to minimize the spread of the disease, particularly: closure of schools and factories, closure of airports and ports to passengers, banning of meetings of more than 10 people, nationwide curfew between 20:00 and 5:00 and plea for social distancing guidelines to be respected. Some of these restrictions were lifted or modified by the Haitian government as of 30 June 2020. At present, 9,100 cases of infection, 232 deaths and 7,589 recoveries have been confirmed in Haiti.

IOM has adapted its ongoing Displacement Tracking Matrix (DTM) initiative along the Haiti–Dominican Republic border to support the ongoing preparedness and response. The Flow Monitoring initiative is being carried out in 50 Border Crossing Points between Haiti and the Dominican Republic: 46 unofficial points and 4 official points in collaboration with the Support Group for the Repatriated and Refugees (GARR in French), Jesuit Services to Migrants (SJM in French) and Jano Siksè Border Network (RFJS in Haitian Creole).



BREAKDOWN OF VOLUNTARY RETURNS PER BORDER LOCATION - WEEK OF 19 OCTOBER TO 1 NOVEMBER 2020

Département	Commune	19-Oct	20-Oct	21-Oct	22-Oct	23-Oct	24-Oct	25-Oct	26-Oct	27-Oct	28-Oct	29-Oct	30-Oct	31-Oct	1-Nov	Total per loca- tion
Nord-Est	Ouanaminthe	610	420	516	310	430	404	300	630	476	357	430	310	210	260	5,663
Centre	Belladère	1,006	716	458	597	767	489	689	1,115	938	935	1,063	1600	779	715	11,867
Ouest	Malpasse	83	75	50	36	55	43	60	53	40	23	40	44	29	28	659
Ouest	Cornillon	18	15	22	19	17	13	9	15	14	12	11	14	14	13	206
Ouest	Fonds-Verettes	15	17	16	15	18	12	13	18	17	13	22	8	13	23	220
Total	per date	1,732	1,243	1,062	977	1,287	961	1,071	1,831	1,485	1,340	1,566	1,976	1,045	1,039	18,615

CROSS BORDER MOVEMENTS AT THE BORDER FROM 19 OCTOBER TO 1 NOVEMBER 2020



Please note that the figures above take into account all types of movements (forced, voluntary, daily etc.) observed along the monitored entry points. They do not replace official numbers but rather aim to provide insight on movements trends and patterns observed at the border.

In addition, these figures represent the data entered at the time of the report. Information is being entered consistently and figures updated as the information becomes available.



HAITI : COVID-19 BORDER MONITORING

Flow Monitoring on 50 Border Crossing Points between Haiti and the Dominican Republic HAITI - WEEKLY SITREP - 19 OCTOBER TO 1 NOVEMBER 2020 BI-MONTHLY SITREP 26 1 November 2020 23:00 (GMT –4)



CUMULATIVE FIGURES FROM 17 MARCH 2020

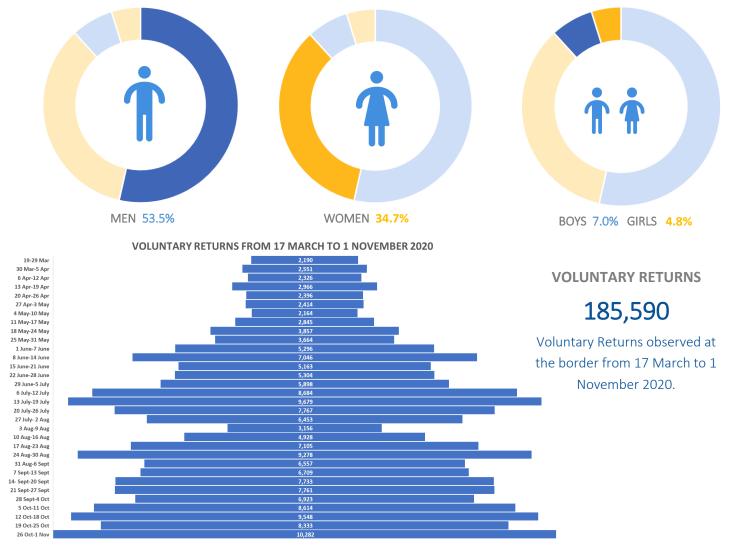
744,405

Cumulative movements observed on border crossing points from 17 March to 1 November 2020. 307,232

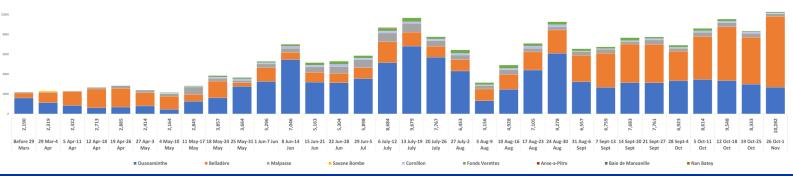
Cumulative movements observed from Haiti to the Dominican Republic from 17 March to 1 November 2020. 437,173

Cumulative movements observed from the Dominican Republic to Haiti from 17 March to 1 November 2020.

DEMOGRAPHICS SINCE ONSET OF COVID-19 IN HAITI - from 17 MARCH TO 1 NOVEMBER 2020



VOLUNTARY RETURNS BY BORDER CROSSING POINTS FROM 17 MARCH TO 1 NOVEMBER 2020



For more information, please contact us at: dtmhaiti@iom.int



HAITI : COVID-19 BORDER MONITORING

Flow Monitoring on 50 Border Crossing Points between Haiti and the Dominican Republic HAITI - WEEKLY SITREP - 19 OCTOBER TO 1 NOVEMBER 2020 BI-MONTHLY SITREP 26 1 November 2020 23:00 (GMT –4)



REPATRIATIONS

The migration of Haitians remains one of the most complex and challenging in the region. It is estimated that there are more than 1.2 million Haitian migrants across the world (MPI 2017), mostly in the United States of America, Canada, France, the Bahamas and the Dominican Republic, among others. Haiti also remains highly exposed to natural disasters such as earthquakes and hurricanes. Adding to these challenges, the country's continuous socio-economic issues caused by political turmoil have consistently caused instability, wide-spread poverty, risks of epidemies among others. These factors combined contribute to exacerbate the country's vulnerability, thus directly driving irregular migration flows.

In line with this, IOM is monitoring other movements and migratory flows outside of Haiti, particularly those observed towards northern countries such as the Bahamas, Turks and Caicos and the United States of America. Indeed, as increased movements and repatriations of Haitian migrants from the Northern part of Haiti (Nord-Ouest, Nord and Nord-Est) have been observed for the better part of 2019 and early 2020, IOM's flow monitoring teams will continue to track all trends that may also affect movements toward the Dominican Republic.

In this context, "Coast Guard" refers to migrants apprehended at sea in the Bahamas, Turks and Caicos and the United States and repatriated by the Coast Guard.

CUMULATIVE FIGURES FROM 2018

2,972 Repatriations since 2018

REPATRIATIONS FIGURES FROM 2018

Country of Origin	Number of repatriated migrants	Female	Male	
Bahamas	1,250	26%	74%	
Chile	257	27%	73%	
Cuba	12	25%	75%	
Dominica	46	26%	74%	
Guadeloupe	50	22%	78%	
Mexico	305	33%	67%	
Turks and Caicos	277	8%	92%	
St Kitts and Nevis	12	0%	100%	
Coast Guard	763	18%	82%	

While repatriations were halted in light of COVID-19 restrictions, they have resumed in June. A total of **1,054** of Haitian migrants were repatriated to Haiti between 1 June to 1 November.

- 797 persons forcefully repatriated from 8 locations (8 countries and at sea)
- 257 persons voluntarily repatriated from Chile

REPATRIATIONS FIGURES AS OF ONSET OF COVID-19 IN HAITI

Month	Country of Origin	Number of repatriated migrants	Female	Male
June 2020	Turks and Caicos Islands	277	8%	92%
July 2020	Bahamas	88	38%	62%
	Bahamas	65	22%	78%
	Chile	150	27%	73%
August 2020	Cuba	12	25%	75%
August 2020	Dominica	46	26%	74%
	Mexico	55	33%	67%
	Coast Guard	117	9%	91%
September 2020	Chile	107*	47%*	53%*
	St Kitts and Nevis	12	0%	100%
October 2020	Bahamas	75	44%	56%
October 2020	Guadeloupe	50	22%	78%

*The breakdown by sex for the repatriation from Chile in September refers only to the 47 persons assisted by IOM and ONM as the complete list was unavailable.



Flow Monitoring on 50 Border Crossing Points between Haiti and the Dominican Republic HAITI - WEEKLY SITREP - 19 OCTOBER TO 1 NOVEMBER 2020



FLOWMINDER-INTERNAL DISPLACEMENT

To further complement the displacement information captured by the Flow Monitoring initiative, IOM Haiti has partnered with the international Non-profit Organization Flowminder, to further understand the mobility within the country following COVID-19. Flowminder uses and analyses anonymized and aggregated data from one of the Mobile Network Operators in Haiti—Digicel—to comprehend mobility patterns of populations in order to support decision making in crises situation such as the COVID-19 pandemic.

Given that large-scale changes in mobility are both a cause and an effect of the pandemic, Flowminder analyzes the effect of population's mobility on the speed and patterns of the epidemic. Moreover, the data collected through Mobile Network Operators will assess how government interventions such as travel restrictions, curfews, closure of public places, banning of gatherings among others, as well as how social and economic shifts caused by the epidemic affect mobility patterns and alter distributions of populations.

REPORT 1—MAIN RESULTS

Changes in mobility of active phone numbers have been observed, particularly:

- Reduction have been observed in the number of daily visitors to densely populated centers (city centers, town centers and main border crossing points) after 20 March.
- No significant changes were observed in most regions, however slight increases were observed in residential and sparsely populated regions.
- In addition, countrywide mobility had also reduced as a reduction of the number of localities visited on average per mobile phone user has also been observed after 20 March.

CHANGES IN THE AVERAGE NUMBER OF LOCATIONS VISITED PER SUBCRIBER (FLOWMINDER - REPORT 1)



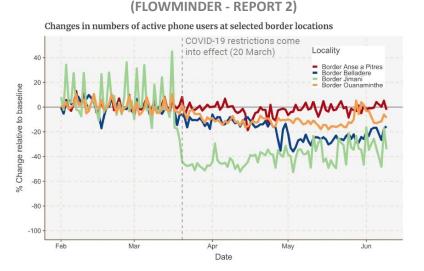
REPORT 2—MAIN RESULTS

Changes in visitor numbers have been observed from 20 March to 30 April, particularly:

- Reduction of movements have been observed near border crossing points and along the roads leading to the official border crossing points of Ouanaminthe, Belladère and Malpasse. No reduction observed for Anse-a-Pitre.
- A decrease has been observed in commercial districts while users have increased in residential and remote areas. These trends may partially reflect diminished visits to workplaces as well as possible relocations from urban to rural areas as an increase in phone usage in rural areas has also been observed.

Decreases observed and highlighted on the first report remain consistent in the second report.

CHANGES IN VISITOR NUMBERS AT BORDER POINTS



For more information, please consult the complete reports on IOM Haiti's Website or Flowminders Website

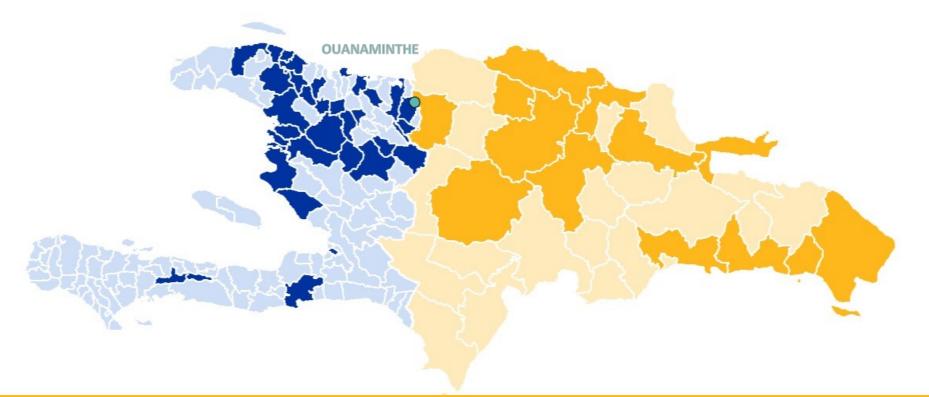


HAITI : COVID-19 BORDER MONITORING Flow Monitoring on 50 Border Crossing Points between Haiti and the Dominican Republic HAITI - WEEKLY SITREP - 19 OCTOBER TO 1 NOVEMBER 2020



Funded by the European Union

ORIGIN AND DESTINATION OF VOLUNTARY RETURNS BY BORDER CROSSING POINT—WEEKS OF 19 OCTOBER TO 1 NOVEMBER 2020- OUANAMINTHE



Origin in Dominican Republic

Dajabon, Santiago, Santo Domingo, Monte Cristi, San Juan, San Pedro de Macoris, Valverde, La Vega, Puerto Plata, Samaná, Altagracia, Espaillat, Monseñor Nouel, La Romana, Distrito Nacional, Duarte

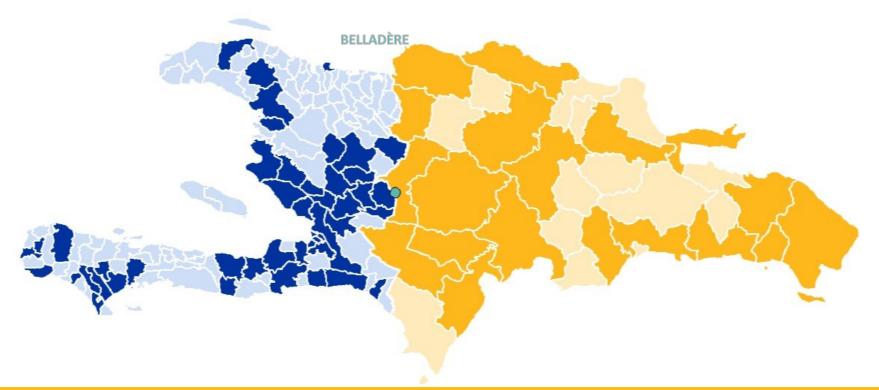
Destination in Haiti: Département	Destination in Haiti: Commune
Nord-Ouest	Port-de-Paix, Saint Louis du Nord, Anse-à-Foleur
Nord	Cap-Haïtien, Limbé, Pilate, Dondon, Bahon, Limbé, Plaisance, Borgne, Limonade, St-Raphaël
Nord-Est	Ouanaminthe, Trou du Nord, Fort-Liberté, Mont-Organisé, Carice
	Gonaives, Marmelade, Gros-Morne, St-Michel, Marchand Dessalines, Desdunes, Grande Saline, L'Estère,
Artibonite	Saint-Marc
Centre	Hinche, Maïssade, Cerca Carvajal, Cerca-La- Source
Ouest	Arcahaie, Delmas
Sud-Est	Jacmel
Nippes	Fonds-des-Nègres, l'Asile





Funded by the European Union

ORIGIN AND DESTINATION OF VOLUNTARY RETURNS BY BORDER CROSSING POINT—WEEKS OF 19 OCTOBER TO 1 NOVEMBER 2020- BELLADÈRE



Origin in Dominican Republic

Azua, Hato Mayor, Barahona, Puerto Plata, Samaná, La Vega, Elias Piña, Independencia, San Juan, Monte Cristi, Santiago, San Cristobal, La Altagracia, El Seibo, Duarte, La Romana, Dajabon, Santo Domingo, Bahoruco, San Pedro de Macoris, Distrito Nacional

Destination in Haiti: Département	Destination in Haiti: Commune
Nord-Ouest	Port-de-Paix
Nord	Cap-Haïtien
Artibonite	Saint-Marc, Verrettes, Gonaïves, Gros Morne, La Chapelle, L'Estère
	Savanette, Hinche, Lascahobas, Mirebalais, Thomonde, Maïssade, Boucan Carré, Saut d'Eau, Belladère,
Centre	Cerca-la- Source
	Carrefour, Arcahaie, Delmas, Léogane, Grand-Goâve, Thomazeau, Cabaret, Cité-Soleil, Petit-Goâve, Pétion-
Ouest	Ville, Tabarre, Port-au-Prince.
Sud-Est	Jacmel, Côte-de-Fer, Marigot, Belle-Anse
Grande' Anse	Jérémie, Chambellan, Anse-d'Ainault
Sud	Cavaillon, Camp-Perrin, Cayes, Chantal, Port-Salut, Port-à-Piment, Torbeck, Tiburon

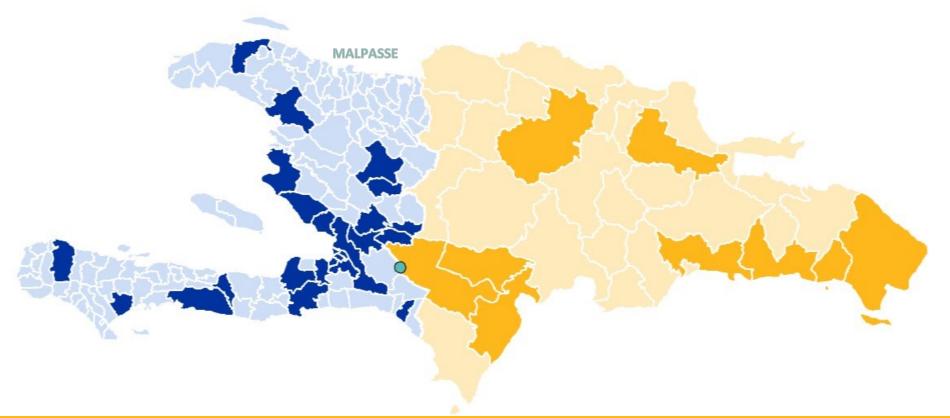
For more information, please contact us at: dtmhaiti@iom.int





Funded by the European Union

ORIGIN AND DESTINATION OF VOLUNTARY RETURNS BY BORDER CROSSING POINT—WEEKS OF 19 OCTOBER TO 1 NOVEMBER 2020- MALPASSE



Origin in Dominican Republic

Independencia, La Romana, Barahona, Duarte, Santiago, San Pedro de Macoris, Bahoruco, La Altagracia, Santo Domingo

Destination in Haiti: Département	Destination in Haiti: Commune
Nord-Ouest	Port-de-Paix
Artibonite	Gonaïves, Saint-Marc
Centre	Mirebalais, Hinche, Savanette, Thomonde
	Delmas, Pétion-Ville, Croix-des-Bouquets, Arcahaie, Cabaret, Tabarre, Léogane, Carrefour, Cité-
Ouest	Soleil, Cornillon, Thomaseau, Port-au-Prince
Sud-Est	Jacmel, Thiotte
Sud	Les Cayes, Aquin
Nippes	Miragoane
Grande' Anse	Jérémie

For more information, please contact us at: dtmhaiti@iom.int

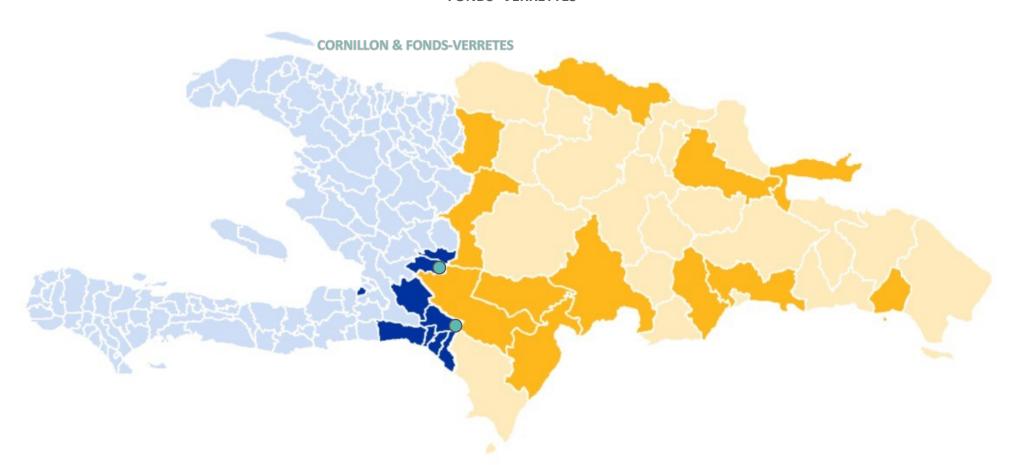


HAITI : COVID-19 BORDER MONITORING Flow Monitoring on 50 Border Crossing Points between Haiti and the Dominican Republic HAITI - WEEKLY SITREP - 19 OCTOBER TO 1 NOVEMBER 2020 BI-MONTHLY SITREP 26 1 November 2020 23:00 (GMT –4)



Funded by the European Union

ORIGIN AND DESTINATION OF VOLUNTARY RETURNS BY BORDER CROSSING POINT—WEEKS OF 19 OCTOBER TO 1 NOVEMBER 2020- CORNILLON & FONDS -VERRETTES



Origin in Dominican Republic

Independencia, Barahona, Bahoruco, Hato Mayor, Azua, San Cristobal, Elias Pina, La Romana, Monte Cristi, Puerto Plata, Duarte, Samana, Santo Domingo, Dajabon, Distrito Naciona

Destination in Haiti: Département	Destination in Haiti: Commune
Centre	Savanette
Ouest	Fonds-Verrettes, Cornillon/Grand-Bois, Ganthier, Port-au-Prince
Sud-Est	Thiotte, Grand-Gosier, Belle-Anse, Anse-à-Pitres