

# DISPLACEMENT TRACKING MATRIX (DTM) - UGANDA

**EMERGENCY EVENT TRACKING (EET)** 

**EL NIÑO IMPACT TRACKING 2023/2024** 

1 October – 14 November 2023

# INDIVIDUALS AFFECTED

# 79,025 Individuals from 15.197 Households affected

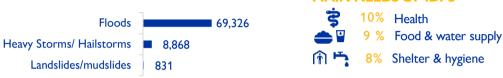
## **INTERNALLY DISPLACED PERSONS**



### DEMOGRAPHICS OF THE AFFECTED POPULATION



#### PEOPLE AFFECTED BY EVENT TYPE



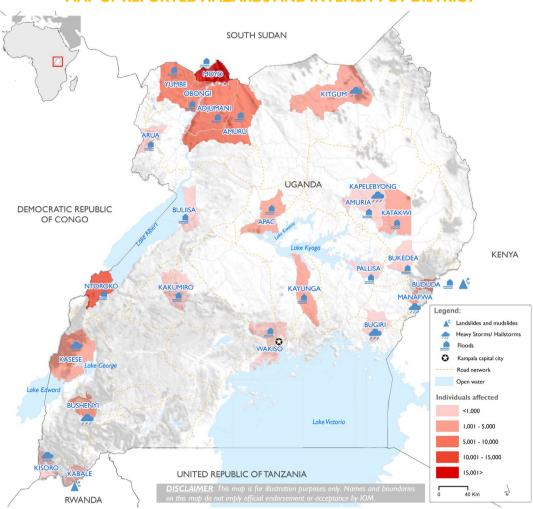
#### **OVERVIEW**

In September 2023, the Prime Minister Office's, in conjunction with Ministry of Water & Environment and Uganda National Meteorological Authority published an alert on the potential impacts of floods related to el niño during the September – December rainy season. To monitor those, DTM Uganda, in collaboration with District Disaster Management Committees and Ministries Departs & Agencie activated its Emergency Event Tracking, In fact, between 1 October and 14 November 2023, over 79,000 individuals have been affected by el niño-related floods and other associated events related to heavy rains, such as landslides, mudslides, and traffic road accidents. Widespread heavy rains have caused significant damage to roads, bridges and properties across various regions, disrupting socio-economic activities and access to education, markets and health facilities; while above 2,600 acres of cultivable land have been destroyed exposing affected communities to food insecurity, especially to the almost 23,600 IDPs.

#### **METHODOLOGY**

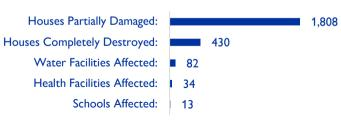
DTM Uganda has implemented an Emergency Event Tracking (EET) tool to monitor displacements resulting from diverse hazards during the current rainy season and el niño phenomenon. In response to significant flooding-induced displacements, the EET tool captures multi-shock events. This crisis-oriented tool is designed to prioritize humanitarian response and facilitate the swift delivery of assistance. With an anticipation of movement towards urban areas, EET coverage is strategically concentrated on affected districts. Data is systematically gathered through weekly interviews with Key Informants, including representatives from DDMCs/MDA, social media alerts and updates covering aspects such as information on affected communities, individuals, infrastructures, demographics of internally displaced persons (IDPs), reasons for displacement, humanitarian assistance, and priority needs.

### MAP OF REPORTED HAZARDS AND INTENSITY BY DISTRICT



# **DAMAGE ON INFRASTRUCTURE**

Roads (km)	540
Bridges	30
Cropland (acres)	2,610





# **DISPLACEMENT TRACKING MATRIX (DTM) - UGANDA**

**EMERGENCY EVENT TRACKING (EET)** 

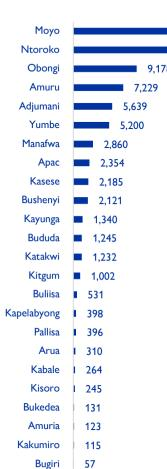
**EL NIÑO IMPACT TRACKING 2023/2024** 

Month 2 IST Oct to 14th Nov 2023

# **INDIVIDUALS AFFECTED BY DISTRICT**

21.091

13.776



Wakiso

3

# **PICTORIAL EVIDENCE**









SOURCE: Respective District Disaster Management Committee Reports