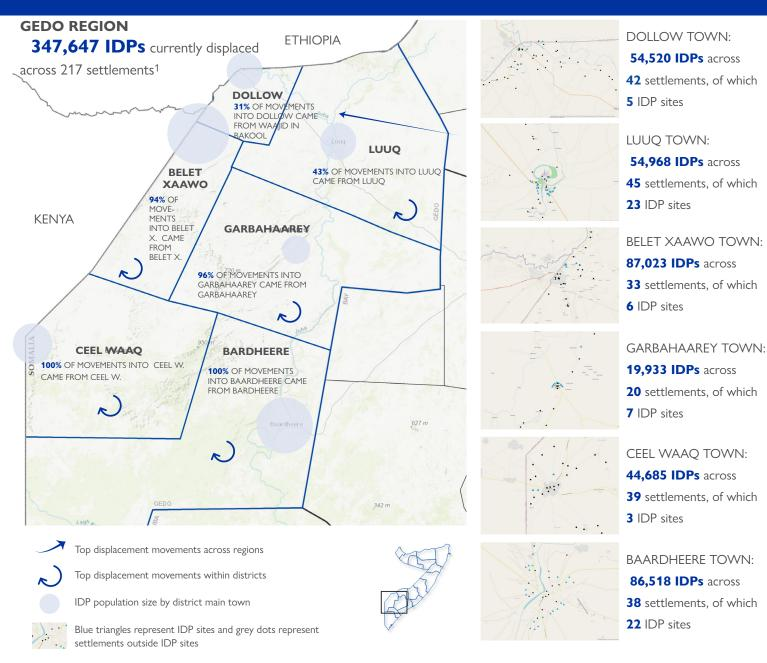


Report 39 13 December 2022 Data collection: 26 to 30 November 2022



POPULATION MOBILITY KEY FINDINGS³

Q	217 assessed settlements
<i>7</i> ,→	11,135 new IDP arrivals
↔	85% movements within the region
13₽	80% movements within the districts
% →	99% spontaneous movements
₩	96% first displacement
×	41% travel between 1-2 days
•Ř	55% move by Animals

On the 23rd of November 2021, the Federal Government of Somalia declared a state of emergency due to drought. Three failed consecutive rainy seasons have resulted in 90% of the country experiencing severe drought conditions. Based on previous drought induced displacement patterns, people will move from rural to urban areas in search of humanitarian services. In order to monitor drought related displacement, DTM has deployed its Emergency Trend Tracking tool.

Since November 2021, **347,647** individuals have been displaced by drought in Gedo region. An estimated **11,135 IDP** arrived to the assessed settlements since last assessment.



Report 39 13 December 2022 Data collection: 26 to 30 November 2022

SUMMARY ON FIGURES²

District main towns	# Settlements	# IDPs
Baardheere	38	86,518
Belet Xaawo	33	87,023
Ceel Waaq	39	44,685
Doolow	42	54,520
Garbahaarey	20	19,933
Luuq	45	54,968
Grand Total	217	347,647



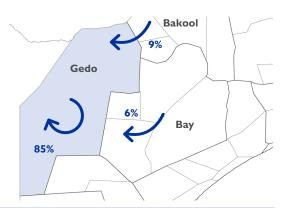
Outide IDP Site IDP Site 40% 60%

IDPS DEMOGRAPHIC PROFILE2

District main towns	# IDPs	# Male adults	# Female adults	# Children	IDPS SEX AND AGE BREAKDOWN
Baardheere	86,518	21,277	26,416	38,825	Female Children
Belet Xaawo	87,023	21,686	26,177	35,363	adult 44%
Ceel Waaq	44,685	12,328	15,494	21,489	
Doolow	54,520	12,788	15,855	25,026	
Garbahaarey	19,933	4,350	6,219	9,364	Male adult 24%
Luuq	54,968	11,496	20,240	23,254	21/0
Grand Total	347,647	83,925	110,401	153,321	

REGION OF ORIGIN³

% IDPs BY REGION OF ORIGIN **Region of origin** % IDPs Bakool 9% Bay 6% 85% Gedo



HUMANITARIAN ASSISTANCE AND NEEDS³



AND/OR GOVERNMENT ACTORS PROVIDING HUMANITARIAN ASSISTANCE

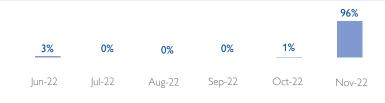
DISPLACEMENT SETTLEMENTS

EXPECTED DISPLACEMENT DURATION AND REASON FOR DISPLACEMENT LOCATION3



% IDPs BY DURATION OF INTENTION TO STAY IN CURRENT LOCATION AND MAIN REASON TO CHOOSE CURRENT DISPLACEMENT LOCATION

TIMELINE OF DISPLACEMENT³



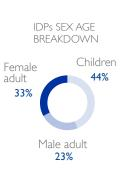
% IDPs PER MONTH OF DISPLACEMENT



Report 39 13 December 2022 Data collection: 26 to 30 November 2022

IDP SITES - SUMMARY FIGURES²

District main towns	# IDPs	# IDP sites
Baardheere	50,746	23
Belet Xaawo	12,044	5
Ceel Waaq	18,133	5
Doolow	12,720	7
Garbahaarey	13,795	6
Luuq	32,936	20
Grand Total	140,374	66



OUSIDE IDP SITES - SUMMARY FIGURES²

IDPs SEX AGE BREAKDOWN

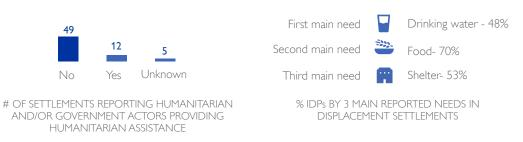


IDP SITES - EXPECTED DISPLACEMENT DURATION AND REASON FOR DISPLACEMENT LOCATION³



% IDPs by Duration of intention to stay in current location and main reason to choose current displacement location

IDP SITES - HUMANITARIAN ASSISTANCE AND NEEDS³

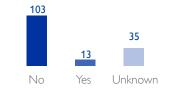


OUTSIDE IDP SITES - EXPECTED DISPLACEMENT DURATION AND REASON FOR DISPLACEMENT LOCATION³



% IDPs BY DURATION OF INTENTION TO STAY IN CURRENT LOCATION AND MAIN REASON TO CHOOSE CURRENT DISPLACEMENT LOCATION

OUTSIDE IDP SITES - HUMANITARIAN ASSISTANCE AND NEEDS³



OF SETTLEMENTS REPORTING HUMANITARIAN AND/OR GOVERNMENT ACTORS PROVIDING HUMANITARIAN ASSISTANCE



DISPLACEMENT SETTLEMENTS



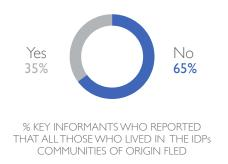
Report 39 13 December 2022 Data collection: 26 to 30 November 2022

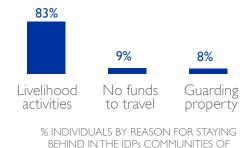
POPULATION CHANGES BETWEEN ROUNDS BY DISTRICT²

										# IDPs p	er round									
District main town	Round 20 (16/07- 20/07)	Round 21 (23/07- 27/07)	Round 22 (30/07- 03/08)	Round 23 (06/08- 10/08)	Round 24 (13/08- 17/08)	Round 25 (20/08- 24/08)	Round 26 (27/08- 31/08)	Round 27 (03/09- 07/09)	Round 28 (10/07- 14/07)	Round 29 (17/09- 21/09)	Round 30 (24/09- 28/09)	Round 31 (01/10- 05/10)	Round 32 (08/10- 12/10)	Round 33 (15/10- 19/10)	Round 34 (22/10- 26/10)	Round 35 (29/10- 2/11)	Round 36 (5/11- 9/11)	Round 37 (12/11- 16/11)	Round 38 (19/11- 23/11)	Round 39 (26/11- 30/11)
Baardheere	67,103	65,775	68,500	72,098	75,687	75,419	78,003	78,727	77,765	79,201	79,893	81,911	83,780	85,484	86,971	89,066	89,866	91,118	94,602	86,518
Belet Xaawo	83,394	85,544	88,058	90,448	92,318	94,902	97,428	99,864	102,626	105,128	107,444	109,802	112,370	114,896	117,602	120,610	124,042	126,344	130,168	87,023
Ceel Waaq	13,389	13,727	14,049	14,314	14,567	14,840	15,113	15,374	15,667	15,989	16,311	16,645	16,949	17,232	17,535	17,838	18,130	18,436	18,749	44,685
Doolow	37,845	38,812	40,150	41,148	42,425	43,571	45,004	46,264	47,442	48,853	50,077	50,903	51,666	52,809	53,777	45,208	54,992	55,356	56,116	54,520
Garbahaarey	3,585	3,695	3,780	3,878	4,103	4,053	4,285	4,467	4,574	4,655	4,782	4,979	5,188	5,273	5,365	5,613	5,718	5,840	5,517	19,933
Luuq	36,388	36,585	36,600	36,726	36,726	36,995	37,109	37,236	37,362	37,502	37,598	37,783	37,843	37,924	38,109	47,553	38,350	38,436	35,504	54,968
Total	241,704	244,138	251,137	258,612	265,826	269,780	276,942	281,932	285,436	291,328	296,105	302,023	307,796	313,618	319,359	325,888	331,098	335,530	343,649	347,647
									# Se	ttlements co	overed per ro	ound								
District main town	(Round 20 (16/07- 20/07)	(Round 21 (23/07- 27/07)	(Round 22 (30/07- 03/08)	(Round 23 (06/08- 10/08)	(Round 24 (13/08- 17/08)	(Round 25 (20/08- 24/08)	(Round 26 (27/08- 31/08)	(Round 27 (03/09- 07/09)	(Round 28 (10/07- 14/07)	(Round 29 (17/09- 21/09)	(Round 30 (24/09- 28/09)	(Round 31 (01/10- 05/10)	(Round 32 (08/10- 12/10)	(Round 33 (15/10- 19/10)	(Round 34 (22/10- 26/10)	(Round 35 (29/10- 2/11)	Round 36 (5/11 -9/11)	Round 37 (12/11- 16/11)	Round 38 (19/11- 23/11)	Round 39 (26/10- 30/10)
Baardheere	38	38	38	38	38	38	38	38	38	38	38	38	38	38	38	38	38	38	38	38
Belet Xaawo	33	33	33	33	33	33	33	33	33	33	33	33	33	33	33	33	33	33	38	33
Ceel Waaq	39	39	39	39	39	39	39	39	39	39	39	39	39	39	39	39	39	39	39	39
Doolow	42	42	42	42	42	42	42	42	42	42	42	42	42	42	42	42	42	42	42	42
Garbahaarey	20	20	20	20	20	20	20	20	20	20	20	20	20	20	20	20	20	20	19	20
Luuq	45	45	45	45	45	45	45	45	45	45	45	45	45	45	45	45	45	45	45	45
		1	1	1			1	1	1		i	i	1					1	1	

INFORMATION ON THE COMMUNITY OF ORIGIN³

Total





ORIGIN



Report 39 13 December 2022 Data collection: 26 to 30 November 2022

CONTEXT AND METHODOLOGY

The Emergency Tracking Tool (ETT) is one of DTM's global components and the objective is to quickly collect information on sudden displacements or population movements triggered by conflicts, natural disasters and/or organized/spontaneous returns. The data collected is of a rapid nature and to help prioritise humanitarian response. It includes information on population groups, displacement location, date and reasons of displacement and priority needs.

As the drought continues to worsen with displacement increasing in Somalia DTM is piloting an ETT tool in Gedo region to monitor displacement trends and hotspots in support of operational planning. During the 2017 drought, DTM Somalia conducted a country wide ETT and the data from that period indicated the highest numbers of displaced individuals were observed in Bay, Banadir and Gedo regions. Based on this and due to IOM's operational presence in Gedo region, DTM decided to deploy an ETT pilot in Gedo region. In addition, based on previous drought induced displacement patterns, the humanitarian community expects that people will move from rural to urban areas in search of humanitarian services. Consequently, this pilot, which concentrates only on drought induced displacements, focuses on the main urban centers and surrounding villages for each district. This pilot has been set-up in two steps:

1- A "baseline assessment" – as on the 23rd of November 2021, the Federal Government of Somalia declared a state of emergency due to drought, the first round of data collection (between January 23, 2022 and February 7, 2022) was a baseline exercise to collect the number of individuals that had been displaced by drought since November 2021.
2- For the following rounds of data collection, DTM enumerators continue to collect the number of individuals that had been displaced by drought since November 2021. However, by comparing the updated IDPs figures to the baseline or previous rounds, DTM team can inform the response on new arrivals and departures for each settlement, as well as on key indicators on the new arrivals (region of origin, humanitarian needs and assistance, timeline of displacement, etc.).

The data is collected through Key Informant Interviews (KIIs) at the settlement level, from Saturday to Wednesday every week. All locations assessed are monitored each week.

LIMITATIONS

The data is collected through Key Informant Interviews (KIIs), consequently the findings should be considered as estimates. The data is also captured for the "majority of the people displaced within a location". For example, the place of origin assessed for the IDPs in one location, is the place of origin of the majority of these IDPs. The detailed information on all places of origin is not collected and reported.

The information provided is related to a specific event (ongoing drought) and does not provide an overview of all population movements within a location. Moreover, the exercise covers the main urban centres and surrounding areas in each district, consequently none of the districts have a full coverage. The GPS coordinates collected can be approximations and are not always exact locations.

DISCLAMERS AND DEFINITIONS

The maps in this report are for illustrative purposes only. Representations and the use of boundaries and geographical names on these maps may include errors and do not imply judgment of the legal status of a territory, nor official recognition or acceptance of these boundaries by IOM.

Definitions:

Urban settlements: neighborhoods located in the main administrative town of each district.

Rural settlements: villages outside of cities and towns.

IDP sites: camp and camp-like settings hosting IDPs.

Spontaneous displacement: is an individual or group who initiate and proceed with their migration plans without any outside assistance from the federal/regional authorities or any other type of international or national assistance. Organized movement is characterized by external support to the persons on the move, the support could be logistical or financial. Drought induced displacements: people are displaced totally or partially because of the drought.