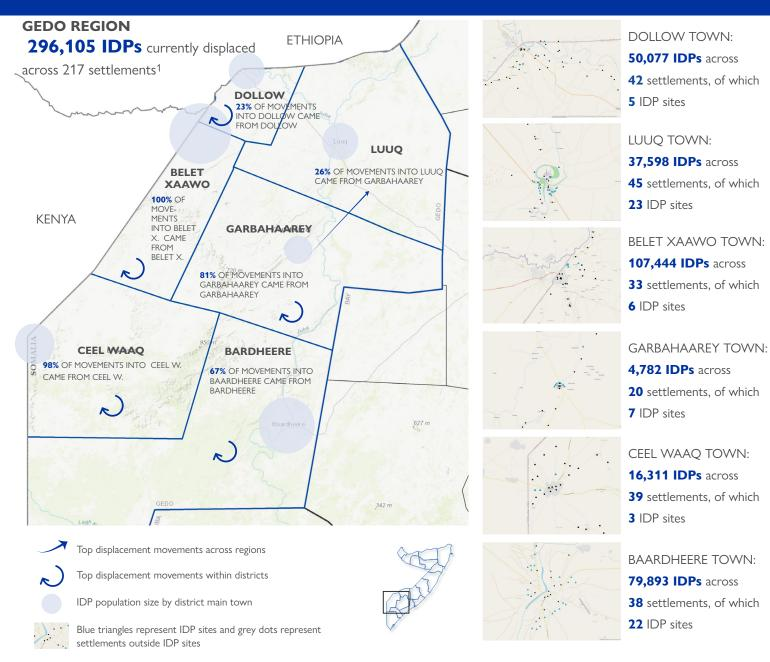


Report 30 05 October 2022 Data collection: 24 to 28 September 2022



POPULATION MOBILITY KEY FINDINGS³

Q	217 assessed settlements
<i>7</i> ,→	6,628 new IDP arrivals
↔	88% movements within the region
13₽	71% movements within the districts
<i>7</i> ,→	99% spontaneous movements
† î•	72% first displacement
×	69% travel between 1-2 days
•Ř	50% move by motor vehicle

On the 23rd of November 2021, the Federal Government of Somalia declared a state of emergency due to drought. Three failed consecutive rainy seasons have resulted in 90% of the country experiencing severe drought conditions. Based on previous drought induced displacement patterns, people will move from rural to urban areas in search of humanitarian services. In order to monitor drought related displacement, DTM has deployed its Emergency Trend Tracking tool.

Since November 2021, **296,105** individuals have been displaced by drought in Gedo region. An estimated **6,628 IDP** arrived to the assessed settlements since last assessment.



Report 30 05 October 2022 Data collection: 24 to 28 September 2022

SUMMARY ON FIGURES²

District main towns	# Settlements	# IDPs
Baardheere	38	79,893
Belet Xaawo	33	107,444
Ceel Waaq	39	16,311
Doolow	42	50,077
Garbahaarey	20	4,782
Luuq	45	37,598
Grand Total	217	296,105



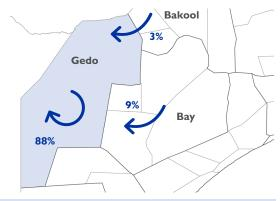
Outide IDP Site 60% 40%

IDPS DEMOGRAPHIC PROFILE²

District main towns	# IDPs	# Male adults	# Female adults	# Children	IDPS SEX AND AGE BREAKDOWN
Baardheere	79,893	19,074	24,103	36,716	Female Children
Belet Xaawo	107,444	24,356	33,754	49,334	adult 45%
Ceel Waaq	16,311	5,700	6,036	4,575	
Doolow	50,077	10,250	14,985	24,842	
Garbahaarey	4,782	1,396	1,513	1,873	Male adult
Luuq	37,598	6,965	14,474	16,159	
Grand Total	296,105	67,741	94,865	133,499	

REGION OF ORIGIN³

Region of origin	% IDPs
Bakool	3%
Bay	9%
Gedo	88%



HUMANITARIAN ASSISTANCE AND NEEDS³

HUMANITARIAN ASSISTANCE



EXPECTED DISPLACEMENT DURATION AND REASON FOR DISPLACEMENT LOCATION³



% IDPs BY DURATION OF INTENTION TO STAY IN CURRENT LOCATION AND MAIN REASON TO CHOOSE CURRENT DISPLACEMENT LOCATION

TIMELINE OF DISPLACEMENT³



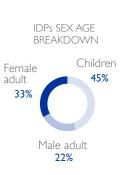
% IDPs PER MONTH OF DISPLACEMENT



Report 30 05 October 2022 Data collection: 24 to 28 September 2022

IDP SITES - SUMMARY FIGURES²

District main towns	# IDPs	# IDP sites
Baardheere	40,331	22
Belet Xaawo	16,854	6
Ceel Waaq	1,966	3
Doolow	30,250	5
Garbahaarey	2,124	7
Luuq	27,879	23
Grand Total	119,404	66



OUSIDE IDP SITES - SUMMARY FIGURES²

District main towns	# IDPs	# non - IDP sites
Baardheere	39,562	16
Belet Xaawo	90,590	27
Ceel Waaq	14,345	36
Doolow	19,827	37
Garbahaarey	2,658	13
Luuq	9,719	22
Grand Total	176,701	151

IDPs SEX AGE BREAKDOWN



IDP SITES - EXPECTED DISPLACEMENT DURATION AND REASON FOR DISPLACEMENT LOCATION³



% IDPs by Duration of intention to stay in current location and main reason to choose current displacement location

IDP SITES - HUMANITARIAN ASSISTANCE AND NEEDS³

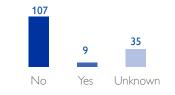


OUTSIDE IDP SITES - EXPECTED DISPLACEMENT DURATION AND REASON FOR DISPLACEMENT LOCATION³



% IDPs BY DURATION OF INTENTION TO STAY IN CURRENT LOCATION AND MAIN REASON TO CHOOSE CURRENT DISPLACEMENT LOCATION

OUTSIDE IDP SITES - HUMANITARIAN ASSISTANCE AND NEEDS³



OF SETTLEMENTS REPORTING HUMANITARIAN AND/OR GOVERNMENT ACTORS PROVIDING HUMANITARIAN ASSISTANCE



% IDPs BY 3 MAIN REPORTED NEEDS IN DISPLACEMENT SETTLEMENTS



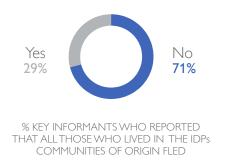
Report 30 05 October 2022 Data collection: 24 to 28 September 2022

POPULATION CHANGES BETWEEN ROUNDS BY DISTRICT²

	# IDPs per round																			
District main town	Round 11 (14/05- 18/05)	Round 12 (21/05- 25/05)	Round 13 (28/05- 01/06)	Round 14 (04/06- 08/06)	Round 15 (10/06- 15/06)	Round 16 (18/06- 22/06)	Round 17 (25/06- 29/06)	Round 18 (02/07- 06/07)	Round 19 (10/07- 14/07)	Round 20 (16/07- 20/07)	Round 21 (23/07- 27/07)	Round 22 (30/07- 03/08)	Round 23 (06/08- 10/08)	Round 24 (13/08- 17/08)	Round 25 (20/08- 24/08)	Round 26 (27/08- 31/08)	Round 27 (03/09- 07/09)	Round 28 (10/09- 14/09)	Round 29 (17/09- 21/09)	Round 30 (24/09- 28/09)
Baardheere	57,833	59,358	66,185	64,813	65,361	65,568	65,521	65,633	66,067	67,103	65,775	68,500	72,098	75,687	75,419	78,003	78,727	77,765	79,201	79,893
Belet Xaawo	70,251	71,504	72,510	72,984	74,802	76,632	77,856	78,654	80,016	83,394	85,544	88,058	90,448	92,318	94,902	97,428	99,864	102,626	105,128	107,444
Ceel Waaq	10,110	10,381	10,666	10,915	11,268	11,719	12,209	12,678	13,034	13,389	13,727	14,049	14,314	14,567	14,840	15,113	15,374	15,667	15,989	16,311
Doolow	26,911	28,721	30,157	31,348	32,485	33,533	34,711	35,917	36,811	37,845	38,812	40,150	41,148	42,425	43,571	45,004	46,264	47,442	48,853	50,077
Garbahaarey	3,065	2,975	3,040	3,100	3,280	3,265	3,385	3,440	3,430	3,585	3,695	3,780	3,878	4,103	4,053	4,285	4,467	4,574	4,655	4,782
Luuq	35,828	34,763	34,760	35,092	35,482	35,566	35,662	35,836	36,129	36,388	36,585	36,600	36,726	36,726	36,995	37,109	37,236	37,362	37,502	37,598
Total	203,998	207,702	217,318	218,252	222,678	226,283	229,344	232,158	235,487	241,704	244,138	251,137	258,612	265,826	269,780	276,942	281,932	285,436	291,328	296,105

	# Settlements covered per round																			
District main	Round 11	Round 12	Round 13	Round 14	Round 15	Round 16	Round 17	Round 18	Round 19	Round 20	Round 21	Round 22	Round 23	Round 24	Round 25	Round 26	Round 27	Round 28	Round 29	Round 30
town	(14/05- 18/05)	(21/05- 25/05)	(28/05- 01/06)	(04/06- 08/06)	(10/06- 15/06)	(18/06- 22/06)	(25/06- 29/06)	(02/07- 06/07)	(10/07- 14/07)	(16/07- 20/07)	(23/07- 27/07)	(30/07- 03/08)	(06/08- 10/08)	(13/08- 17/08)	(20/08- 24/08)	(27/08- 31/08)	(03/09- 07/09)	(10/09- 14/09)	(17/09- 21/09)	(24/09- 28/09)
Baardheere	38	38	38	38	38	38	38	38	38	38	38	38	38	38	38	38	38	38	38	38
Belet Xaawo	31	31	31	31	32	33	33	33	33	33	33	33	33	33	33	33	33	33	33	33
Ceel Waaq	39	39	39	39	39	39	39	39	39	39	39	39	39	39	39	39	39	39	39	39
Doolow	42	42	42	42	42	42	42	42	42	42	42	42	42	42	42	42	42	42	42	42
Garbahaarey	19	20	20	20	20	19	20	20	20	20	20	20	20	20	20	20	20	20	20	20
Luuq	45	45	45	45	45	45	45	45	45	45	45	45	45	45	45	45	45	45	45	45
Total	214	215	215	215	216	216	217	217	217	217	217	217	217	217	217	217	217	217	217	217

INFORMATION ON THE COMMUNITY OF ORIGIN³







Report 30 05 October 2022 Data collection: 24 to 28 September 2022

CONTEXT AND METHODOLOGY

The Emergency Tracking Tool (ETT) is one of DTM's global components and the objective is to quickly collect information on sudden displacements or population movements triggered by conflicts, natural disasters and/or organized/spontaneous returns. The data collected is of a rapid nature and to help prioritise humanitarian response. It includes information on population groups, displacement location, date and reasons of displacement and priority needs.

As the drought continues to worsen with displacement increasing in Somalia DTM is piloting an ETT tool in Gedo region to monitor displacement trends and hotspots in support of operational planning. During the 2017 drought, DTM Somalia conducted a country wide ETT and the data from that period indicated the highest numbers of displaced individuals were observed in Bay, Banadir and Gedo regions. Based on this and due to IOM's operational presence in Gedo region, DTM decided to deploy an ETT pilot in Gedo region. In addition, based on previous drought induced displacement patterns, the humanitarian community expects that people will move from rural to urban areas in search of humanitarian services. Consequently, this pilot, which concentrates only on drought induced displacements, focuses on the main urban centers and surrounding villages for each district. This pilot has been set-up in two steps:

A "baseline assessment" – as on the 23rd of November 2021, the Federal Government of Somalia declared a state of emergency due to drought, the first round of data collection (between January 23, 2022 and February 7, 2022) was a baseline exercise to collect the number of individuals that had been displaced by drought since November 2021.
For the following rounds of data collection, DTM enumerators continue to collect the number of individuals that had been displaced by drought since November 2021. However, by comparing the updated IDPs figures to the baseline or previous rounds, DTM team can inform the response on new arrivals and departures for each settlement, as well as on key indicators on the new arrivals (region of origin, humanitarian needs and assistance, timeline of displacement, etc.).

The data is collected through Key Informant Interviews (KIIs) at the settlement level, from Saturday to Wednesday every week. All locations assessed are monitored each week.

LIMITATIONS

The data is collected through Key Informant Interviews (KIIs), consequently the findings should be considered as estimates. The data is also captured for the "majority of the people displaced within a location". For example, the place of origin assessed for the IDPs in one location, is the place of origin of the majority of these IDPs. The detailed information on all places of origin is not collected and reported.

The information provided is related to a specific event (ongoing drought) and does not provide an overview of all population movements within a location. Moreover, the exercise covers the main urban centres and surrounding areas in each district, consequently none of the districts have a full coverage. The GPS coordinates collected can be approximations and are not always exact locations.

DISCLAMERS AND DEFINITIONS

The maps in this report are for illustrative purposes only. Representations and the use of boundaries and geographical names on these maps may include errors and do not imply judgment of the legal status of a territory, nor official recognition or acceptance of these boundaries by IOM.

Definitions:

Urban settlements: neighborhoods located in the main administrative town of each district.

Rural settlements: villages outside of cities and towns.

IDP sites: camp and camp-like settings hosting IDPs.

Spontaneous displacement: is an individual or group who initiate and proceed with their migration plans without any outside assistance from the federal/regional authorities or any other type of international or national assistance. Organized movement is characterized by external support to the persons on the move, the support could be logistical or financial. Drought induced displacements: people are displaced totally or partially because of the drought.