

FLASH REPORT #16: POPULATION DISPLACEMENT North West/North Central Nigeria.







Casualties: 1 Individual

Movement Trigger: Armed attacks/ **Floods**

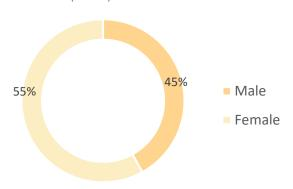
OVERVIEW

The crisis in Nigeria's North Central and North West zones, which involves long-standing tensions between ethnic and linguistic groups; attacks by criminal groups; and banditry/hirabah (such as kidnapping and grand larceny along major highways) led to fresh wave of population displacement.

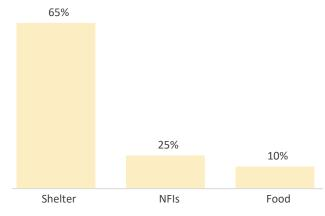
Latest attacks affected 400 individuals, including 8 injuries and 1 fatality, in Charanchi, Sabuwa LGAs of Katsina State and Zagon Kataf LGA of Kaduna State between 07 - 13 September 2020. The attacks caused people to flee to neighboring localities. Also, 1,710 Individuals were displaced due to flooding in Zamfara State from heavy rainfalls that occured during the reporting period.

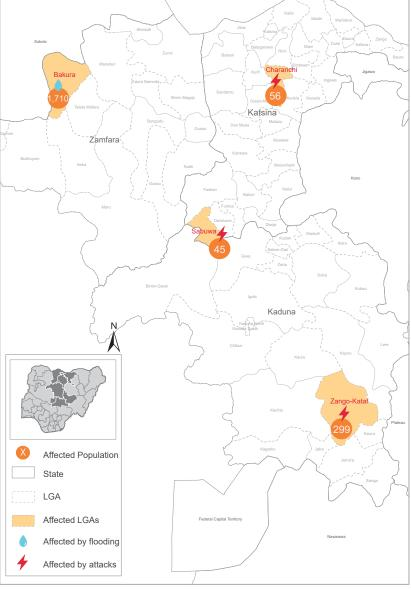
A rapid assessment was conducted by field staff to assess the impact on people and immediate needs.

GENDER (FIG. 1)



MOST NEEDED ASSISTANCE (FIG. 2)





The map is for illustration purposes only. The depiction and use of boundaries, geographic names and related data shown are not warranted to be error free nor do they imply judgment on the legal status of any territory, or any endorsement or acceptance of such boundaries by

AFFECTED POPULATION (TABLE 1)

	Bakura	Charanchi	Sabuwa	Zangon Kataf	TOTAL
Cause of Incident	Floods	Attacks	Attacks	Attacks	
Number of Households	202	7	6	71	286
Number of Individuals	1,710	56	45	299	2,110
Number of Casualties	0	0	0	1	1
Male	759	23	21	149	952
Female	951	33	24	150	1,158
Children	427	9	11	86	533
Number of Damaged Shelters	200	0	0	0	200

"When quoting, paraphrasing, or in any other way using the information mentioned in this report, the source needs to be stated appropriately as follows: "Source: Displacement Tracking Matrix (DTM) of the International Organization for Migration (IOM), September 2020.""



