

DISPLACEMENT TRACKING MATRIX - Nigeria

EMERGENCY TRACKING TOOL (ETT)

DTM Emergency Tracking Tool (ETT) is deployed to track and provide up-to-date information on sudden displacement and other population movements

ETT Report: No. 200 | 30 November - 06 December 2020

Arrivals:
1,142 individuals

Departures:
322 individuals

NEW ARRIVAL SCREENING BY NUTRITION PARTNERS

Children (6-59 months) screened for malnutrition

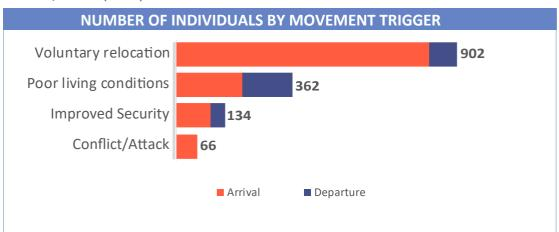
MUAC category of screened children

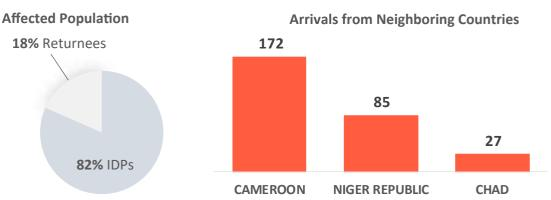
Green: 108 Yellow: 6 Red: 2

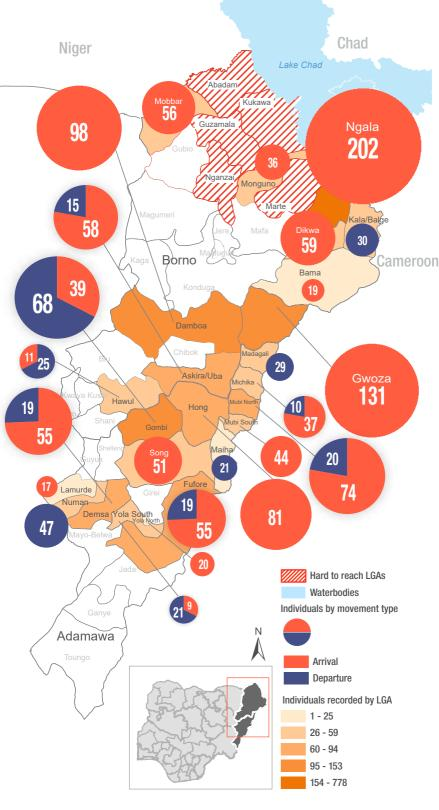
A total of 1,464 movements were recorded, comprising 1,142 arrivals and 322 departures, between 30 November and 6 December 2020. Arrivals were recorded at locations in Askira/Uba, Bama, Damboa, DIkwa, Gwoza, Hawul, Mobbar, Monguno and Ngala Local Government Areas (LGAs) of the most-affected Nigerian State of Borno. Arrivals were also recorded in Demsa, Fufore, Gombi, Hong, Lamurde, Michika, Mubi North, Mubi South, Song, Yola North and Yola South LGAs of the state of Adamawa.

Departures were recorded in Askira/Uba, Hawul and Kala/Balge LGA of Borno; Demsa, Fufore, Gombi, Madagali, Maiha, Michika, Mubi North, Numan and Yola South LGAs of Adamawa.

ETT assessments identified the following movement triggers: voluntary relocation (61.6%), poor living conditions (24.7%), improved security (9.2%), and conflict/Attack (4.5%).







^{*} Movements in Kala/Balge were captured by ETT outreach staff in the LGA

SUMMARY OF MAJOR MOVEMENTS

Ngala: 202 arrivals were recorded in Ngala LGA of Borno state. The arrivals included 98 from Marwa region of Cameroon, 77 from Kala/Balge LGA of Borno state and 27 from Bul region of Chad Republic. All of the movements recorded were as a result of voluntary relocation.

Gwoza: 131 arrivals were recorded in Gwoza LGA of Borno state. The arrivals included 58 from Marwa region in Cameroon, 37 from Yola South LGA of Adamawa state, 29 from Gwoza and 7 from Bama LGAs of Borno state. 50 per cent of the movements recorded were triggered by poor living conditions and the other 50 per cent relocated as a result of Conflict/Attack.

Gombi: 39 arrivals and 68 departures were recorded in Gombi LGA of Adamawa state. The arrivals included 22 from Yola North and 17 from Fufore LGAs of Adamawa state. The departures included 26 from Gombi, 22 from Michika and 20 from Hong LGAs of Adamawa state. All movements recorded were due to voluntary relocation.

Damboa: 98 arrivals were recorded in Damboa LGA of Borno state. All arrivals were from Azur/Multe/Forfor ward in Damboa LGA of Borno state. All of the movements recorded were triggered by poor living conditions.

IOM's Emergency Tracking Tool (ETT) is deployed in Nigeria's northeastern states. Only Local Government Areas (LGAs) in which the IDP population changed since the latest DTM round of assessments are represented in this report. The data has been collected by DTM staff deployed at the locations listed and cross-checked with the partners present on the ground.

NEW ARRIVAL MALNUTRITION SCREENING SUMMARY (CHILDREN 6-59 MONTHS)

An exhaustive nutrition screening using mid-upper arm circumference (MUAC) and Oedema for acute malnutrition was conducted by Sector partners for 116 children of 6-59 months. Of the 116 children screened, the MUAC reading was 2 children (from Accessible areas) in the Red category, 6 were in the Yellow category and 108 were measured in the Green category. No case of Oedema was reported in the 5 LGAs that we received reports from.

The results also include 61 children from neighboring countries (1 in Bama, 9 in Gwoza, 14 in Mobbar and 37 in Ngala). Of all the 61 children measured, 2 children was recorded in the Red category, 56 in the Green category and the remaining 3 in the Yellow category. All children found with acute malnutrition have been admitted for treatment. Please note, the data presented are not surveillance results and should be interpreted with caution.

LGA	Green (>1	2.5cm)	MUAC Ca	1.5cm -	Red (<11.5cm)		Total
	Inaccessible	Accessible	Inaccessible	Accessible	Inaccessible	Accessible	
Bama	0	2	0	0	0	0	2
Damboa	0	6	0	0	0	0	6
Gwoza	1	36	0	3	0	0	40
Mobbar	0	13	0	0	0	1	14
Ngala	0	50	0	3	0	1	54
Total	1	107	0	6	0	2	116
	Nourished		Moderate <i>i</i>	Severe Acute Malnutrition			

Malnutrition (MAM)

(SAM)

Please note, the data presented are not surveillance results and should be interpreted with caution.

Table 1. Details of movements by locations of assessment and locations of arrival / departure - only movements with at least 17 persons are listed below

Nourished

Tracking location			Movement location			A DDIV/AI	DEDARTURE	GRAND
STATE	LGA	WARD	STATE	LGA	WARD	AKKIVAL	DEPARTURE	TOTAL
ADAMAWA	DEMSA	DEMSA	ADAMAWA	DEMSA	KPASHAM	-	19	19
	DEIVISA	DONG	ADAIVIAVVA	LAMURDE	LAMURDE	23	-	23
	FUFORE	PARIYA	ADAMAWA	GIREI	MODIRE VINKLANG	19	-	19
				GOMBI	GOMBI NORTH	-	17	17
	GOMBI	GARKIDA		YOLA NORTH	LUGGERE	22	-	22
		GOMBI NORTH	ADAMAWA	FUFORE	PARIYA	17	-	17
		GOIVIBLINOITTI		HONG	HILDI	-	20	20
		GOMBISOUTH		MICHIKA	MICHIKA II	-	22	22
	GOMBI	GUYAKU		GOMBI	BOGA	-	26	26
	HONG	HILDI	ADAMAWA	GOMBI	GOMBI NORTH	20	-	20
	HUNG	MAYO LOPE	ADAIVIAVVA	HONG	GARAHA	19	-	19
	LAMURDE	WADUKU	ADAMAWA	GUYUK	BOSHIKIRI	17	-	17
	MADAGALI	MADAGALI	ADAMAWA	MUBI SOUTH	GUDE	-	17	17
	MUBI NORTH	MAYO BANI		MUBI NORTH	LAMORDE	20	-	20
		MUCHALA	ADAMAWA		BAHULI	19	-	19
		YELWA		HONG	BANGSHIKA	23	-	23
	MUBI SOUTH	GUDE	ADAMAWA	MADAGALI	MADAGALI	17	-	17
			BORNO	GWOZA	GWOZA TOWN GADAMAYO	27	-	27
	SONG	SONG GARI	ADAMAWA	HONG	BANGSHIKA	19	-	19
	YOLA SOUTH	NAMTARI	BORNO	BAMA	SHEHURI / HAUSARI / MAIRI	-	21	21
BORNO	ASKIRA/UBA	MUSSA	BORNO	ASKIRA/UBA	GIWI/WAMDEO	38	-	38
	DAMBOA	DAMBOA	BORNO	DAMBOA	AZUR MULTE FROFRO	98	-	98
	DIKWA	DIMAA	ONDO	AKURE SOUTH	AKURE	33	-	33
		DIKWA	EDO	ESTAKO WEST	AUCHI	18	-	18
	GWOZA	CIALOZA NALAKANIE (DI II ADI II INI	ADAMAWA	YOLA SOUTH	JIMETA	37	-	37
		GWOZA WAKANE/BULABULIN	BORNO	GWOZA	GUDUF NADADIYO	29	-	29
		PULKA/BOKKO	CAMEROON	MARWA	MORA	46	-	46
	HAWUL	KWAJAFFA HARRANG	BORNO	ASKIRA/UBA	NGULDE	-	25	25
	KALA BALGE	RANN "A"	BORNO	NGALA	NGALA WARD	-	30	30
	MOBBAR	DAMASAK	NIGER REPUBLIC	DIFFA	SHETTIMARI	56	-	56
	MONGUNO	MONGUNO	NIGER REPUBLIC	DIFFA	DIFFA	29	-	29
			BORNO	KALA BALGE	RANN "A"	77	-	77
	NGALA	NGALA WARD	CAMEROON	MARWA	KUSURI	98	-	98
			CHAD	BUL	KINASARAM	27	_	27

The depiction and use of boundaries, geographic names, and related data shown on maps and included in this report are not warranted to be error free nor do they imply judgment on the legal status of any territory, or any endorsement or acceptance of such boundaries by IOM.

When quoting, paraphrasing or in anyway using the information mentioned in this report, the source needs to be stated appropriately as follows: "Source: International Organization for Migration [month, year], Displacement Tracking Matrix (DTM)".

* MUAC data is provided by UNICEF

For more information or to report an alert, please contact:

Henry Kwenin, DTM Project Coordinator: hkwenin@iom.int | +234 903 8852 524

Dave Bercasio, Emergency Coordinator: dbercasio@iom.int | +234 907 5070 001

DTM information products: http://dtm.iom.int/nigeria











