

DISPLACEMENT TRACKING MATRIX - Nigeria

EMERGENCY TRACKING TOOL (ETT)

DTM Emergency Tracking Tool (ETT) is deployed to track and provide up-to-date information on sudden displacement and other population movements

Niger

Movements

Arrivals: 14,085 individuals Departures: 539 individuals

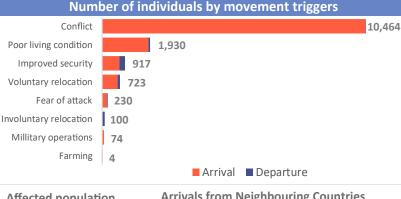
ETT Report: No. 101 | 07 - 13 January 2019

New Arrival Screening by Nutrition Partners

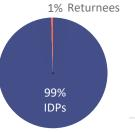
Children (6-59 months) screened for malnutrition **MUAC** category of screened children Green: 390 Yellow: 31

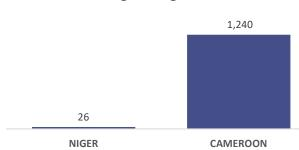
Within the period of 7-13 January 2019, a total of 14,624 movements were recorded, including 14,085 arrivals and 539 departures. Arrivals were recorded at locations in Askira Uba, Bama, Chibok, Damboa, Dikwa, Gwoza, Jere, Kala Balge, Konduga, Mafa, Magumeri, Maiduguri, Mobbar, Monguno and Ngala Local Government Areas (LGAs) of Borno state and locations in Demsa, Fufore, Girei, Gombi, Guyuk, Hong, Lamurde, Madagali, Maiha, Mayo Belwa, Michika, Mubi North, Mubi South, Numan, Song, Yola North and Yola South LGAs of Adamawa state. Departures were recorded at MMC and Askira Uba LGA of Borno state and Demsa, Fufore, Girei, Gombi, Hong, Madagali, Maiha, Mayo Belwa, Mubi North, Mubi South, Numan, Song and Yola North LGAs of Adamawa state.

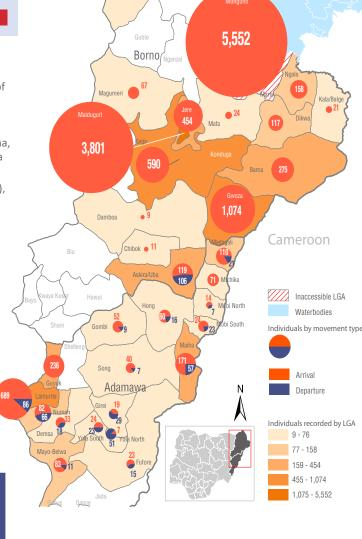
ETT assessments identified the following movement triggers: voluntary relocation (5%), improved security (6%), ongoing conflict (73%), poor living conditions (13%), fear of attacks (2%), involuntary relocation and military operation (1%)











Lake Chad

Summary of major movements

Maiduguri: 3,801 arrivals and 4 departures were recorded in Maiduguri Metropolitan Council (MMC) of Borno state. These include 2,128 arrivals from Baga ward, 387 arrivals from Cross Kauwa ward and 607 arrivals from Doro ward of Kukawa LGA, 561 arrivals from GGSS camp in Monguno LGA, 31 arrivals from Kauri ward of Konduga LGA, 81 arrivals from Damasak ward of Mobbar LGA, 3 arrivals from Gavva Agalapalwa and Pulka Bokko wards of Gwoza LGA, 3 arrivals from Kona ward of Jalingo in Taraba State and 4 departures from Vitinari in Maira ward of Jere LGA. The new arrivals reported to have relocated due to the ongoing conflict except for two individuals who relocated due to military operations. Departure was due to the ongoing conflict.

Monguno: 5,552 arrivals were recorded in Monguno LGA of Borno state. The arrivals were all from Baga ward of Kukawa LGA. The new arrivals reported to have relocated due to the ongoing conflict.

Gwoza: 1,074 arrivals were recorded in Gwoza LGA of Borno state. These include 945 arrivals from Marwa in Cameroon, 22 arrivals from Darajamal ward of Bama LGA, 16 arrivals from Hambagda/Limankara/Jaje ward of Gwoza LGA tracked at Bulabulin/Waka ward of Gwoza LGA in Borno State, 11 arrivals from Wuro-Larde ward of Maiha LGA, 18 arrivals from Lokuwa ward of Mubi North and 3 arrivals from Bakin Kasuwa ward of Madagali LGA of Adamawa State. 91% of the new arrivals reported to have relocated due to poor living condition, 6% due to the ongoing conflict while 3% voluntarily relocated.

Lamurde: 689 arrivals and 86 departures were recorded in Lamurde LGA of Adamawa state. These include 39 arrivals from Jeng in Karim Lamido LGA in Taraba State, 55 arrivals from Bambam ward and 47 arrivals from Cham Mwoana ward in Bambam LGA of Gombe state, 89 arrivals from Gyawana ward and 408 arrivals from Town Hall Camp in Lamurde ward of Lamurde LGA, 22 arrivals from Inburum ward of Numan LGA, 10 arrivals from Nassarawo ward of Yola North, 19 arrivals from Ngorore ward of Yola South LGA, 50 departures from Dumna ward of Guyuk LGA and 36 departures from Gamadio ward of Numan LGA in Adamawa State. 53% of the new arrivals reported to have relocated due to poor living condition while 47% was due to improved security. The departures were triggered by improved security.

New Arrival Malnutrition Screening Summary (children 6-59 months)

An exhaustive nutrition screening using mid-upper arm circumference (MUAC) and Oedema for acute malnutrition was conducted by Sector partners for 427 children of 6-59 months. Of the 427 children screened, the MUAC reading was: 6 children (4 from inaccessible and 2 from accessible area) were in the Red category, 31 were in the Yellow category and 390 were measured in the Green category. No case of Oedema was reported in the 5 LGAs that sent in reports.

The results also include 80 children from neighbouring LGAs (52 from Bama, 7 from Mobbar and 21 from Ngala): of all the 80 children measured, none was in red category, 75 were in the green category and 5 in the yellow category. All children found with severe acute malnutrition have been admitted for

LGA	MUAC Categories							
	Green (≥12.5cm)		Yellow (11.5 cm - 12.5cm)		Red (<11.5cm)		Total	
	In-Accessible	Accessible	In-Accessible	Accessible	In-Accessible	Accessible		
Bama	17	67	3	4	1	0	92	
Gwoza	244	12	19	0	3	1	279	
Kala Balge	0	6	0	0	0	0	6	
Mobbar	0	6	0	2	0	1	9	
Ngala	0	38	0	3	0	0	41	
Total	261	129	22	9	4	2	427	

Nourished Moderate Acute Severe Acute Malnutrition (SAM)

treatment. Please note, the data presented are not surveillance results and should be interpreted with caution.

Table 1. Details of movements by locations of assessment and locations of arrival/departure - only movements with at least 30 persons are listed below

Tracking location			Movement location						
STATE	LGA	WARD	STATE	LGA	WARD	ARRIVAL	DEPARTURE		
ADAMAWA		DUMNA	ADAMAWA	GUYUK	GUYUK	43	-		
	GUYUK			GOTOK	LOKORO	58	-		
	GOTOK			LAMURDE	GYAWANA	50	-		
				NUMAN	IMBURUM	56	-		
	LAMURDE	GYAWANA		GUYUK	DUMNA	-	50		
		LAFIYA	ADAMAWA	LAMURDE	GYAWANA	89	-		
				LAWONDL	LAMURDE	349	-		
			GOMBE	BALANGA	BAMBAM	55	-		
				DALANGA	CHAM MWOANA	47	-		
		LAMURDE	ADAMAWA	LAMURDE	LAMURDE	59	-		
		WADUKU	BORNO	GWOZA	-	48	-		
		WAGGA	ADAMAWA	MADAGALI	MADAGALI	40	-		
	MAIHA	SORAU A	A D A B A A A A A A	MAIHA	SORAU B	132	-		
	IVIAITA	SORAU B	ADAMAWA	MUBI SOUTH	LAMURDE	-	34		
	MAYO BELWA	MAYO BELWA	ADAMAWA	MAYO BELWA	MAYO BELWA	71	11		
BORNO	4 CKID 4 /LID 4	LASSA	BORNO	DAMBOA	-	73	-		
	ASKIRA/UBA	MUSSA	BAUCHI	JAMARE	DOGON JEJI	-	92		
		BUDUWA	CAMEROON	MARWA	MOKOLO	145	-		
	BAMA	SHEHURI	BORNO	BAMA	CHONGOLO	63	-		
			LAGOS	IKEJA	IKEJA	84	-		
	GWOZA	PULKA/BOKKO	ADAMAWA	MUBI NORTH	LOKUWA	49	-		
			CAMEROON	MARWA	MORA	945	-		
	JERE	OLD MAIDUGURI	BORNO	IZI IIZ A VA / A	BAGA	120	-		
				KUKAWA	CROSS KAUWA	135	-		
				NGANZAI	GAJIRAM	199	-		
	KONDUGA	AUNO/CHABBOL	BORNO	KUKAWA	DORO	573	-		
	MAIDUGURI	BOLORI 1	BORNO		BAGA	2,030	-		
				KUKAWA	CROSS KAUWA	360	-		
					DORO	607	-		
		MAFONI		MOBBAR	DAMASAK	81	-		
		MAISANDARI		KUKAWA	BAGA	70	-		
				MONGUNO	MONGUNO	561	-		
	MONGUNO	MONGUNO	BORNO	KUKAWA	BAGA	5,552	-		
	NGALA	NGALA	CAMEROON	MARWA	KUSSIRI	94	-		

The depiction and use of boundaries, geographic names, and related data shown on maps and included in this report are not warranted to be error free nor do they imply judgment on the legal status of any territory, or any endorsement or acceptance of such boundaries by IOM.

For more information or to report an alert, please contact:

Henry Kwenin, DTM Project Coordinator: hkwenin@iom.int | +234 9038852524 Bercasio Dave, Emergency Coordinator: dbercasio@iom.int | +234 9075070001 DTM information products: http://nigeria.iom.int/dtm











