DISPLACEMENT TRACKING MATRIX — NIGERIA **EMERGENCY TRACKING TOOL (ETT)**

SUMMARY OF MOVEMENTS IN BORNO AND ADAMAWA STATES, 20 – 26 May 2024

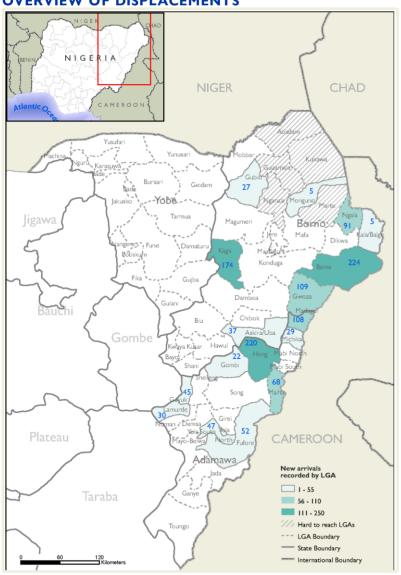


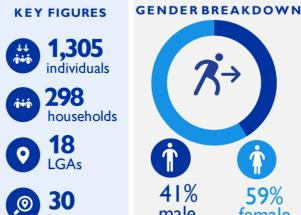
DASHBOARD: 381

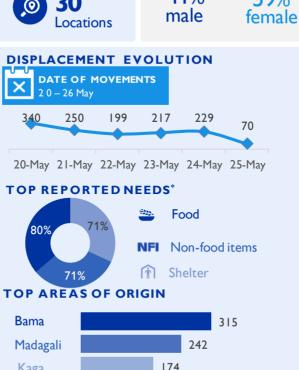
DATA COLLECTION: Week 20, 2024

DATE OF PUBLICATION: 30 May 2024

OVERVIEW OF DISPLACEMENTS







Kaga

METHODOLOGY

The DTM Emergency Tracking Tool (ETT) is deployed to track and collect. information on large and sudden population movements, provide frequent updates on the scale of displacement and quantify the affected population when needed. As a sub-component of the mobility tracking methodology in Nigeria, ETT utilizes direct observations and a broad network of key informants to capture the best estimates of the affected population per location, enabling targeted humanitarian response planning.

LIMITATIONS

The ETT figures reported are not cumulative of all the affected persons thus far but rather provide a snapshot of the current displacement. situation on the date indicated. The data and information reported on this dashboard are related solely to the movements caused by the triggers on page two between 20 – 25 May.

ALERT SUMMARY

Between 20 and 26 May 2024, a total of 1,305 new arrivals were recorded at locations in Adamawa and Borno states. The new arrivals were recorded at locations in Askira/Uba, Bama, Gubio, Gwoza, Kaga, Kala Balge, Monguno and Ngala Local Government Areas(LGAs) of the most conflict-affected Borno State and in Fufore, Gombi, Guyuk, Hong, Lamurde, Madagali, Maiha, Michika, Yola Northind Yola South I GAs of Adamawa State.

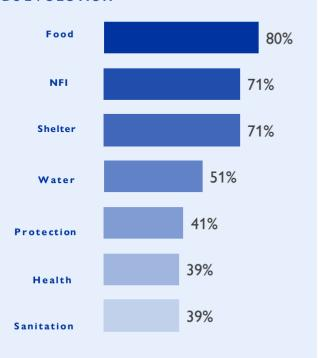
ETT assessments identified the following movement triggers: military operations (306 individuals or 23%), poor living conditions (275 individuals or 21%), fear of attack (245 individuals or 19%), seasonal farming (243 individuals or 19%) improved security (150 individuals or 11%) and family re-unification (86 individuals or 7%).

This map is for illustration purposes only. Names and boundaries on this map do not imply official endorsement or acceptance by IOM

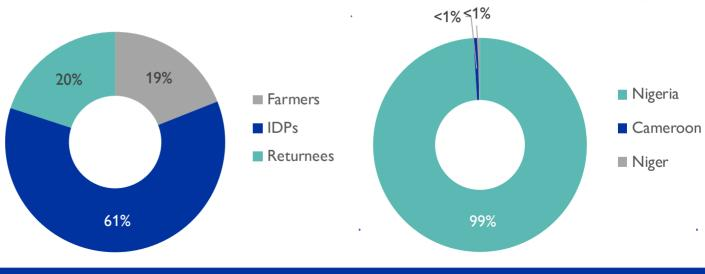


PERCENTAGE OF INDIVIDUALS BY MOVEMENT TRIGGER Military 23% operations Poor living 21% conditions Fear of 19% attack Seasonal 19% farming Improved 11% security Family 7% re-unification

NEEDS EVOLUTION*



ARRIVING POPULATION



NEW ARRIVALS SCREENING BY NUTRITION PARTNERS



231 MUAC

Children (6 – 59 months) Screened for malnutrition. Category of screened children.

Green: 184

Yellow: 32

Red: 15

MALNUTRITION SCREENING SUMMARY OF THE NEW ARRIVALS (CHILDREN 6 – 59 MONTHS)

Between 20 and 26 May 2024, an exhaustive nutrition screening using Mid-Upper Arm Circumference (MUAC) and oedema for acute malnutrition was conducted by sector partners for 231 children aged 6-59 months. Of the 231 children screened, the MUAC reading indicated that 15 were recorded in the red category, 32 in the yellow category and 184 in the green category. No case of oedema was reported in the seven LGAs assessed.

Among the 231 children screened, 68 arrived from neighbouring countries (64 in Mobbar, and 4 in Kala Balge); of all the children measured; 63 were in green category, 3 were in yellow and 2 in the red category. All children found with acute malnutrition have been admitted to the treatment programme.

Please note, the data presented above are not surveillance results and should be interpreted with caution.

LGA	MUAC Categories							
	Green (≥12.5cm)		Yellow (11.5cm – 12.5cm)		Red (<11.5cm)		Total	
	Inaccessible	Accessible	Inaccessible	Accessible	Inaccessible	Accessible		
Bama	56	0	8	0	6	0	70	
Dikwa	18	0	7	0	0	0	25	
Gwoza	26	0	6	0	4	0	36	
Kala Balge	1	0	3	0	0	0	4	
Mobbar	62	0	0	0	2	0	64	
Monguno	1	0	0	0	0	0	1	
Ngala	20	0	8	0	3	0	31	
Total	184	0	32	0	15	0	231	
	Moderate Acute					Savoro Acu		

COUNTRY OF DEPARTURE OF THE POPULATION

Nourished

Moderate Acute
Malnutrition (MAM)

Severe Acute
Malnutrition (SAM)





DISPLACEMENT BREAKDOWN — only the movements with 5 persons and above are listed below.

Arrival location				NI I C. III I		
tate	LGA	Ward	State	LGA	Ward	Number of individuals
	Fufore	Beti	Adamawa	Yola South	Adarawo	52
	Gombi	Gombi North	Adamawa	Madagali	Gulak	22
	Guyuk	Banjiram	Adamawa	Guyuk	Chikila	45
	Hong	Hong	Adamawa	Madagali	Madagali	150
	1 10118	Thilbang	Addillawa	Madagali	Duhu / Shuwa	70
		Pallam	Borno	Biu	Dugja	32
	Madagali	Wagga	Adamawa	Song	Sigire	28
	i iadagaii	Wula	Borno	Kwaya / Kusar	Yimirthalang	26
Adamawa		Gulak	Adamawa	Gombi	Gombi North	22
Adamawa		Mayonguli	Adamawa	Michika	Tumbara / Ngabili	24
	Maiha	Sorau B	Borno	Askira / Uba	Lassa	33
		Sorau 'B'	Adamawa	Mubi North	Lokuwa	11
	Michika	Madzi	Adamawa	Yola South	Bole Yolde Pate	11
	FIICHKA	Michika I	Additiawa	Song	Song Waje	18
	Yola North	Jambutu	Adamawa	Michika	Madzi	12
	Yola South	Adarawo	Adamawa	Fufore	Fufore	24
	Tota 300th	Adarawo		Fufore	Pariya	23
	Lamurde	Lafiya	Adamawa	Lamurde	Waduku	30
		Dille / Huyum	Borno	Askira / Uba	Uba	11
	Askira/Uba	Lassa	Adamawa	Mubi South	Mujara	17
	7 data oba	Mussa	Bomo	Maiduguri	Maisandari	9
			Bomo	Bama	Dipchari / Jere / Dar-Jamal / Kotembe	20
Borno		Shehuri / Hausari / Mairi			Gulumba / Jukkuri / Batra	70
					Lawanti / Malam / Mastari / Abbaram	20
	Bama				Mbuliya / Goniri / Siraja	21
		Buduwa / Bula Chirabe			Dipchari / Jere / Dar-Jamal / Kotembe	47
					Andara/Ajiri /Wulba	46
		Gwoza Wakane/Bulabulin	Borno	Gwoza	Kurana Bassa/Ngoshe - Sama'A	20
	Gwoza				Bita / Izge	64
		Pulka/ Bokko			Bita / Izge	25
	Kaga	Benisheikh	Borno	Kaga	Shettimari	174
	Monguno	Monguno	Niger Republic	Diffa	Diffa	5
	Ngala	Ngala	Borno	Bama	Kumshe /Nduguno	91
	Gubio	Gubio li	Borno	Gubio	Gubio I	27
	Kala Balge	Rann A	Cameroon	Marwa	Makari	5









