# DISPLACEMENT TRACKING MATRIX — NIGERIA **EMERGENCY TRACKING TOOL (ETT)**

SUMMARY OF MOVEMENTS IN BORNO AND ADAMAWA STATES. 13 – 19 May 2024

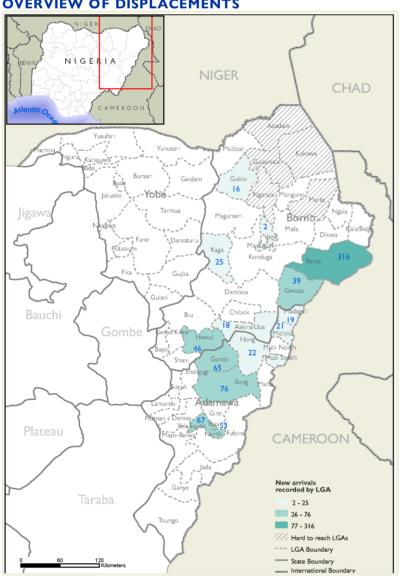


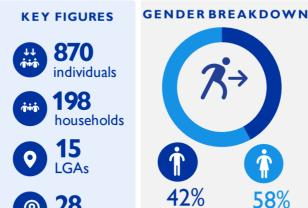
DASHBOARD: 380

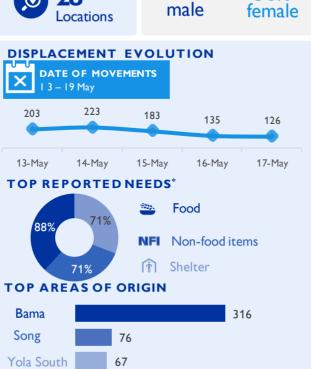
DATA COLLECTION: Week 19, 2024

DATE OF PUBLICATION: 23 May 2024

## OVERVIEW OF DISPLACEMENTS







\*Multiple-choice respon

#### METHODOLOGY

The DTM Emergency Tracking Tool (ETT) is deployed to track and collect. information on large and sudden population movements, provide frequent updates on the scale of displacement and quantify the affected population when needed. As a sub-component of the mobility tracking methodology in Nigeria, ETT utilizes direct observations and a broad network of key informants to capture the best estimates of the affected population per location, enabling targeted humanitarian response planning.

#### LIMITATIONS

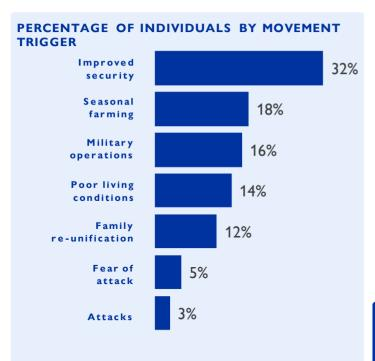
The ETT figures reported are not cumulative of all the affected persons thus far but rather provide a snapshot of the current displacement situation on the date indicated. The data and information reported on this dashboard are related solely to the movements caused by the triggers on page two between 13 – 19 May.

# **ALERT SUMMARY**

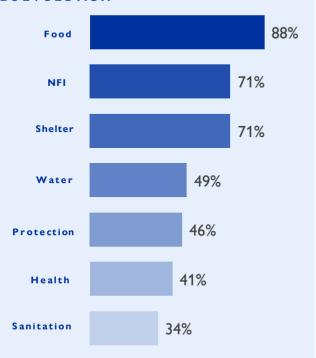
Between 13 and 19 May 2024, a total of 870 new arrivals were recorded at locations in Adamawa and Borno states. The new arrivals were recorded at locations in Askira/Uba, Bama, Gubio, Gwoza, Hawul, Jere, and Kaga Local Government Areas (LGAs) of the most conflict-affected Borno State and in Gombi, Hong, Madagali, Michika, Mubi South, Song, Yola North and Yola South LGAs of Adamawa State.

ETT assessments identified the following movement triggers: improved security (276 individuals or 32%), seasonal farming (154 individuals or 18%), military operations (143 individuals or 16%), poor living conditions (126 individuals or 14%), family re-unification (102 individuals or 12%), fear of attack (44 individuals or 5%) and attack (25 individuals or 3%).

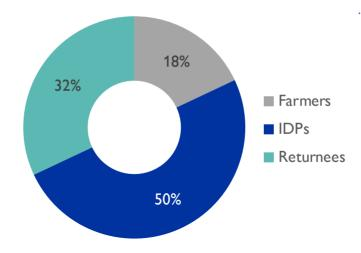




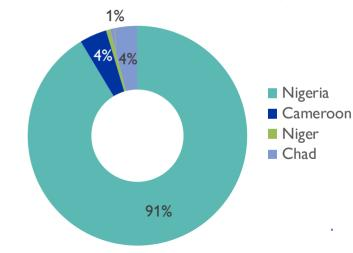
#### NEEDS EVOLUTION\*







## COUNTRY OF DEPARTURE OF THE POPULATION



## NEW ARRIVALS SCREENING BY NUTRITION PARTNERS



**188** MUAC

allow: 29

Category of screened children.

Red: 13

Children (6 – 59 months)

Screened for malnutrition.

# MALNUTRITION SCREENING SUMMARY OF THE NEW ARRIVALS (CHILDREN 6 - 59 MONTHS)

Between 13 and 19 May 2024, an exhaustive nutrition screening using Mid-Upper Arm Circumference (MUAC) and oedema for acute malnutrition was conducted by sector partners for 188 children aged 6-59 months. Of the 188 children screened, the MUAC reading indicated that 13 were recorded in the red category, 29 in the yellow category and 146 in the green category. No case of oedema was reported in the seven LGAs assessed.

Among the 188 children screened, 49 arrived from neighbouring countries (48 in Mobbar, and 1 in Monguno); of all the 49 children measured; 48 were in green category and one in the yellow category. All children found with acute malnutrition have been admitted to the treatment programme.

Please note, the data presented above are not surveillance results and should be interpreted with caution.

LGA	MUAC Categories							
	Green (≥12.5cm)		Yellow (11.5cm – 12.5cm)		Red (<11.5cm)		Total	
	Inaccessible	Accessible	Inaccessible	Accessible	Inaccessible	Accessible		
Bama	63	0	13	0	9	0	85	
Dikwa	22	0	14	0	1	0	37	
Gwoza	6	6	0	0	1	2	15	
Kala Balge	0	1	0	0	0	0	1	
Mobbar	0	47	0	1	0	0	48	
Monguno	0	1	0	0	0	0	1	
Ngala	0	0	1	0	0	0	1	
Total	91	55	28	1	11	2	188	
Nourished			Moderate Acute		Severe Acute			

Malnutrition (MAM)

\*Multiple-choice response



Malnutrition (SAM)

# DISPLACEMENT BREAKDOWN — all movements recorded are listed below.

Arrival location				Number of indications		
tate	LGA	Ward	State LGA		Ward	Number of individuals
	Fufore	Beti	Adamawa	Yola South	Adarawo	24
	ruore	Ribadu	Adamawa	Yola South	Adarawo	26
	Gombi	Gombi South	Adamawa	Yola North	Jambutu	22
	2 - 111 - 1	Garkida	Borno	Hawul	Kwajaffa/Hang	46
		Madagali	Cameroon	Marwa	Mokolo	32
	Madazali	Pallam	Adamawa	Song	Song Gari	27
	Madagali	K/Wuro Ngayandi	Borno	Askira / Uba	Lassa	18
		Duhu/Shuwa	Adamawa	Song	Sigire	28
damawa	Maiha	Mayonguli	Adamawa	Madagali	Madagali	19
Adamawa		Bazza Margi	Adamawa	Yola North	Gwadabawa	13
		Madzi	Adamawa	Gombi	Gombi North	31
	Michika	Michika I	Adamawa	Song	Song Waje	21
	Pilciika	Futudou / Futules	Adamawa	Yola North	Luggere	10
		Futudou / Futules	Adamawa	Yola North	Karewa	8
		Garta/ Ghunchi	Adamawa	Michika	Zah	21
	Mubi North	Digil	Adamawa	Mubi South	Nassarawo	11
	Piddi Nor di	Digil	Adamawa	Yola South	Namtari	17
	Song	Zumo	Adamawa	Gombi	Gombi South	34
	Askira/Uba	Dille / Huyum	Adamawa	Hong	Hildi	22
	Askir a/ Oba	Uba	Chad	Kanem	Kanem	38
Borno		Shehuri/Hausari/Mairi	Borno	Bama	Yabiri Kura/Yabiri Gana/Chongolo	16
	Bama	Shehuri/Hausari/Mairi	Borno	Bama	Gulumba / Jukkuri / Batra	127
	Dama				Lawanti / Malam / Mastari /	
		Buduwa/ Bula Chirabe	Borno	Bama	Abbaram	55
		Buduwa/ Bula Chirabe	Borno	Bama	Andara / Ajiri /Wulba	100
		Gwoza Wakane/Bulabulin	Borno	Gwoza	Hambagda/ Liman Kara/ New Settlement	8
		Gwoza Wakane/Bulabulin	Borno	Gwoza	Kurana Bassa/Ngoshe - Sama'A	7
	Gwoza				Dipchari / Jere / Dar-Jamal /	
		Pulka/ Bokko	Borno	Bama	Kotembe	1
		Pulka/ Bokko	Borno	Bama	Sabsabwa/Soye/Bulongu	12
		Pulka/ Bokko	Borno	Gwoza	Johode/Chikide/Kughum	11
		Pulka/ Bokko	Borno	Gwoza	Dure / Wala / Warabe	13
	Kaga	Benisheikh	Borno	Kaga	Borgozo	25
	Monguno	Monguno	Niger Republic	Diffa	Diffa	4
	Ngala	Ngala	Borno	Bama	Kumshe/Nduguno	5
	Gubio	Gubio I	Borno	Gubio	Felo	16
	Kala Balge	Rann A	Borno	lere	Mashamari	2









