# DISPLACEMENT TRACKING MATRIX — NIGERIA **EMERGENCY TRACKING TOOL (ETT)**

SUMMARY OF MOVEMENTS IN BORNO AND ADAMAWA STATES, 29 April - 5 May 2024



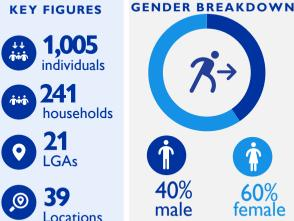
DASHBOARD: 378

DATA COLLECTION: Week 18, 2024

DATE OF PUBLICATION: 9 May 2024

# OVERVIEW OF DISPLACEMENTS NIGERIA NIGER ligawa Konduga Damboa CAMEROON 1 - 50 14 Toungo 101 - 170 Hard to reach I GAs - I GA Boundary

This map is for illustration purposes only. Names and boundaries on this map do not imply official endorsement or acceptance by ION.





# **DISPLACEMENT EVOLUTION** DATE OF MOVEMENTS April – 5 May 265 308 134 3-May 29-Apr 30-Apr 1-May 2-May **TOP REPORTED NEEDS\* NFI** Non-food items Food Shelter **TOP AREAS OF ORIGIN** 228 Bama Yola South 78 Askira/Uba \*Multiple-choice response

#### METHODOLOGY

The DTM Emergency Tracking Tool (ETT) is deployed to track and collect. information on large and sudden population movements provide frequent updates on the scale of displacement and quantify the affected population when needed. As a sub-component of the mobility tracking methodology in Nigeria. ETT utilizes direct observations and a broad network of key informants to capture the best estimates of the affected population per location, enabling targeted humanitarian response planning.

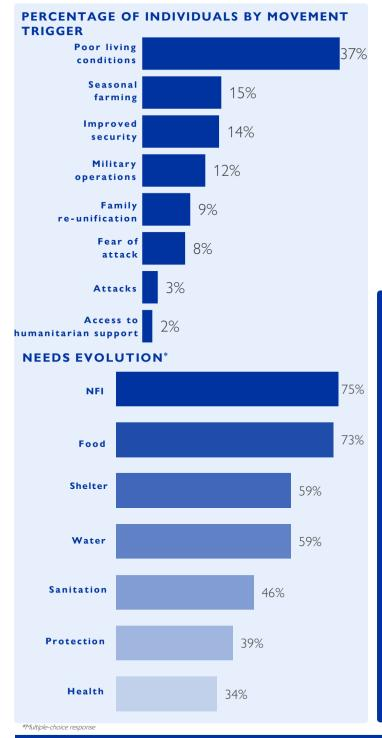
#### LIMITATIONS

The ETT figures reported are not cumulative of all the affected persons thus far but rather provide a snapshot of the current displacement situation on the date indicated. The data and information reported on this dashboard are related solely to the movements caused by the triggers on page two between 29 April – 5 May.

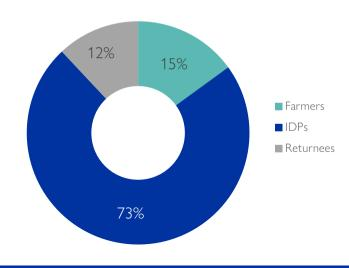
### **ALERT SUMMARY**

Between 29 April and 5 May 2024, a total of 1,005 new arrivals were recorded at locations in Adamawa and Borno states. The new arrivals were recorded at locations in Askira/Uba, Bama, Gubio, Gwoza, Kaga, Kala Balge, Mafa, Monguno and Ngala Local Government Areas (LGAs) of the most conflict-affected Borno State and in Fufore, Gombi, Hong, Lamurde, Madagali, Maiha, Michika, Mubi North, Song, Toungo, Yola North and Yola South LGAs of Adamawa State.

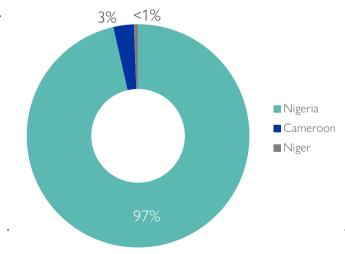
ETT assessments identified the following movement triggers: poor living conditions (370 individuals or 37%), seasonal farming (148 individuals or 15%), improved security (144 individuals or 14%), military operations (118 individuals or 12%), family re-unification (90 individuals or 9%), fear of attack (87 individuals or 8%), attack (29 individuals or 3%) and access to humanitarian support (19 individuals or 2%).







#### COUNTRY OF DEPARTURE OF THE POPULATION



#### NEW ARRIVALS SCREENING BY NUTRITION PARTNERS

**128** MUAC

Category of screened children. Red: 10

Children (6 – 59 months)

Screened for malnutrition.

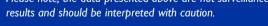
## MALNUTRITION SCREENING SUMMARY OF THE NEW ARRIVALS (CHILDREN 6 – 59 MONTHS)

Between 29 April and 5 May 2024, an exhaustive nutrition screening using Mid-Upper Arm Circumference (MUAC) and oedema for acute malnutrition was conducted by sector partners for 128 children aged 6-59 months. Of the 128 children screened, the MUAC reading indicated that 10 were recorded in the red category, 17 in the yellow category and 101 in the green category. No case of oedema was reported in the five LGAs assessed.

Among the 128 children screened, 25 arrived from neighbouring countries (5 in Bama, 3 in Gwoza and 17 in Mobbar); of all the 25 children measured; 21 were in green, two were in yellow and two were in the red category. All children found with acute malnutrition have been admitted to the treatment programme.

Please note, the data presented above are not surveillance

LGA	MUAC Categories								
	Green (≥12.5cm)		Yellow (11.5cm – 12.5cm)		Red (<11.5cm)		Total		
	Inaccessible	Accessible	Inaccessible	Accessible	Inaccessible	Accessible			
Bama	55	3	4	0	2	2	66		
Gwoza	20	0	7	1	5	0	33		
Kala Balge	0	4	0	2	0	0	6		
Mobbar	0	16	0	1	0	0	17		
Ngala	3	0	2	0	0	1	6		
Total	78	23	13	4	7	3	128		







# DISPLACEMENT BREAKDOWN — only the movements with 13 persons and above are listed below.

Arrival location				N. J. C. B. J. J.			
tate LGA		Ward	State	LGA	Ward	Number of individuals	
Adamawa		Fufore		Fufore	Ribadu	23	
	Fufore	Beti	Adamawa	Yola South	Adarawo	26	
		Gurin				28	
	Gombi	Gombi South	Borno	Gwoza	Gwoza Wakane/Bulabulin	20	
		Kwarhi	Adamawa	Girei	Girei I	21	
	Hong			Yola North	Jambutu	40	
		Madagali	Borno	Maiduguri	Bolori li	19	
	Madagali	Babel	Adamawa	Gombi	Gombi North	25	
		Maiha Gari		Yola South	Namtari	14	
	Maiha	Konkol	Adamawa	Fufore	Fufore	18	
				Yola North	Jambutu	13	
		Bazza Margi		Toungo	Toungo I	14	
		Moda/Dlaka/Ghenjuwa		Hong	Hushere Zum	17	
	Michika	Madzi	Adamawa	Gombi	Gombi North	31	
		Michika I		Yola South	Makama A	12	
		Zah		Yola North	Jambutu	14	
					Chul/Rumirgo	13	
	Mubi North	Digil	Borno	Askira/Uba	Mussa	18	
		Kolere	Plateau	Mangu	Mangu I	24	
	Song	Song Gari	Adamawa	Madagali	Hyambula	27	
		Nassarawo		Mubi North	Vimtim	13	
	Yola North	Limawa	Adamawa	Michika	Madzi	15	
	Yola South	Namtari	Adamawa	Demsa	Dong	13	
	Lamurde	Lafiya	Gombe	Kaltungo	Ture	29	
	Toungo	Toungo 1	Adamawa	Maiha	Konkol	14	
Borno	<u> </u>	Uda/Uvu		Gwoza	Bita/lzge	14	
		Wamdeo /Giwi	Borno	Askira/Uba	Kopa/Multhafu	20	
	Askira/Uba	Ngohi			Uba	17	
		Zadawa /Hausari	Adamawa	Girei	Damare	30	
		Shehuri/Hausari/Mairi	Borno	Bama	Yabiri Kura/Yabiri Gana/Chongolo	34	
					Lawanti/Malam/Mastari/Abbaram	60	
	Bama				Mbuliya/Goniri/Siraja	17	
		Buduwa/Bula Chirabe			Dipchari/Jere/Dar-Jamal/Kotembe	29	
			Cameroon	Marwa	Mora	15	
		Gwoza Wakane/Bulabulin	Gwoza Wakane/Bulabulin		Hambagda/Liman Kara/New Settlement	13	
	Gwoza	Pulka/ Bokko	Borno	Gwoza Bama	Dipchari/Jere/Dar-Jamal/Kotembe	81	
	Kaga	Benisheikh	Borno	Konduga	Nyaleri/Sandia/Yejiwa	18	
	Ngala	Ngala	Borno	Marte	Kirenowa	14	
	Gubio	Gubio I	Borno	Gubio	Felo	18	
	Mafa	Mafa	Borno	Mafa	Gawa	18	









