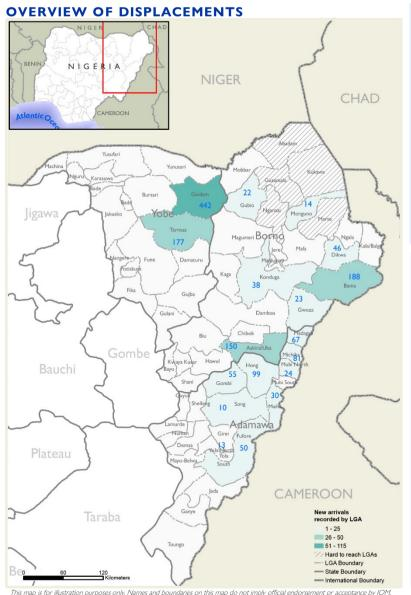
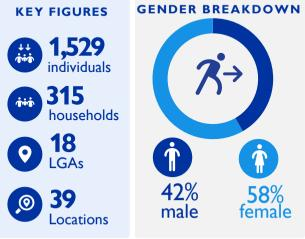
DISPLACEMENT TRACKING MATRIX — NIGERIA EMERGENCY TRACKING TOOL (ETT)

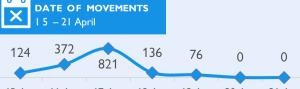
SUMMARY OF MOVEMENTS IN BORNO, ADAMAWA AND YOBE STATES, 15 – 21 April 2024

DASHBOARD: 376 DATA COLLECTION: Week 16, 2024





DISPLACEMENT EVOLUTION



15-Apr 16-Apr 17-Apr 18-Apr 19-Apr 20-Apr 21-Apr

TOP REPORTED NEEDS*



TOP AREAS OF ORIGIN



METHODOLOGY

The DTM Emergency Tracking Tool (ETT) is deployed to track and collect information on large and sudden population movements, provide frequent updates on the scale of displacement and quantify the affected population when needed. As a sub-component of the mobility tracking methodology in Nigeria, ETT utilizes direct observations and a broad network of key informants to capture the best estimates of the affected population per location, enabling targeted humanitarian response planning.

LIMITATIONS

The ETT figures reported are not cumulative of all the affected persons thus far but rather provide a snapshot of the current displacement situation on the date indicated. The data and information reported on this dashboard are related solely to the movements caused by the triggers on page two between 15 - 21 April.

ALERT SUMMARY

Between 15 and 21 April 2024, a total of 1,529 new arrivals were recorded at locations in Adamawa, Borno and Yobe states. The new arrivals were recorded at locations in Askira/Uba, Bama, Dikwa, Gubio, Gwoza, Konduga and Monguno Local Government Areas (LGAs) of the most conflict-affected Borno State, in Fufore, Gombi, Hong, Madagali, Maiha, Michika, Mubi North, Song and Yola North LGAs of Adamawa State and in Geidam and Tarmuwa LGAs of Yobe State.

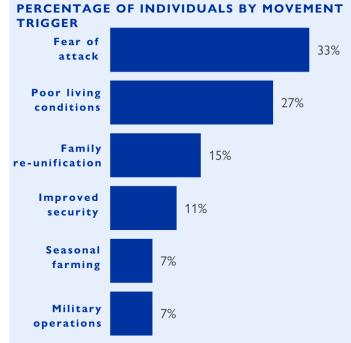
ETT assessments identified the following movement triggers: fear of attack (500 individuals or 33%), poor living conditions (409 individuals or 27%), family re-unification (238 individuals or 15%), improved security (163 individuals or 11%), seasonal farming (113 individuals or 7%) and military operations (106 individuals or 7%).

DATE OF PUBLICATION: 26 April 2024

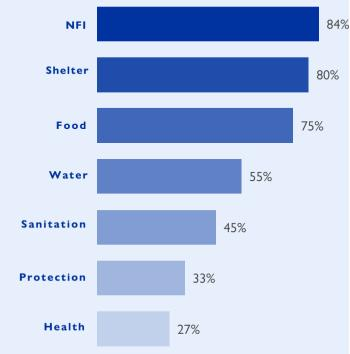
UN MIGRATION

OMUSSIAND Purposes units values and boundaries on this map to not imply uncan endosement of a

For any information extracted from this document, whether paraphrased or used in any way, the source must be acknowledged as follows: "Source: dtm.iom.int"

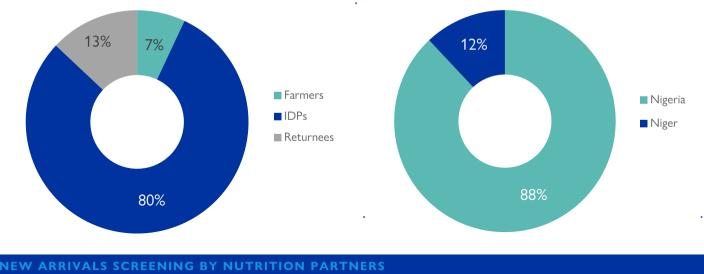


NEEDS EVOLUTION*





COUNTRY OF DEPARTURE OF THE POPULATION





MALNUTRITION SCREENING SUMMARY OF THE NEW ARRIVALS (CHILDREN 6 - 59 MONTHS)

Between 15 and 21 April 2024, an exhaustive nutrition screening using Mid-Upper Arm Circumference (MUAC) and oedema for acute malnutrition was conducted by sector partners for 118 children aged 6-59 months. Of the 118 children screened, the MUAC reading indicated that 17 were recorded in the red category, 16 in the yellow category and 85 in the green category. No case of oedema was reported in the five LGAs assessed.

Among the 118 children screened, 27 arrived from neighbouring countries (1 in Monguno and 26 in Mobbar); of all the 27 children measured; 25 were in green, one was in yellow and one was in the red category. All children found with acute malnutrition have been admitted to the treatment programme.

Please note, the data presented above are not surveillance results and should be interpreted with caution.

LGA	MUAC Categories								
	Green (≥12.5cm)		Yellow (11.5cm – 12.5cm)		Red (<11.5cm)		Total		
	Inaccessible	Accessible	Inaccessible	Accessible	Inaccessible	Accessible			
Bama	51	0	15	0	13	0	79		
Gwoza	5	0	0	0	2	0	7		
Dikwa	2	0	0	0	1	0	3		
Mobbar	0	24	0	1	0	1	26		
Monguno	2	1	0	0	0	0	3		
Total	60	25	15	1	16	1	118		
Nourished Moderate Acute Severe Acute									

Malnutrition (MAM)

*Multiple-choice response



Malnutrition (SAM)

DISPLACEMENT BREAKDOWN

Arrival location			Movement location			Number of individuals
State	LGA	Ward	State	LGA	Ward	Number of individuals
	Fufore	D	Adamawa	Song	Song Waje	26
		Beti	Adamawa	Yola South	Adarawo	24
		Tawa		Mubi North	Lokuwa	30
	Gombi	Guyaku	Adamawa	Yola North	Nasarawo	25
		Hong		Gombi	Gombi South	21
	Hong	Uba		Madagali	Hyambula	24
		Hildi	Adamawa	Girei	Girei li	38
		Kwarhi		Michika	Bazza Margi	16
	Madagali	Madagali	Borno	Maiduguri	Bulablin	43
		K/Wuro Ngayandi	Adamawa	Yola North	Nassarawo	24
Adamawa	Maiha	Mayonguli		Maiha	Humbutudi	16
		Konkol	Adamawa	Maiha	Sorau A	14
					Lassa	10
		Michika li	Borno	Askira / Uba	Mussa	15
	Michika	Moda / Dlaka / Ghenjuwa	Adamawa	Madagali	Pallam	19
		Vi / Boka	Borno	Chibok	Chibok Wuntaku	14
		Michika I		Fufore	Fufore	11
		Futudou / Futules	Adamawa	Yola North	Karewa	12
		Muchalla	Adamawa	Gombi	Guyaku	11
	Mubi North	Betso	Borno	Askira / Uba	Wamdeo/Giwi	13
	Song	Zumo	Adamawa	Gombi	Gombi South	10
	Yola North	Limawa	Adamawa	Fufore	Pariya	13
Borno	Askira/Uba	Chul / Rumirgo	Borno	Askira / Uba	Mussa	22
		Dille / Huyum		Mubi South	Lamorde	20
		Lassa	Adamawa	Hong	Uba	11
		Mussa	Borno	Askira / Uba	Mussa	14
			Adamawa	Yola South	Ngurore	32
		Zadawa/Hausari	Borno	Askira / Uba	Uba	22
		Askira East		Yola North	Doubeli	17
		Uda/Uvu	Adamawa	Maiha	Konkol	12
	Bama	Shehuri / Hausari / Mairi	Borno	Bama	Mbuliya/Goniri/Siraja	77
					Lawanti / Malam / Mastari / Abbaram	20
		Buduwa / Bula Chirabe			Dipchari / Jere / Dar-Jamal / Kotembe	82
	Dikwa	Dikwa Central	Borno	Bama	Gulumba / Jukkuri / Batra	21
				Dikwa	Boboshe	25
	Gubio	Gubio I	Borno	Gubio	Gubio A	22
	Konduga	Auno / Chabbol	Borno	Jere	Tuba	
						22
	Tarrausa	Pabazzida	Nigon Passublia	Magumeri Diffa	Gajigana	177
Yobe	Tarmuwa	Babangida	Niger Republic		Bosso	
	Geidam	Asheikri	Yobe	Geidam	Asheikri	442



TRACKING MATRIX







