DISPLACEMENT TRACKING MATRIX — NIGERIA EMERGENCY TRACKING TOOL (ETT)

SUMMARY OF MOVEMENTS IN BORNO, ADAMAWA AND YOBE STATES, 25 – 31 MARCH 2024



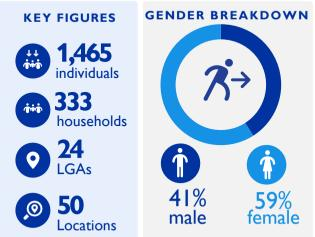
DASHBOARD: 373

DATA COLLECTION: Week 13, 2024

DATE OF PUBLICATION: 04 April 2024

OVERVIEW OF DISPLACEMENTS NIGERIA NIGER AMEROON Borno CAMEROON 1 - 50 151 - 300 Hard to reach I GAs - LGA Roundary

This map is for illustration purposes only. Names and boundaries on this map do not imply official endorsement or acceptance by ION



METHODOLOGY

The DTM Emergency Tracking Tool (ETT) is deployed to track and collect information on large and sudden population movements, provide frequent updates on the scale of displacement and quantify the affected population when needed. As a sub-component of the mobility tracking methodology in Nigeria, ETT utilizes direct observations and a broad network of key informants to capture the best estimates of the affected population per location, enabling targeted humanitarian response planning.

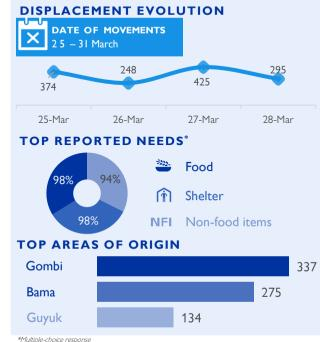
LIMITATIONS

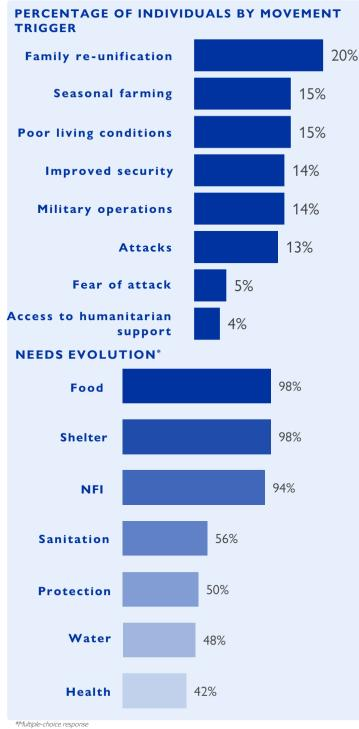
The ETT figures reported are not cumulative of all the affected persons thus far but rather provide a snapshot of the current displacement situation on the date indicated. The data and information reported on this dashboard are related solely to the movements caused by the triggers on page two between 25-31 March.

ALERT SUMMARY

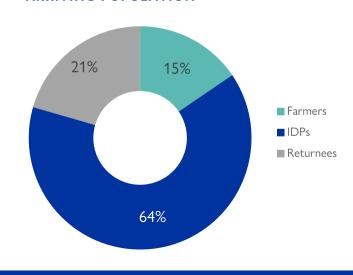
Between 25 and 31 March 2024, a total of 1,465 new arrivals were recorded at locations in Adamawa and Borno states. The new arrivals were recorded at locations in Askira/Uba, Bama, Chibok, Dikwa, Gwoza, Hawul, Kala Balge, Konduga, Mafa, Monguno and Ngala Local Government Areas (LGAs) of the most conflict-affected Borno State, and in Fufore, Girei, Gombi, Guyuk, Hong, Lamurde, Madagali, Maiha, Michika, Numan, Song, Yola North and Yola South LGAs of Adamawa State.

ETT assessments identified the following movement triggers: family reunification (291 individuals or 20%), seasonal farming (227 individuals or 15%), poor living conditions (214 individuals or 15%), improved security (213 individuals or 14%), military operations (199 individuals or 14%), attack (186 individuals or 13%), fear of attack (78 individuals or 5%) and access to humanitarian support (57 individuals or 4%).

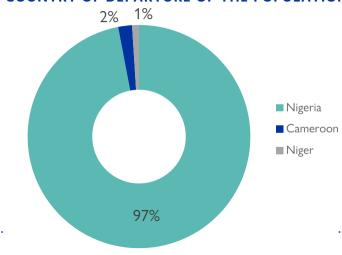








COUNTRY OF DEPARTURE OF THE POPULATION



NEW ARRIVALS SCREENING BY NUTRITION PARTNERS



139 MUAC

Yellow: 19

Category of screened children.

Red: 2

Children (6 – 59 months)

Screened for malnutrition.

MALNUTRITION SCREENING SUMMARY OF THE NEW ARRIVALS (CHILDREN 6 – 59 MONTHS)

Between 25 and 31 March 2024, an exhaustive nutrition screening using Mid-Upper Arm Circumference (MUAC) and oedema for acute malnutrition was conducted by sector partners for 139 children of 6-59 months. Of the 139 children screened, the MUAC reading indicated that two were recorded in the red category, 19 in the yellow category and 118 in the green category. No case of oedema was reported in the seven LGAs assessed.

Among the 139 children screened, 28 arrived from neighbouring countries (2 in Monguno, 25 in Mobbar and 1 in Ngala); of all the 28 children measured; 24 were in green, two were in yellow and one in the red category. All children found with acute malnutrition have been admitted to the treatment programme.

Please note, the data presented above are not surveillance results and should be interpreted

	MUAC Categories								
LGA	Green (≥12.5cm)		Yellow (11.5cm – 12.5cm)		Red (<11.5cm)		Total		
	Inaccessible	Accessible	Inaccessible	Accessible	Inaccessible	Accessible			
Bama	78	0	9	0	1	0	88		
Dikwa	7	0	4	0	1	0	12		
Gwoza	6	0	1	0	0	0	7		
Kala Balge	0	2	0	0	0	0	2		
Mobbar	0	20	0	5	0	0	25		
Monguno	2	0	0	0	0	0	2		
Ngala	0	3	0	0	0	0	3		
Total	93	25	14	5	2	0	139		

idiice

Nourished

Moderate Acute
Malnutrition (MAM)

Severe Acute
Malnutrition (SAM)

DISPLACEMENT BREAKDOWN — only the movements with 15 persons and above are listed below.

Arrival location			Movement location				
State LGA		Ward	State	LGA	Ward	Number of individuals	
	Fufore	Beti	Adamawa	Yola South	Namtari	23	
	Girei	Girei I	Adamawa	Madagali	Hyambula	25	
		Gombi North		Gombi	Garkida	50	
		Tawa				21	
	Gombi	Gabun	Adamawa	Yola South	Namtari	17	
		Guyaku		Gombi	Garkida	101	
		Guyuk	Adamawa	Guyuk	Banjiram	30	
	Guyuk				Dumna	24	
		Hong		Yola South	Mbamba	15	
	Hong	Garaha	Adamawa	Gombi	Gombi North	66	
Adamawa				Hong	Thilbang	45	
		Pallam	Cameroon	Marwa	Mokolo	30	
		Shelmi / Sukur/ Vapura	Borno	Askira / Uba	Uda/Uvu	30	
	Madagali			Jere	Mashamari	24	
		Duhu/ Shuwa	Adamawa	Fufore	Uki Tuki	32	
	Michika	Vi / Boka	Adamawa	Hong	Garaha	18	
		Song Waje		Fufore	Pariya	26	
	Song	Zumo	Adamawa	Gombi	Gombi South	18	
		Waduku	Adamawa	Guyuk	Banjiram	46	
	Lamurde				Dumna	34	
Borno		Chul / Rumirgo		Maiha	Maiha Gari	16	
			Adamawa	Maiha	Manjekin	20	
	Askira/Uba	Askira East		Gombi	Garkida	42	
		Uba		Chibok	Kautikari	30	
		Wamdeo/Giwi	Borno	Askira / Uba	Mussa	27	
				Chibok	Mbalala	30	
		Shehuri / Hausari / Mairi	Borno	Bama	Yabiri Kura/Yabiri Gana/Chongolo	93	
	Bama				Sabsabwa/Soye/Bulongu	106	
		Buduwa / Bula Chirabe			Wulbari/Ndine/Chachile	76	
	Dikwa	Dikwa Central	Borno	Dikwa	Muliye / Jemuri	27	
	Gwoza	Gwoza Wakane/Bulabulin	Borno	Gwoza	Dure / Wala / Warabe	28	
	Hawul	Puba/Vidau/Lokoja	Borno	Hawul	Puba/Vidau/Lokoja	16	
	Ngala	Ngala	Borno	Marte	Kirenowa	15	
	Mafa	Mafa	Borno	Mafa	Loskuri	38	











