DISPLACEMENT TRACKING MATRIX — NIGERIA **EMERGENCY TRACKING TOOL (ETT)**

CAMEROON

New arrivals

151 - 300 Hard to reach I GAs - LGA Boundary

recorded by LGA 1 - 50

SUMMARY OF MOVEMENTS IN BORNO, ADAMAWA AND YOBE STATES, 11 – 17 MARCH 2024



DASHBOARD: 371

DATA COLLECTION: Week 11, 2024

DATE OF PUBLICATION: 21 March 2024

OVERVIEW OF DISPLACEMENTS NIGERIA

















GENDER BREAKDOWN



male

female

METHODOLOGY

The DTM Emergency Tracking Tool (ETT) is deployed to track and collect. information on large and sudden population movements, provide frequent updates on the scale of displacement and quantify the affected population when needed. As a sub-component of the mobility tracking methodology in Nigeria. ETT utilizes direct observations and a broad network of key informants to capture the best estimates of the affected population per location, enabling targeted humanitarian response planning.

LIMITATIONS

The ETT figures reported are not cumulative of all the affected persons thus far but rather provide a snapshot of the current displacement situation on the date indicated. The data and information reported on this dashboard are related solely to the movements caused by the triggers on page two between 11 – 17 March.

ALERT SUMMARY

Between 11 and 17 March 2024, a total of 1.409 new arrivals were recorded at locations in Adamawa and Borno states. The new arrivals were recorded at locations in Askira/Uba, Bama, Biu, Damboa, Dikwa Gwoza, Hawul and Monguno Local Government Areas (LGAs) of the most conflict-affected Borno State, in Fufore, Girei, Gombi, Guyuk, Hong, Lamurde, Madagali, Maiha, Michika, Mubi North, Song, Yola North and Yola South LGAs of Adamawa State.

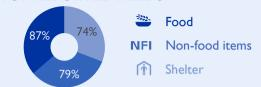
ETT assessments identified the following movement triggers: family reunification (435 individuals or 31%), military operation (291 individuals or 20%), poor living condition (266 individuals or 19%), seasonal farming (173 individuals or 12%), improved security (136 individuals or 10%), fear of attack (98 individuals or 7%) and access to humanitarian support (10 individuals or 1%)



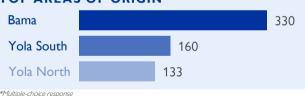


TOP REPORTED NEEDS*

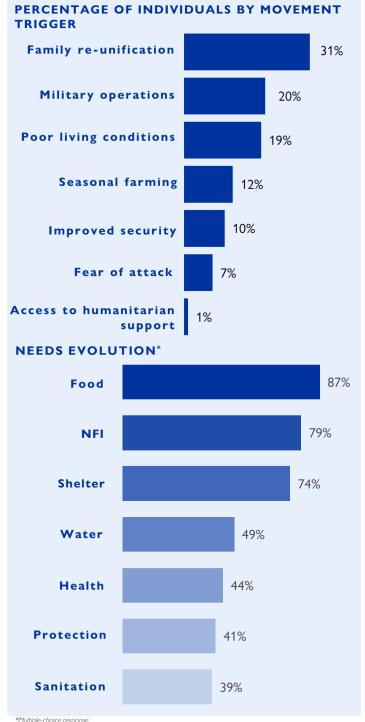
- 17 March



TOP AREAS OF ORIGIN

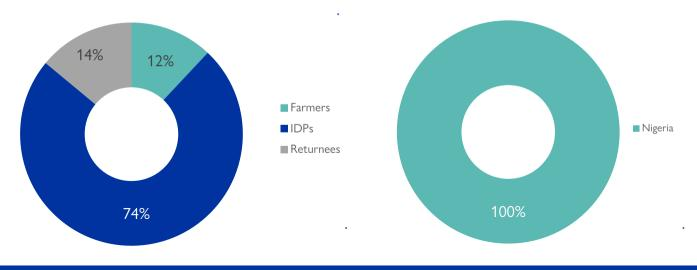






ARRIVING POPULATION

COUNTRY OF DEPARTURE OF THE POPULATION



NEW ARRIVALS SCREENING BY NUTRITION PARTNERS

163 MUAC

Children (6 – 59 months) Screened for malnutrition. Category of screened children.

Red: 9

MALNUTRITION SCREENING SUMMARY OF THE NEW ARRIVALS (CHILDREN 6 – 59 MONTHS)

Between 11 and 17 March 2024, an exhaustive nutrition screening using Mid-Upper Arm Circumference (MUAC) and oedema for acute malnutrition was conducted by sector partners for 163 children of 6-59 months. Of the 163 children screened, the MUAC reading indicated that nine were recorded in the red category, 19 in the yellow category and 135 in the green category. No case of oedema was reported in the five LGAs assessed.


Among the 163 children screened, 42 arrived from neighbouring countries (2 in Gwoza and 40 in Mobbar); of all the 42 children measured; 38 were in green, four were in yellow and none in the red category. All children found with acute malnutrition have been admitted to the treatment programme.

LGA	MUAC Categories								
	Green (≥12.5cm)		Yellow (11.5cm – 12.5cm)		Red (<11.5cm)		Total		
	Inaccessible	Accessible	Inaccessible	Accessible	Inaccessible	Accessible			
Bama	70	0	10	0	1	0	24		
Dikwa	5	0	2	0	4	0	11		
Gwoza	16	2	1	0	2	0	21		
Mobbar	0	36	-	4	-	-	40		
Mongun o	6	0	2	0	0	0	8		
Total	97	38	15	4	9	0	163		

Please note, the data presented above are not surveillance results and should be interpreted







DISPLACEMENT BREAKDOWN — only the movements with 12 persons and above are listed below.

	Arrival location		Movement location			Normalism of the distribution	
State	LGA	Ward	State LGA		Ward	Number of individuals	
		Pariya	Adamawa	Girei	Girei I	26	
		Fufore		Maiha	Konkol	26	
	Fufore	Beti		Vala Oardh	Adarawo	22	
		Gurin		Yola South	Bole Yolde Pate	17	
	Girei	Girei I	Adamawa	Madagali	Hyambula	27	
	0.11	Gombi North	Adamawa	Hong	Shangui	65	
	Gombi	Ga'Anda		Yola South	Bole Yolde Pate	34	
	Guyuk	Guyuk	Adamawa		Banjiram	30	
			Guyuk	Guyuk	Chikila	32	
	Hong	Bangshika		Yola North	Jambutu	61	
		Garaha	Adamawa	Hong	Hong	51	
		Kwarhi		Mubi South	Nassarawo	24	
		Madagali	Borno	Maiduguri	Limanti	36	
damawa	Madagali	Pallam		Mubi North	Yelwa	30	
		Wagga	Adamawa		Vimtim	29	
		K/Wuro Ngayandi		Yola North	Luggere	30	
		Shelmi / Sukur/ Vapura	Borno	Gwoza	Gwoza Wakane / Bulabulin	20	
	Maiha	Sorau B		Demsa	Nassarawo Demsa	16	
		Konkol	Adamawa	Fufore	Fufore	23	
	Michika	Bazza Margi		Yola South	Namtari	30	
		Thukudou/Sufuku/Zah	Adamawa		Karena	30	
	Mubi North	Lokuwa		Maiha	Belel	17	
			Adamawa	Yola South	Adarawo	42	
	Cons	Mayo Bani	Adomosis		Karena	12	
	Song	Song Gari	Adamawa	Yola South	Namtari Maya Barri	15	
	Yola North	Karena	Adamawa	Mubi North	Mayo Bani	12	
	Yola South	Namtari	Adamawa	Guyuk	Dumna Och en Bord	20	
	Lamurde	Lamurde	Adamawa	Numan	Sabon Pegi	35	
	Askira/Uba	Husara / Tampul	Borno	Bama	Sabsabwa/Soye/Bulongu	22	
Borno		Uda / Uvu	Adamawa	Maiha	Humbutudi	13	
		Uba	Borno	Gwoza	Hambagda/ Liman Kara/ New Settlement	19	
	-		Jigawa	Jahun	Kanwa	38	
	Bama	Shehuri / Hausari / Mairi	Borno	Bama	Yabiri Kura/Yabiri Gana/Chongolo	259	
	Biu	Dugja	Borno	Biu	Buratai	14	
	Dikwa	Dikwa Central	Borno	Bam	Gulumba / Jukkuri / Batra	27	
	Gwoza	Pulka Bokko	Borno	Gwoza	Johode/Chikide/Kughum	59	
	Hawul	Kwajaffa/Hang -	Borno	Askira / Uba	Ngulde	17	
	Damboa	Damboa	Borno	Damboa	Mulgwai / Kopchi	16	











