DISPLACEMENT TRACKING MATRIX — NIGERIA EMERGENCY TRACKING TOOL (ETT)

SUMMARY OF MOVEMENTS IN BORNO, ADAMAWA AND YOBE STATES, 04 – 10 MARCH 2024

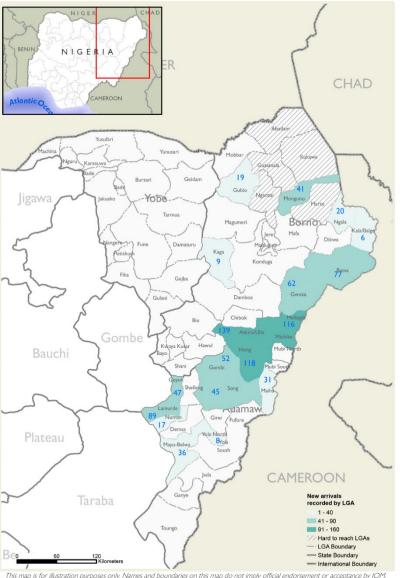


DASHBOARD: 370

DATA COLLECTION: Week 10, 2024

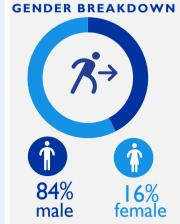
DATE OF PUBLICATION: 14 March 2024

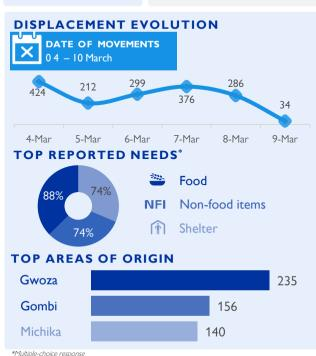
OVERVIEW OF DISPLACEMENTS











METHODOLOGY

The DTM Emergency Tracking Tool (ETT) is deployed to track and collect information on large and sudden population movements, provide frequent updates on the scale of displacement and quantify the affected population when needed. As a sub-component of the mobility tracking methodology in Nigeria, ETT utilizes direct observations and a broad network of key informants to capture the best estimates of the affected population per location, enabling targeted humanitarian response planning.

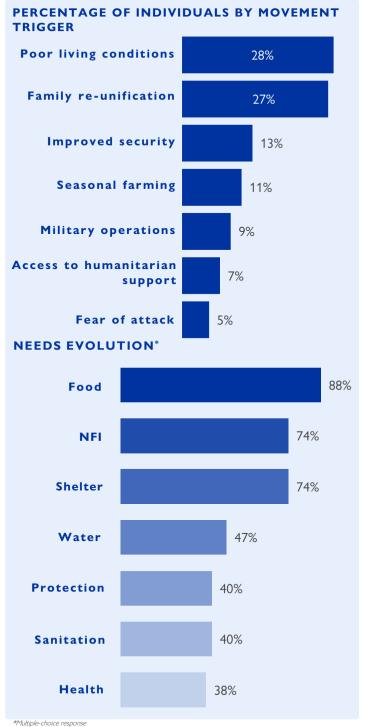
LIMITATIONS

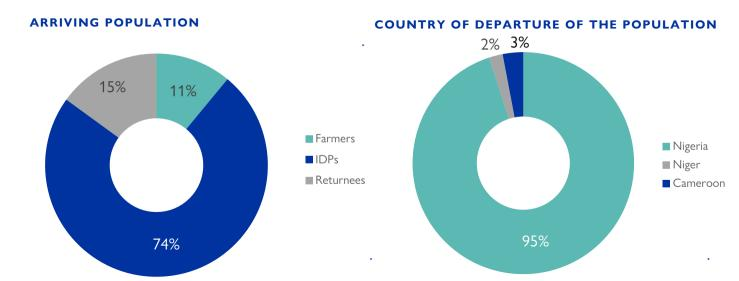
The ETT figures reported are not cumulative of all the affected persons thus far but rather provide a snapshot of the current displacement situation on the date indicated. The data and information reported on this dashboard are related solely to the movements caused by the triggers on page two between 04-10 March.

ALERT SUMMARY

Between 04 and 10 March 2024, a total of 1,102 new arrivals were recorded at locations in Adamawa and Borno states. The new arrivals were recorded at locations in Askira/Uba, Bama, Gubio, Gwoza, Kaga, Kala Balge, Monguno and Ngala Local Government Areas (LGAs) of the most conflict-affected Borno State, in Fufore, Girei, Gombi, Guyuk, Hong, Lamurde, Madagali, Maiha, Mayo Belwa, Michika, Mubi North, Mubi South, Numan, Song, Yola North and Yola South LGAs of Adamawa State and in Geidam and Gulani LGAs of Yobe State...

ETT assessments identified the following movement triggers: poor living conditions (321 individuals or 46%), family re-unification (256 individuals or 23%), improved security (182 individuals or 17%), seasonal farming (144 individuals or 13%), military operations (77 individuals or 7%), access to humanitarian support (72 individuals or 6%) and fear of attack (50 individuals or 5%).







MALNUTRITION SCREENING SUMMARY OF THE NEW ARRIVALS (CHILDREN 6 – 59 MONTHS)

Between 04 and 10 March 2024, an exhaustive nutrition screening using Mid-Upper Arm Circumference (MUAC) and oedema for acute malnutrition was conducted by sector partners for 89 children of 6-59 months. Of the 89 children screened, the MUAC reading indicated that two were recorded in the red category, 10 in the yellow category and 77 in the green category. No case of oedema was reported in the six LGAs assessed.

Among the 89 children screened, 37 arrived from neighbouring countries (15 in Monguno and 22 in Mobbar); of all the 37 children measured; 32 were in green, five were in yellow and none in the red category. All children found with acute malnutrition have been admitted to the treatment programme.

	Total	42	3
ve been	Ngala	0	
the red	Monguno	0	1
hbouring children	Mobbar	0	1
	Kala Balge	3	(

Gwoza

Green (>12.5cm)

Nourished	Moderate Acute Malnutrition (MAM)	Severe Acute Malnutrition (SAM)

MUAC Categories

Yellow (11.5cm - 12.5cm)

Accessible

0

0

0

3

2

Inaccessible

3

0

0

0

0

Please note, the data presented above are not surveillance results and should be interpreted



Total

24

21

3

22

15

89

Accessible

DISPLACEMENT BREAKDOWN — only the movements with 11 persons and above are listed below.

Arrival location			Movement location			
State	LGA	Ward	State	LGA	Ward	Number of individuals
	C 1:	Gombi North		Michika	Moda / Dlaka / Ghenjuwa	33
	Gombi	Duwa	Adamawa	Yola South	Ngurore	19
		Guyuk	Adamawa	Guyuk	Banjiram	19
	Guyuk				Chikila	28
		Mayo Lope	Adamawa	Gombi	Gombi North	53
	Hong	Shangui			Gombi North	65
		Pallam	Katsina	Zango	Dargage	22
		Wagga	Borno	Gwoza	Gwoza Wakane / Bulabulin	28
	Madagali	Shelmi / Sukur/ Vapura	Cameroon	Marwa	Mokolo	47
		Balel	Adamawa	Gombi	Gombi North	19
		Sorau A			Fufore	17
	Maiha	Mayonguli	Adamawa	Fufore	Beti	14
		Bazza Margi		Yola South	Namtari	13
damawa		Moda / Dlaka / Ghenjuwa		Mubi South	Mujara	15
		Vi / Boka		Maiha	Pakka	16
		John		Fufore	Fufore	11
	Michika	Michika I	Adamawa	Hong	Hushere Zum	17
		i licilika i		Song	Song Waje	11
		Zah		Yola North	Karena	20
		Garta / Ghunchi		Madagali	Pallam	37
	Numan	Imburu	Adamawa	Numan	Bare	17
		Song Gari		Gombi	Tawa	19
	Song	Song Waje	Adamawa	Fufore	Beti	26
	Yola North	Limawa	Adamawa	Mayo - Belwa	Gengle	13
	Mayo - Belwa	Mayo Farang	Adamawa	Mayo - Belwa	Mayo Farang	36
	Lamurde	Waduku	Gombe	Kaltungo	Ture li	52
	Lamurde	Lamurde	Adamawa	Numan	Imburu	37
		Chul / Rumirgo	Adamawa	Michika	Michika I	38
		Lassa		Yola South	Namtari	13
	Askira/Uba	Husara / Tampul	Taraba	Jalingo	Kona	19
	Askira/Oda	Askira East	Adamawa	Yola South	Ngurore	11
Borno		Uba	Borno	Askira / Uba	Zadawa/Hausari	25
		Zadawa/Hausari	Adamawa	Girei	Girei I	33
		Chalami / LL	Borno	Bama	Yabiri Kura/Yabiri Gana/Chongolo	55
	Bama	Shehuri / Hausari / Mairi			Gulumba / Jukkuri / Batra	16
	Gwoza	Pulka/ Bokko	Borno	Gwoza	Johode/Chikide/Kughum	54
	Monguno	Monguno	Niger Republic	Diffa	Diffa	41
	Ngala	Ngala	Borno	Konduga	Auno / Chabbol	20
	Gubio	Gubio I	Borno	Gubio	Gazabure	19











