

DISPLACEMENT TRACKING MATRIX - Nigeria

EMERGENCY TRACKING TOOL (ET



DTM Emergency Tracking Tool (ETT) is deployed to track and provide up-to-date information on sudden displacement and other population movements

ETT Report: No. 64 24 April – 2 May 2018

SUMMARY OF MOVEMENTS

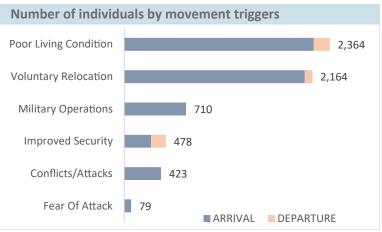
Arrivals: 5.777 individuals

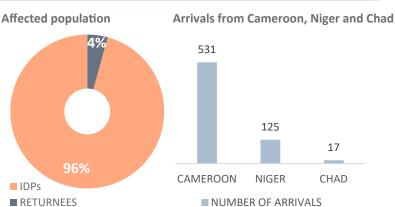
Departures: 441 individuals

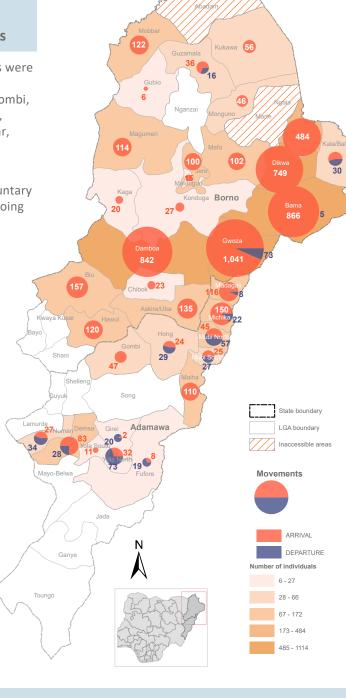
Within the period of 24 April to 2 May 2018, a total of 6,218 movements were recorded, including 5,777 arrivals and 441 departures at locations in Askira/Uba, Bama, Biu, Chibok, Damboa, Demsa, Dikwa, Fufore, Girei, Gombi, Gubio, Guzamala, Gwoza, Hawul, Hong, Jere, Kaga, Kala/Balge, Konduga, Kukawa, Madagali, Mafa, Magumeri, Maiduguri, Maiha, Michika, Mobbar, Monguno, Mubi-North, Mubi-South, Ngala, Numan, Yola-North and Yola-South LGAs of Borno and Adamawa States.

The main triggers of movements were: poor living conditions (38%), voluntary relocation (35%), military operations (11%), improved security (8%), ongoing

conflict (7%), fear of attacks (1%).







Summary of major movements

Gwoza: 1,041 arrivals and 73 departures were recorded in Gwoza Local Government Area (LGA) during the reporting period. These include 223 arrivals at the Transit Camp in Pulka, 501 arrivals at Bulabulin/Wakane ward, 175 arrivals at Gwoza INEC Office from Balkali community due to recent conflict in the area, 142 arrivals at Hausari ward and 73 departures for Adamawa State from Pulka. The movement triggers include ongoing conflict, voluntary relocation and poor living conditions.

Bama: 866 arrivals and 5 departures were recorded in Bama LGA during the reporting period. These include 314 arrivals at Buduwa ward from Cameroon, 167 arrivals at Banki Camp, 364 arrivals at GSSSS Camp, 21 arrivals at Buduwa community from Gulumba ward of Bama and 5 departures from GSSSS Camp for Gwoza LGA. The movement triggers include ongoing conflict, voluntary relocation and poor living conditions.

Damboa: 842 arrivals were recorded at Damboa LGA during the reporting period. These include 731 arrivals at the New IDP Camp in Damboa from Galtumari ward of BIU LGA, 22 arrivals at Abori Gate Camp, 84 arrivals at Abachari community and 5 arrivals at Shuwari community. The movements were voluntary.

Dikwa: 749 arrivals were recorded in Dikwa LGA during the reporting period. These include 706 individuals (296 Households) who were brought by the military to FOB Screening Centre in Dikwa from Bama LGA, 39 individuals who arrived at IOM-Camp Masarmari from Arabic Camp in Ngala LGA and 4 individuals who arrived at Bulabulin community from Hausa Quarters in EDO State.











Table 1. Details of movements by locations of assessment and locations of arrival/departure - only movements with more than 30 persons listed below

Tracking location		Arriving from/Departing to		Movement Details	
Local government area (LGA)	Ward	LGA 1	Ward 1	Arrival	Departure
GWOZA	BULABULIN/GWOZA WAKANE	JERE	MAIRI	48	0
		MADAGALI	GULAK	48	0
		MUBISOUTH	DAWARE	274	0
			WUROPATUJE	129	0
	HAUSARI/GADAMAYO	GWOZA	MBITA/IZGE	175	0
		JERE	MAIRI	65	0
		MUBISOUTH	LAMURDE	66	0
	PULKA	-	DAWARE	0	73
	PULKA/BOKKO	GWOZA	ВОККО	60	0
			DURE	78	0
			NGOSHE	60	0
BAMA	BUDUWA	BAMA	GULUMBA	57	0
			KUMSHE	64	0
		MARWA (CAMEROON)	MORA	314	0
	SHEHURI	BAMA	BOMARI	99	0
			BUDUWA	170	0
			GULUMBA	89	0
DAMBOA	DAMBOA CENTRAL	BIU	GALTUMARI	731	0
		DAMBOA	AZUR MULTE	89	0
DIKWA	DIKWA CENTRAL	BAMA	WALASA	697	0
		NGALA	NGALA	39	0
NGALA	NGALA	DIKWA	ZAFARI	161	0
		MARWA (CAMEROON)	FOTOKOL	30	0
			WAZA	174	0
MICHIKA	MINIKISI WURO NGIKI	GANYE	GANGARASO	41	0
BIU	KATSALA	DAMBOA	AJIGIN	78	0
	ZIRI WIYAKU	BIU	GUR	79	0
ASKIRA/UBA	NGOHI	HAWUL	AZARE	76	0
GUZAMALA	MAIRARI	GUZAMALA	KANGARWA	36	0
HAWUL	DOMCHADA	JERE	JERE	33	0
	KIDANG	GOMBI	NASARAWA	41	0
JERE	OLD MAIDUGURI	MARTE	KERENUWA	81	0
KALA/BALGE	RANN	KALA/BALGE	JARAWA	0	30
KUKAWA	BAGA	HADEJA	MAJEMA	34	0
MADAGALI	DUH/SHUWA	MADAGALI	WAGGA	31	0
	MADAGALI	YOLA NORTH	NASARAWO	31	0
MAGUMERI	AJARI	MAIDUGURI	BILORI 1	35	0
MOBBAR	DAMASAK CENTRAL	DIFA (NIGER)	SHETTIMARI	122	0
YOLA NORTH	NASSARAWO	MADAGALI	MADAGALI	0	31

The depiction and use of boundaries, geographic names, and related data shown on maps and included in this report are not warranted to be error free nor do they imply judgment on the legal status of any territory, or any endorsement or acceptance of such boundaries by IOM.

For more information or to report an alert, please contact:

Henry Kwenin, DTM Project Coordinator: hkwenin@iom.int | +234 9038852524 Fouad Diab, Emergency Coordinator: fdiab@iom.int | +234 9075070001

DTM information products: http://nigeria.iom.int/dtm









