

COVID-19 Point of Entry Dashboard 103: North-east Nigeria

30 April – 06 May 2022





Rann





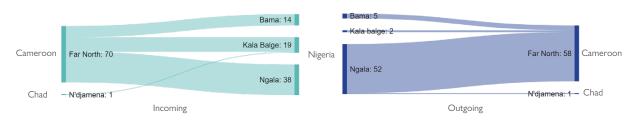
130

Total movements (Incoming and outgoing) observed

OVERVIEW

During the COVID-19 pandemic, IOM's Displacement Tracking Matrix (DTM), in collaboration with the World Health Organization (WHO), monitors cross-border movements to and from Nigeria's Borno State in north-east Nigeria. Assessments are conducted at Points of Entry located along the border with Cameroon.

OVERVIEW OF MOVEMENTS (FIG. 1)



A range of data was collected during the assessments to better inform on travellers' nationalities, sex, reasons for moving, mode of transportation and timeline of movement as shown in figures 2 to 5 below:

NATIONALITIES OF TRAVELLERS (FIG. 2) <1% 1% 1% Cameroo nian Chadian Nigerian Nigerien(<1%)



Reasons for movement	Number of Individuals	Percentage
Short term local movement	54	42%
Family visit	49	38%
Economic migration	14	11%
Seasonal	12	9%
Health condition	1	1%
Grand Total	130	100%



Niger Chad Nigeria Main Border N'djamena Borno **B**anki € \$70 Far North Cameroon Adamawa 60 Miles

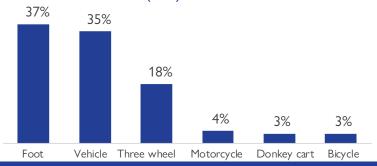
The map is for illustration purposes only. The depiction and use of boundaries, geographic names and related data shown are not warranted to be error-free, nor do they imply a judgment

SEX (FIG. 3)

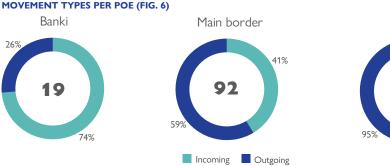
98%







SOURCE: ESRI, IOM & OPENSTREETMAP (OSM)



PASSENGER HEALTH SCREENING

Enumerators stationed at Points of Entry conduct interviews with travellers and collect information about travellers' points of departures, intended destinations, vulnerabilities, reasons for travel and modes of transportation. Additional questions concerning the COVID-19 pandemic are asked to determine if travellers exhibit any symptoms of COVID-19; if they recently were in contact with individuals exhibiting symptoms of COVID-19 or might have died from it.

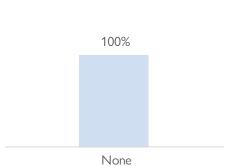
Furthermore, the assessments evaluate whether travellers sought medical care or took medication in the 24 hours preceding the interviews and verify whether they know whom to call in case of an emergency.

HAVE YOU SOUGHT ANY MEDICAL CARE IN ANY HEALTH FACILITY WITHIN THE LAST 14 DAYS? (FIG. 7) WHO HAS BEEN SICK IN THE LAST 14 DAYS? (FIG. 8)

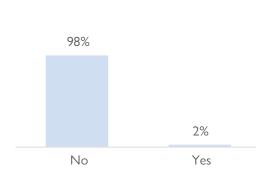
HAVE YOU COME IN CONTACT WITH ANYONE



HAVE YOU HAD ANY OF THESE SYMPTOMS (FEVER, COUGH) IN THE LAST 14 DAYS? (FIG. 9)



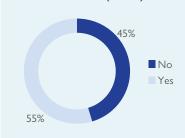
HAVE YOU TAKEN MEDICATION IN THE LAST 14 DAYS? (FIG. 10)



COVID-19 VACCINE

At the Points of Entry, additional questions were asked about vaccine awareness and the willingness to get vaccinated if vaccines were free and available. Results are shown in figures 11 to 14 below.

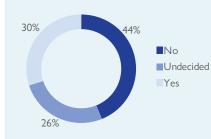
HAVE YOU HEARD OF THE **COVID-19 VACCINE? (FIG. 12)**



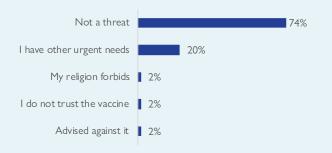
HOW DID YOU HEAR ABOUT THE VACCINE? (FIG. 13)



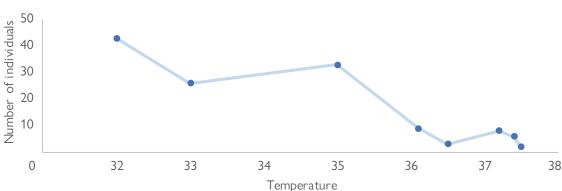
WILL YOU GET VACCINATED IF FREE AND AVAILABLE? (FIG. 14)



REASON FOR NOT WILLING TO GET VACCINATED? (FIG. 15)



TEMPERATURES TAKEN (FIG. 11)



"When quoting, paraphrasing, or in any other way using the information mentioned in this report, the source needs to be stated appropriately as follows: "Source: Displacement Tracking Matrix (DTM) of the International Organization for Migration (IOM), Nigeria Mission, MAY 2022."





