### CHAD EMERGENCY TRACKING TOOL (ETT)



Dashboard #86 Publication date : 26 November 2020

The objective of the Emergency Tracking Tool (ETT) is to collect information on large and sudden population movements. Information is collected through key informant interviews or direct observation. This dashboard provides information on movements which took place in two sites of Lac Province, on 24 November 2020.

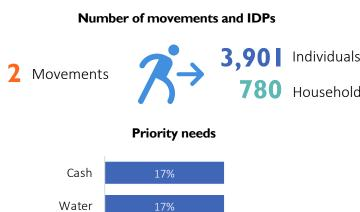
On 24 November 2020, following floods caused by rising water levels of Lake Chad, 780 households (3,901 individuals) fled their villages for the sites of Djourougafi and Ngolio located in the sous-préfecture of Liwa (Fouli département). These two displacement sites, created in August 2020, already hosted respectively 3,190 and 450 IDPs prior to their arrival.

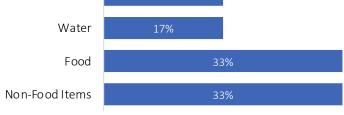
According to the authorities, more than 15,000 households are threatened by floods in at least 60 sites and villages, within the sous-préfectures of Baga-Sola, Ngouboua and Liwa.



METHODOLOGY: Data was collected through direct observation and phone interviews with key informants

#### **SUMMARY OF EVENTS**



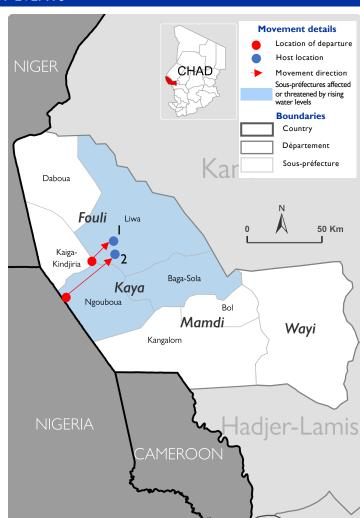


Origin and host sous-préfectures of IDPs

# 91% 100% ■ Liwa

## 9% Origin Host

### Movement details



This map is for illustration purposes only. The depiction and use of boundaries, geographic names and related data shown on maps and included in this report are not warranted to be error free nor do they imply judgment on the legal status of any territory, or any endorsement or acceptance of such boundaries by IOM.

#	Date of movement	Displaced population	Location of departure	Population category	Host sous- préfecture	Host location	Reason for movement	Means of transportation	Priority needs		
1	24/11/2020	709 households, 3,546 individuals	Barlkalam (Liwa)	IDPs	Liwa	Site of Djourougafi	Floods	On foot and by boat	Food	Non-Food Items	Cash
2	24/11/2020	71 households, 355 individuals	Yarom (Ngouboua)	IDPs	Liwa	Site of Ngolio	Floods	On foot and riding animals	Water	Food	Non-Food Items