

# Mobility Tracking Round 4

Village / Neighbourhood Assessment Catalogue


Western Equatoria II (Mvolo – Yambio)

November-December 2018









# Table of Contents

Ezo	. 1	Kozi	61	Mundri West	. 127
		Namibia	63	Amadi	
Bagidi	4	Woko	65	Angiya	127
Agiango	1	Landili		Hai Gabat	129
Bagidi	3	Bingo	67	Hai Zira	131
Baikpa	5	Dorolil	69		131
Diaagbe	7	Wele	71	Gulu	
Makoro	9		/ 1	Gori	133
Sikondo	11	Mambe	70	Gulu	135
Ezo Centre		Eyira	73	Kotobi	
Ezo Center	13	Lungbolo	75	MSF	137
Hai County	15	Mvelere	77	Melekia	139
High Nambio	17	Maridi		Mundri	
Madaro	19	Kirakpa	79	Hai Faki	141
Nakorope	21	Krakpa	81	Matara	143
Napere	23	Mabirindi	83	l'Ididi d	
Naandi		Maridi	85	Mvolo	. 145
	25	Mboroko	87	Bahr el Girindi	
Banduyuyo	25 27	Nagbaka	89	Bhar El Girirdi	145
Bariguna	29	Ngamunde		Doleki	147
Naandi Centre	29	Bongoma	91	Kata	149
Yangiri			93	Wowo	151
Diabi Two	31	Edii Boma			131
Dingba	33	Kuwaangu	95	Bogori	4.50
Makandi Site	35	Meke 3	97	Bori	153
Monju	37	Mundri East	99	Gika	155
Nakandi	39	Kediba		Mulufu	157
lbba	41	Kediba Centre	99	Dari	
Ibba Centre		Mirith Dudu	101	Dari	159
	4.4	Lakamadi		Guranya	161
Namarabia	41		103	Kiyo	163
Ngungua	43	Dari		Yere	165
Madebe		Lessi	105	Kokori	
Badack	45	Lozoh		Dulo Road	167
Naakuri	47	Central Boma	107	Kokori Center	169
Manikakara		Lui		Kombi	171
Manikakara	49	Biyokoriwa	109	Kullu	173
Rubu	51	Central Boma	111	Mukeri	175
	J 1	Delewa	113	Lessi	173
Nabanga	F 2	Mirimudud	115		477
Baamani	53	Witto		Dari	177
Gbuom (Iggi)	55		117	Kpelkire	179
Nabanga	57	Ghabat	117	Lessi	181
Maridi	59	Kasabere	119	Mvolo	
Когі		Mariba	121	Hai Matara	183
	59	Titibena	123	Kila	185
Debere	37	Witto Centre	125		

Mbadumo	187	Bangasu	
Mvolo	189	Bangasu Center	235
Yeri	101	Berezibo Malaranada	237
Dograng	191	Makpundu	239
Moyewe	193	Remenze Village	241
Mygronge	195	Ukuo	243
Yeri	197	Bazingua	
Nagero	199	Banzungua 1 Banzungua 2	245 247
Duma	100	Bodo	249
Duma	199	Gitikiri	251
Nagero		Naambingo	253
Hai Matar	201	Gangura	
Nakpatagura	203	Gangura	255
Nzara	205	Nagoro	257
	200	Nanguruza	259
Basukangbi	205	Nasoro	261
Basukangbi	205	Nasue	263
Nzara centre		Nawangu	265
Kapoeta	207	Yambio	
Yabua	209		267
Ringasi		Ikpiro Kuzee	269
Ringasi	211	Mokongo	271
Sakure		Nakuri Village	273
Sakure	213	Napere	275
Sangua	2.0	Saura	277
	215	Yambio Town	279
Sangua		Tarrioro Tovvii	2//
Tambura	217		
Kpangima			
Digimo	217		
Dingimo	219		
Мироі			
Mupoi Center	221		
Seneguse	223		
South Yubu	223		
Hai Gaididi	225		
	223		
Hai Matar	221		
Tambura	0.5		
Mangburu	229		
Nazereda	231		
Tambura Center	233		
Yambio	235		

# Bhar El Girirdi



NA



Location SSID: ssid\_SS1006\_0001

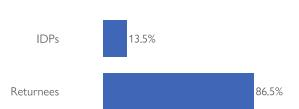
Postcode: SS100601

Accessibility: Accessible by car

Community Leader: Yes

Registration: Yes, paper-based

Who is being registered: Returnees only



No. IDPs: 146 Households: 26

Reason for displacement: Conflict

Origin of largest IDP group: Western Equatoria, Mvolo Origin of 2<sup>nd</sup> largest IDP group: Western Equatoria, Mvolo

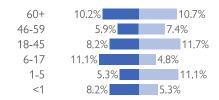


Female Male

<1 9.6% 6.8%</p>
No. returnees: 935

Households: 170

Reason for displacement: Conflict Origin of largest retunee group: Western Equatoria, Ibba





Mobility (IDPs)

Date of arrival of first IDP group: NA Date of arrival of last IDP group:

Have the IDPs been displaced previously?

No

Three main reasons preventing the majority of IDPs from returning:

Accessibility, Lack of food, Lack of safety

**Mobility (returnees)** 

Date of return of first returnee group: 2017-04-18

Date of return of last returnee group: 2018-06-20

Are there people displaced from this village / neighbourhood who have not returned yet? Yes

Special needs

No. pregnant women: 10 No. breastfeeding mothers: 8

Total number of individuals with special needs: 25

Special needs include pregnant and breastfeeding women, separated, orphaned and unaccompanied children, persons with mental or physical disabilities, persons with chronic diseases or serious medical conditions and old people without caregivers.

**Protection** 

Main security provider in the village / neighbourhood: Local Authorities

Health

Most common concern: Malaria Main provider: Government

Education

Type of facility: Temporary Learning Spaces

Availability of learning supplies: No Availability of teachers: Yes



# Bhar El Girirdi (ssid\_SS1006\_0001) Western Equatoria, Mvolo



Distance from main water source

# >20 min walking

Water fit for human drinking

No

People feel safe collecting water

Yes



% collapsed or in danger of shelters\*

# Unknown Not reported

Average occupants

# Unknown

Not reported

Market access (NFIs)

No



Conditions of most latrines

## Unknown

# Not reported

Evidence of open defecation

Yes

Hygiene promotion campaign

No



Access to food

## Yes onsite

Frequency of food assistance

## Unknown

# Not reported

Market access (food)

Yes



Separate male / female latrines

## Unknown

# Not reported

Toilets / bathrooms lock from inside

#### Unknown

## Not reported

Lighting around all toilets / bathrooms

Unknown

Not reported



Access to health facility

### Yes

Distance from health facility

On-site (>3 km)

Exclusion from health services

**IDPs Host Community** 



Security provided at location

#### Yes

Common conflict-related incidents

#### Unknown

# Not reported

Areas avoided by women / girls

No



Access to primary education

#### Yes

Distance to nearest education facility

<1 km

% children attending primary education

>75%

\*The share of collapsed and in danger of collapse shelters in the figure above refers to IDP/returnee shelters only.

#### **WASH**

Connections to functioning pipelines: No

Main water purification method: Filtering

Main water source for cooking / washing: Hand Pumps
Main water source for drinking: Hand Pumps

No. functioning boreholes: 1 Non-functioning: 1

Complaints about drinking water quality: Ye

Main problem with water: Long queue

Type of toilet: Open defecation No. garbage disposal points:

Main garbage disposal method: Burning Is solid waste a problem? Yes

## Shelter / NFIs

Main shelter type: Tukul

Shelter materials available in nature: Bamboo Shelter mat. available from local market: Bamboo

Three most needed NFIs:

Emergency shelter kits, Kitchen sets, Mosquito nets

#### Food

Groups struggling most with food access: Returnees
Main source of food: Cultivation/Sale of livestock

Reason for lack of market access: NA

# Doleki



NA



Location SSID: ssid\_SS1006\_0006

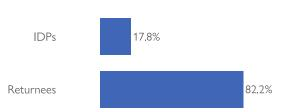
Postcode: SS100601

Accessibility: Accessible by car

Community Leader: Yes

Registration: Yes, paper-based

Who is being registered: Returnees only



No. IDPs: 107 Households: 19

Reason for displacement: Conflict

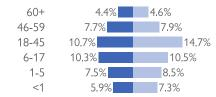
Origin of largest IDP group: Western Equatoria, Mvolo Origin of 2<sup>nd</sup> largest IDP group: Western Equatoria, Mvolo



Female Male

No. returnees: 495 Households: 90

Reason for displacement: Conflict Origin of largest retunee group: Western Equatoria, Ibba



Female Male Mobility (IDPs)

Date of arrival of first IDP group: NA Date of arrival of last IDP group:

Have the IDPs been displaced previously?

No

Three main reasons preventing the majority of IDPs from returning:

Lack of food, House damaged/destroyed, Lack of safety

**Mobility (returnees)** 

Date of return of first returnee group: 2017-05-01 Date of return of last returnee group: 2018-02-28

Are there people displaced from this village / neighbourhood who have not returned yet?

Yes

Special needs

No. pregnant women: 5 No. breastfeeding mothers: 4

Total number of individuals with special needs: 20

Special needs include pregnant and breastfeeding women, separated, orphaned and unaccompanied children, persons with mental or physical disabilities, persons with chronic diseases or serious medical conditions and old people without caregivers.

**Protection** 

Main security provider in the village / neighbourhood: Local Authorities

Health

Most common concern: Malaria Main provider: NGO/INGO

**Education** 

Type of facility: Temporary Learning Spaces

Availability of learning supplies: No Availability of teachers: Yes



# Doleki (ssid\_SS1006\_0006) Western Equatoria, Mvolo



Distance from main water source

# >20 min walking

Water fit for human drinking

# Unknown

Not reported

People feel safe collecting water

Yes



% collapsed or in danger of shelters\*

# Unknown Not reported

Average occupants

# Unknown

Not reported

Market access (NFIs)

### Unknown

Not reported



Conditions of most latrines

#### No toilet

Evidence of open defecation

#### Yes

Hygiene promotion campaign

No



Access to food

## Yes onsite

Frequency of food assistance

# Unknown

Not reported

Market access (food)

No



Separate male / female latrines

#### No

Toilets / bathrooms lock from inside

#### No

Lighting around all toilets / bathrooms

No



Access to health facility

## Yes

Distance from health facility

# Off-site (<3 km)

Exclusion from health services

**IDPs Host Community** 



Security provided at location

#### Yes

Common conflict-related incidents

# Unknown

## Not reported

Areas avoided by women / girls

No



Access to primary education

#### Yes

Distance to nearest education facility

#### >10 km

% children attending primary education

>75%

\*The share of collapsed and in danger of collapse shelters in the figure above refers to IDP/returnee shelters only.

#### **WASH**

Connections to functioning pipelines: No

Main water purification method: Boiling

Main water source for cooking / washing: Hand Pumps
Main water source for drinking: Hand Pumps

No. functioning boreholes: 1 Non-functioning: 0

Complaints about drinking water quality: Yes

Main problem with water: Too far

Type of toilet: Latrines No. garbage disposal points:

Main garbage disposal method: Burning Is solid waste a problem? Yes

## Shelter / NFIs

Main shelter type: Tukul

Shelter materials available in nature: Bamboo Shelter mat. available from local market: Bamboo

Three most needed NFIs:

Mosquito nets

### Food

Groups struggling most with food access: Returnees

Main source of food: Cultivation/Sale of livestock

Reason for lack of market access: Far from the village/neighbourhood

# Kata



NA



Location SSID: ssid SS1006 0012

Postcode: SS100601

Accessibility: Accessible by car

Community Leader: Yes

Registration: Yes, paper-based

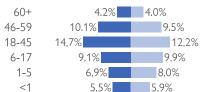
Who is being registered: IDPs and returnees



No. IDPs: 525 Households: 95

Reason for displacement: Conflict

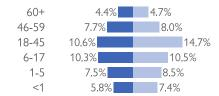
Origin of largest IDP group: Western Equatoria, Mvolo Origin of 2<sup>nd</sup> largest IDP group: Western Equatoria, Mvolo



Female Male

No. returnees: 639 Households: 116

Reason for displacement: Conflict Origin of largest retunee group: Western Equatoria, Nzara



Female Male

Mobility (IDPs)

Date of arrival of first IDP group: Date of arrival of last IDP group:

Have the IDPs been displaced previously? No

Three main reasons preventing the majority of IDPs from returning:

Lack of food, House damaged/destroyed, Lack of safety

Mobility (returnees)

Date of return of first returnee group: 2017-01-10 Date of return of last returnee group: 2018-02-20

Are there people displaced from this village / neighbourhood who have not returned yet? Yes

Special needs

No. pregnant women: No. breastfeeding mothers:

Total number of individuals with special needs: 24

Special needs include pregnant and breastfeeding women, separated, orphaned and unaccompanied children, persons with mental or physical disabilities, persons with chronic diseases or serious medical conditions and old people without caregivers.

**Protection** 

Main security provider in the village / neighbourhood: Local Authorities

Health

Most common concern: Malaria Main provider: NGO/INGO

Education

Temporary Learning Spaces Type of facility:

Availability of learning supplies: No Availability of teachers: Yes



# Kata (ssid\_SS1006\_0012) Western Equatoria, Mvolo



Distance from main water source

>20 min walking

Water fit for human drinking

No

People feel safe collecting water

Yes



% collapsed or in danger of shelters\*

Unknown Not reported

Average occupants

Unknown

Not reported

Market access (NFIs)

Unknown

Not reported

S

Conditions of most latrines

Unknown

Not reported

Evidence of open defecation

Yes

Hygiene promotion campaign

Access to food

No

Yes onsite

Unknown

Not reported

Yes

Frequency of food assistance

Market access (food)



Access to health facility

Yes

Separate male / female latrines

Unknown

Not reported

Toilets / bathrooms lock from inside

Unknown

Not reported

Unknown

Not reported

Lighting around all toilets / bathrooms

Distance from health facility

Mobile clinic / HEW

Exclusion from health services

**IDPs Host Community** 

4

Security provided at location

Yes

Common conflict-related incidents

Unknown

Not reported

Areas avoided by women / girls

No



Access to primary education

Yes

Distance to nearest education facility

<1 km

% children attending primary education

>75%

\*The share of collapsed and in danger of collapse shelters in the figure above refers to IDP/returnee shelters only.

#### **WASH**

Connections to functioning pipelines: Unknown
Main water purification method: Filtering
Main water source for cooking / washing: Hand Pumps
Main water source for drinking: Hand Pumps

No. functioning boreholes: 1 Non-functioning: 0

Complaints about drinking water quality: Ye

Main problem with water: Long queue

Type of toilet: Open defecation No. garbage disposal points:

Main garbage disposal method: Burning Is solid waste a problem? Yes

## Shelter / NFIs

Main shelter type: Tukul

Shelter materials available in nature: Bamboo Shelter mat. available from local market: Bamboo

Three most needed NFIs:

Emergency shelter kits, Kitchen sets, Mosquito nets

Food

Groups struggling most with food access: Returnees

Main source of food: Cultivation/Sale of livestock

Reason for lack of market access: NA

# Wowo



NA



Location SSID: ssid\_SS1006\_0026

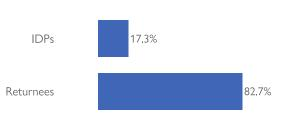
Postcode: SS100601

Accessibility: Accessible by car

Community Leader: Yes

Registration: Yes, paper-based

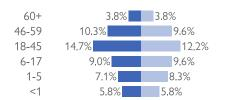
Who is being registered: Returnees only



No. IDPs: 156 Households: 28

Reason for displacement: Conflict

Origin of largest IDP group: Western Equatoria, Mvolo Origin of 2<sup>nd</sup> largest IDP group: Western Equatoria, Mvolo



Female Male

No. returnees: 747 Households: 135

Reason for displacement: Conflict Origin of largest retunee group: Western Equatoria, Nagero

60+	6.0%	10.6%
46-59	8.0%	8.6%
18-45	7.4%	9.2%
6-17	9.9%	8.0%
1-5	7.8%	9.5%
<1	4.3%	10.7%

Female Male Mobility (IDPs)

Date of arrival of first IDP group: NA Date of arrival of last IDP group:

Have the IDPs been displaced previously? No

Three main reasons preventing the majority of IDPs from returning:

Lack of food, House damaged/destroyed, Lack of safety

**Mobility (returnees)** 

Date of return of first returnee group: NA Date of return of last returnee group: NA

Are there people displaced from this village / neighbourhood who have not returned yet?

Special needs

No. pregnant women: 25 No. breastfeeding mothers: 40

Total number of individuals with special needs: 179

Special needs include pregnant and breastfeeding women, separated, orphaned and unaccompanied children, persons with mental or physical disabilities, persons with chronic diseases or serious medical conditions and old people without caregivers.

**Protection** 

Main security provider in the village / neighbourhood: Local Authorities

Health

Most common concern: Malaria Main provider: Government

**Education** 

Type of facility: Formal Primary Education

Availability of learning supplies: Yes Availability of teachers: Yes



# Wowo (ssid\_SS1006\_0026) Western Equatoria, Mvolo



Distance from main water source

# <20 min walking

Water fit for human drinking

No

People feel safe collecting water

Yes



% collapsed or in danger of shelters\*

# Unknown Not reported

Average occupants

Unknown

Not reported

Market access (NFIs)

No



Conditions of most latrines

# Unknown

# Not reported

Evidence of open defecation

Yes

Hygiene promotion campaign

Access to food

No

Yes onsite

Unknown

Not reported

No

Frequency of food assistance

Market access (food)



Separate male / female latrines

### Unknown

## Not reported

Toilets / bathrooms lock from inside

#### Unknown

#### Not reported

Lighting around all toilets / bathrooms

Unknown

Not reported



Access to health facility

### Yes

Distance from health facility

On-site (>3 km)

Exclusion from health services

**IDPs Host Community** 



Security provided at location

#### Yes

Common conflict-related incidents

#### Unknown

### Not reported

Areas avoided by women / girls

No



Access to primary education

#### Yes

Distance to nearest education facility

<1 km

% children attending primary education

>75%

\*The share of collapsed and in danger of collapse shelters in the figure above refers to IDP/returnee shelters only.

#### **WASH**

Connections to functioning pipelines: No

Main water purification method: Filtering

Main water source for cooking / washing: Hand Pumps
Main water source for drinking: Hand Pumps

No. functioning boreholes: 2 Non-functioning: 0

Complaints about drinking water quality: Yes

Main problem with water: Long queue

Type of toilet: Open defecation No. garbage disposal points: (

Main garbage disposal method: Burning Is solid waste a problem? Yes

## Shelter / NFIs

Main shelter type: Tukul

Shelter materials available in nature: Bamboo Shelter mat. available from local market: Bamboo

Three most needed NFIs:

Emergency shelter kits, Kitchen sets, Mosquito nets

## Food

Groups struggling most with food access: Returnees

Main source of food: Cultivation/Sale of livestock

Reason for lack of market access: Due to Conflict

# Bori





Location SSID: ssid\_SS1006\_0002

Postcode: SS100602 IDPs 0%

Accessibility: Accessible by other means of transport

Community Leader: Yes Returnees 100%

Registration: Yes, paper-based

Who is being registered: IDPs, returnees and host community

# No. IDPs: 0 Households: 0

Reason for displacement: NA Origin of largest IDP group:

NA, NA

Origin of 2<sup>nd</sup> largest IDP group:

NA, NA

# Mobility (IDPs)

Date of arrival of first IDP group: NA Date of arrival of last IDP group: NA

Have the IDPs been displaced previously? No

Three main reasons preventing the majority of IDPs from returning:

Accessibility, Lack of food, House damaged/destroyed

# Mobility (returnees)

Date of return of first returnee group: 2017-12-14 Date of return of last returnee group: 2018-08-03

Are there people displaced from this village / neighbourhood who have not returned yet? Yes

# Special needs

No. pregnant women: 29 No. breastfeeding mothers: 31

Total number of individuals with special needs: 63

Special needs include pregnant and breastfeeding women, separated, orphaned and unaccompanied children, persons with mental or physical disabilities, persons with chronic diseases or serious medical conditions and old people without caregivers.

#### **Protection**

Main security provider in the village / neighbourhood: Community Leaders

#### Health

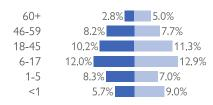
Most common concern: Malaria Main provider: Government

#### **Education**

Type of facility: Formal Primary Education

Availability of learning supplies: No Availability of teachers: Yes

# No. returnees: 758 Households: 156







# Bori (ssid\_SS1006\_0002) Western Equatoria, Mvolo



Distance from main water source

# <20 min walking

Water fit for human drinking

Yes

People feel safe collecting water

Yes



% collapsed or in danger of shelters\*

0-10%

Average occupants

1-4

Market access (NFIs)

Yes



Conditions of most latrines

# Unknown

Not reported

Evidence of open defecation

Yes

Hygiene promotion campaign

Access to food

No

Yes onsite

Unknown

Not reported

Yes

Frequency of food assistance

Market access (food)



Separate male / female latrines

Unknown

Not reported

Toilets / bathrooms lock from inside

Unknown

Not reported

Unknown

Lighting around all toilets / bathrooms

Access to health facility

Yes

Distance from health facility

On-site (<3 km)

Exclusion from health services

None



Security provided at location

Yes

Common conflict-related incidents

Yes

Areas avoided by women / girls

No



Access to primary education

Yes

Distance to nearest education facility

1-2 km

% children attending primary education

25-50%

\*The share of collapsed and in danger of collapse shelters in the figure above refers to IDP/returnee shelters only.

#### **WASH**

Connections to functioning pipelines: No

Main water purification method: Unknown

Main water source for cooking / washing: Hand Pumps
Main water source for drinking: Hand Pumps

No. functioning boreholes: 3 Non-functioning: 2

Complaints about drinking water quality: Ye

Main problem with water: Insufficient amount

Type of toilet: Open defecation No. garbage disposal points:

Main garbage disposal method: Burning Is solid waste a problem? Yes

### Shelter / NFIs

Main shelter type: Tukul

Shelter materials available in nature: Poles, Rope, Grass Shelter mat. available from local market: Poles, Rope, Grass

Three most needed NFIs:

Emergency shelter kits, Hygiene kits, Mosquito nets

#### Food

Groups struggling most with food access:

IDPs, Host, community

Main source of food: Cultivation/Sale of livestock

Reason for lack of market access: N

154

# Gika



2013-05-09



Location SSID: ssid SS1006 0009

Postcode: SS100602

Accessibility: Accessible by other means of transport

Mobility (IDPs)

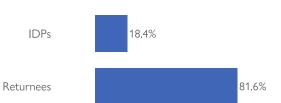
Community Leader: Yes

Registration: Yes, paper-based

Who is being registered: IDPs, returnees and host community

Date of arrival of first IDP group:

Have the IDPs been displaced previously?



Date of return of last returnee group: 2018-11-03

29

Yes

Date of arrival of last IDP group:

No. breastfeeding mothers:

No. IDPs: 112 Households: 20

Reason for displacement: Conflict

Origin of largest IDP group: Western Equatoria, Mvolo Origin of 2<sup>nd</sup> largest IDP group:

NA. NA



Female Male

# Special needs

No. pregnant women: 20

Mobility (returnees)

2018-12-14

Are there people displaced from this village / neighbourhood who have not returned yet?

Total number of individuals with special needs: 59

Date of return of first returnee group: 2018-03-09

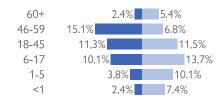
Three main reasons preventing the majority of IDPs from returning:

Lack of food, House damaged/destroyed, Lack of safety

Special needs include pregnant and breastfeeding women, separated, orphaned and unaccompanied children, persons with mental or physical disabilities, persons with chronic diseases or serious medical conditions and old people without caregivers.

# No. returnees: 497 Households: 90

Reason for displacement: Conflict Origin of largest retunee group: Western Equatoria, Mundri West





## **Protection**

Main security provider in the village / neighbourhood: Community Leaders

### Health

Most common concern: Malaria Main provider: Government

# Education

Type of facility: Formal Primary Education

Availability of learning supplies: No Availability of teachers: Yes



# Gika (ssid\_SS1006\_0009) Western Equatoria, Mvolo



Distance from main water source

# <20 min walking

Water fit for human drinking

Yes

People feel safe collecting water

Yes



% collapsed or in danger of shelters\*

# Unknown Not reported

Average occupants

Unknown Not reported

Market access (NFIs)

No



Conditions of most latrines

# Unknown

Not reported

Evidence of open defecation

Yes

Hygiene promotion campaign

Yes



Access to food

## Yes onsite

Frequency of food assistance

Unknown

Not reported

Market access (food)

No



Separate male / female latrines

## Unknown

# Not reported

Toilets / bathrooms lock from inside

#### Unknown

## Not reported

Lighting around all toilets / bathrooms

Unknown

Not reported



Access to health facility

### Yes

Distance from health facility

On-site (>3 km)

Exclusion from health services

None



Security provided at location

#### Yes

Common conflict-related incidents

#### Yes

Areas avoided by women / girls

No



Access to primary education

#### Yes

Distance to nearest education facility

1-2 km

% children attending primary education

<25%

\*The share of collapsed and in danger of collapse shelters in the figure above refers to IDP/returnee shelters only.

#### **WASH**

Connections to functioning pipelines: No

Main water purification method: None

Main water source for cooking / washing: Hand Pumps
Main water source for drinking: Hand Pumps

No. functioning boreholes: 3 Non-functioning: 0

Complaints about drinking water quality: Ye

Main problem with water: Insufficient amount

Type of toilet: Open defecation No. garbage disposal points:

Main garbage disposal method: Burning Is solid waste a problem? Yes

#### Shelter / NFIs

Main shelter type: Tukul

Shelter materials available in nature: Poles, Rope, Grass

Shelter mat. available from local market: Poles, Bamboo, Rope, Grass

Three most needed NFIs:

Kitchen sets, Hygiene kits, Mosquito nets

### Food

Groups struggling most with food access:

IDPs, Returnees, Host, community

Main source of food: Cultivation/Sale of livestock

Reason for lack of market access: Far from the village/neighbourhood

# Mulufu





Location SSID: ssid\_SS1006\_0023

Postcode: SS100602 **IDPs** 0%

Accessibility: Accessible by other means of transport

Community Leader: Yes 100% Returnees

Registration: Yes, paper-based

Who is being registered: IDPs, returnees and host community

# No. IDPs: 0 Households: 0

Reason for displacement: NA Origin of largest IDP group:

NA. NA

Origin of 2<sup>nd</sup> largest IDP group:

NA. NA

# Mobility (IDPs)

Date of arrival of first IDP group: Date of arrival of last IDP group: NA

Have the IDPs been displaced previously? No

Three main reasons preventing the majority of IDPs from returning:

Accessibility, Lack of food, House damaged/destroyed

# Mobility (returnees)

Date of return of first returnee group: 2017-08-19 Date of return of last returnee group: 2018-01-22

Are there people displaced from this village / neighbourhood who have not returned yet? Yes

# Special needs

No. pregnant women: 21 No. breastfeeding mothers: 19

Total number of individuals with special needs: 43

Special needs include pregnant and breastfeeding women, separated, orphaned and unaccompanied children, persons with mental or physical disabilities, persons with chronic diseases or serious medical conditions and old people without caregivers.

#### **Protection**

Main security provider in the village / neighbourhood: Self Organized

#### Health

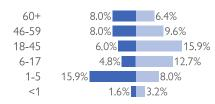
Most common concern: Malaria Main provider: NGO/INGO

#### Education

Type of facility: Formal Primary Education

Availability of learning supplies: No Availability of teachers: No

# No. returnees: 565 Households: 105







# Mulufu (ssid\_SS1006\_0023) Western Equatoria, Mvolo



Distance from main water source

# <20 min walking

Water fit for human drinking

Yes

People feel safe collecting water

Yes



% collapsed or in danger of shelters\*

0-10%

Average occupants

1-4

Market access (NFIs)

Yes



Conditions of most latrines

# Unknown

Not reported

Evidence of open defecation

Yes

Hygiene promotion campaign

Yes



Access to food

## Yes offsite

Frequency of food assistance

# Unknown

Not reported

Market access (food)

Yes



Separate male / female latrines

### Unknown

## Not reported

Toilets / bathrooms lock from inside

#### Unknown

#### Not reported

Lighting around all toilets / bathrooms

Unknown

Not reported



Access to health facility

### Yes

Distance from health facility

Off-site (<3 km)

Exclusion from health services

None



Security provided at location

#### Yes

Common conflict-related incidents

#### Yes

Areas avoided by women / girls

No



Access to primary education

#### Yes

Distance to nearest education facility

1-2 km

% children attending primary education

<25%

\*The share of collapsed and in danger of collapse shelters in the figure above refers to IDP/returnee shelters only.

#### **WASH**

Connections to functioning pipelines: No

Main water purification method: Unknown

Main water source for cooking / washing: Hand Pumps
Main water source for drinking: Hand Pumps

No. functioning boreholes: 1 Non-functioning: 1

Complaints about drinking water quality: Ye

Main problem with water: Insufficient amount

Type of toilet: Open defecation No. garbage disposal points:

Main garbage disposal method: Burning Is solid waste a problem? Yes

### Shelter / NFIs

Main shelter type: Tukul

Shelter materials available in nature: Poles, Bamboo, Rope, Grass

Shelter mat. available from local market:

: Poles, Bamboo, Rope, Grass

Three most needed NFIs:

Bedding sets, Hygiene kits, Mosquito nets

### Food

Groups struggling most with food access:

IDPs, Returnees, Host, community

Main source of food: Cultivation/Sale of livestock

Reason for lack of market access: NA

# Dari





Location SSID: ssid\_SS1006\_0003

Postcode: SS100603 IDPs 0%

Accessibility: Accessible by other means of transport

Community Leader: Yes Returnees 100%

Registration: Yes, paper-based

Who is being registered: Returnees only

# No. IDPs: 0 Households: 0

Reason for displacement: NA Origin of largest IDP group:

NA, NA

Origin of 2<sup>nd</sup> largest IDP group:

NA, NA

# Mobility (IDPs)

Date of arrival of first IDP group: NA Date of arrival of last IDP group: NA

Have the IDPs been displaced previously? No

Three main reasons preventing the majority of IDPs from returning:

Lack of food, House damaged/destroyed, Lack of safety

# Mobility (returnees)

Date of return of first returnee group: 2017-08-14 Date of return of last returnee group: 2018-05-19

Are there people displaced from this village / neighbourhood who have not returned yet?

Yes

# Special needs

No. pregnant women: 11 No. breastfeeding mothers: 19

Total number of individuals with special needs: 35

Special needs include pregnant and breastfeeding women, separated, orphaned and unaccompanied children, persons with mental or physical disabilities, persons with chronic diseases or serious medical conditions and old people without caregivers.

### **Protection**

Main security provider in the village / neighbourhood: Self Organized

#### Health

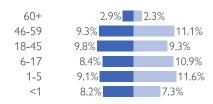
Most common concern: Malaria Main provider: Government

#### Education

Type of facility: Formal Primary Education

Availability of learning supplies: No Availability of teachers: Yes

# No. returnees: 561 Households: 115







# Dari (ssid\_SS1006\_0003) Western Equatoria, Mvolo



Distance from main water source

# <20 min walking

Water fit for human drinking

Yes

People feel safe collecting water

Yes



% collapsed or in danger of shelters\*

# Unknown Not reported

Average occupants

# Unknown

Not reported

Market access (NFIs)

No



Conditions of most latrines

# Unknown

**Not reported**Evidence of open defecation

Yes

Hygiene promotion campaign

Yes



Access to food

### Yes onsite

Frequency of food assistance

#### Once a month

Market access (food)

Yes



Separate male / female latrines

# Unknown

Not reported

Toilets / bathrooms lock from inside

#### Unknown

Not reported

Lighting around all toilets / bathrooms

Unknown

Not reported



Access to health facility

## Yes

Distance from health facility

# Off-site (>3 km)

Exclusion from health services

None



Security provided at location

#### Yes

Common conflict-related incidents

No

Areas avoided by women / girls

No



Access to primary education

#### Yes

Distance to nearest education facility

1-2 km

% children attending primary education

<25%

\*The share of collapsed and in danger of collapse shelters in the figure above refers to IDP/returnee shelters only.

#### **WASH**

Connections to functioning pipelines: No

Main water purification method: None

Main water source for cooking / washing: Hand Pumps
Main water source for drinking: Hand Pumps

No. functioning boreholes: 1 Non-functioning: 0

Complaints about drinking water quality: Yes

Main problem with water: Insufficient amount

Type of toilet: Open defecation No. garbage disposal points:

Main garbage disposal method: Burning Is solid waste a problem? Yes

## Shelter / NFIs

Main shelter type: Tukul

Shelter materials available in nature: Poles, Rope, Grass Shelter mat. available from local market: Poles, Rope, Grass

Three most needed NFIs:

Kitchen sets, Hygiene kits, Mosquito nets

### Food

Groups struggling most with food access:

IDPs, Returnees, Host, community

Main source of food: Food assistance

Reason for lack of market access:

# Guranya

IOM DISPLACEMENT TRACKING MATRIX SOUTH SUDAN



Location SSID: ssid\_SS1006\_0010

Postcode: SS100603 IDPs 0%

Accessibility: Accessible by other means of transport

Community Leader: Yes Returnees 100%

Registration: Yes, paper-based

Who is being registered: Returnees only

No. IDPs: 0 Households: 0

Reason for displacement: NA

Origin of largest IDP group:

NA, NA

Origin of 2<sup>nd</sup> largest IDP group:

NA, NA

# Mobility (IDPs)

Date of arrival of first IDP group: NA Date of arrival of last IDP group: NA

Have the IDPs been displaced previously? No

Three main reasons preventing the majority of IDPs from returning:

Lack of food, House damaged/destroyed, Lack of safety

# **Mobility (returnees)**

Date of return of first returnee group: 2017-04-13 Date of return of last returnee group: 2018-05-24

Are there people displaced from this village / neighbourhood who have not returned yet?

Yes

Special needs

No. pregnant women: 19 No. breastfeeding mothers: 21

Total number of individuals with special needs: 45

Special needs include pregnant and breastfeeding women, separated, orphaned and unaccompanied children, persons with mental or physical disabilities, persons with chronic diseases or serious medical conditions and old people without caregivers.

**Protection** 

Main security provider in the village / neighbourhood: Self Organized

Health

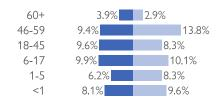
Most common concern: Malaria Main provider: Government

Education

Type of facility: Formal Primary Education

Availability of learning supplies: No Availability of teachers: Yes

# No. returnees: 385 Households: 77







# Guranya (ssid\_SS1006\_0010) Western Equatoria, Mvolo



Distance from main water source

# <20 min walking

Water fit for human drinking

Yes

People feel safe collecting water

Yes



% collapsed or in danger of shelters\*

# Unknown Not reported

Average occupants

# Unknown

Not reported

Market access (NFIs)

No



Conditions of most latrines

# Unknown

Not reported

Evidence of open defecation

Yes

Hygiene promotion campaign

No



Access to food

## Yes onsite

Frequency of food assistance

Once a month

Market access (food)

No



Separate male / female latrines

## Unknown

# Not reported

Toilets / bathrooms lock from inside

#### Unknown

#### Not reported

Lighting around all toilets / bathrooms

Unknown

Not reported



Access to health facility

### Yes

Distance from health facility

Off-site (>3 km)

Exclusion from health services

None



Security provided at location

#### Yes

Common conflict-related incidents

#### Unknown

### Not reported

Areas avoided by women / girls

No



Access to primary education

#### Yes

Distance to nearest education facility

<1 km

% children attending primary education

<25%

\*The share of collapsed and in danger of collapse shelters in the figure above refers to IDP/returnee shelters only.

#### **WASH**

Connections to functioning pipelines: No

Main water purification method: None

Main water source for cooking / washing: Hand Pumps
Main water source for drinking: Hand Pumps

No. functioning boreholes: 1 Non-functioning: 0

Complaints about drinking water quality: Yes

Main problem with water: Insufficient amount

Type of toilet: Open defecation No. garbage disposal points:

Main garbage disposal method: Burning Is solid waste a problem? Yes

#### Shelter / NFIs

Main shelter type: Tukul

Shelter materials available in nature: Poles, Rope, Grass Shelter mat. available from local market: Poles, Rope, Grass

Three most needed NFIs:

Kitchen sets, Hygiene kits, Mosquito nets

### Food

Groups struggling most with food access:

Returnees, Host, community

Main source of food: Food assistance

Reason for lack of market access: Far from the village/neighbourhood

# Kiyo





Location SSID: ssid\_SS1006\_0014

Postcode: SS100603 **IDPs** 0%

Accessibility: Accessible by foot

Community Leader: Yes 100% Returnees

Registration: Yes, paper-based

Who is being registered: Returnees only

No. IDPs: 0 Households: 0

Reason for displacement: NA

Origin of largest IDP group:

NA. NA

Origin of 2<sup>nd</sup> largest IDP group:

NA. NA

# Mobility (IDPs)

Date of arrival of first IDP group: Date of arrival of last IDP group: NA

Have the IDPs been displaced previously? No

Three main reasons preventing the majority of IDPs from returning:

No livelihood

# Mobility (returnees)

Date of return of first returnee group: 2018-05-07 Date of return of last returnee group: 2018-10-05

Are there people displaced from this village / neighbourhood who have not returned yet? Yes

Special needs

No. pregnant women: 11 No. breastfeeding mothers: 21

Total number of individuals with special needs: 38

Special needs include pregnant and breastfeeding women, separated, orphaned and unaccompanied children, persons with mental or physical disabilities, persons with chronic diseases or serious medical conditions and old people without caregivers.

**Protection** 

Main security provider in the village / neighbourhood: Self Organized

Health

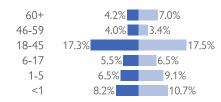
Most common concern: Malaria Main provider: Government

Education

Type of facility: Formal Primary Education

Availability of learning supplies: No Availability of teachers: Yes

# No. returnees: 525 Households: 105







# Kiyo (ssid\_SS1006\_0014) Western Equatoria, Mvolo



Distance from main water source

# <20 min walking

Water fit for human drinking

Yes

People feel safe collecting water

Yes



% collapsed or in danger of shelters\*

# Unknown Not reported

Average occupants

# Unknown

Not reported

Market access (NFIs)

No



Conditions of most latrines

# Unknown

Not reported

Evidence of open defecation

Yes

Hygiene promotion campaign

Access to food

No

Yes onsite

Unknown

Not reported

Yes

Frequency of food assistance

Market access (food)



Access to health facility

### Yes

Separate male / female latrines

Unknown

Not reported

Toilets / bathrooms lock from inside

Unknown

Not reported

Unknown

Not reported

Lighting around all toilets / bathrooms

Distance from health facility

Off-site (>3 km)

Exclusion from health services

None



Security provided at location

#### Yes

Common conflict-related incidents

## Unknown

## Not reported

Areas avoided by women / girls

No



Access to primary education

#### Yes

Distance to nearest education facility

<1 km

% children attending primary education

<25%

\*The share of collapsed and in danger of collapse shelters in the figure above refers to IDP/returnee shelters only.

#### **WASH**

Connections to functioning pipelines: No

Main water purification method: None

Main water source for cooking / washing: Hand Pumps
Main water source for drinking: Hand Pumps

No. functioning boreholes: 1 Non-functioning: 0

Complaints about drinking water quality: Ye

Main problem with water: Insufficient amount

Type of toilet: Open defecation No. garbage disposal points:

Main garbage disposal method: Burning Is solid waste a problem? Yes

## Shelter / NFIs

Main shelter type: Tukul

Shelter materials available in nature: Poles, Rope, Grass Shelter mat. available from local market: Poles, Rope, Grass

Three most needed NFIs:

Kitchen sets, Hygiene kits, Mosquito nets

#### Food

Groups struggling most with food access:

IDPs, Returnees, Host, community

Main source of food: Cultivation/Sale of livestock

Reason for lack of market access: NA

# Yere





Location SSID: ssid\_SS1006\_0027

Postcode: SS100603 IDPs 0%

Accessibility: Accessible by other means of transport

Community Leader: Yes Returnees 100%

Registration: Yes, paper-based

Who is being registered: Returnees only

# No. IDPs: 0 Households: 0

Reason for displacement: NA Origin of largest IDP group:

NA, NA

Origin of 2<sup>nd</sup> largest IDP group:

NA, NA

# Mobility (IDPs)

Date of arrival of first IDP group: NA Date of arrival of last IDP group: NA

Have the IDPs been displaced previously? No

Three main reasons preventing the majority of IDPs from returning:

Lack of food, House damaged/destroyed, Lack of safety

# Mobility (returnees)

Date of return of first returnee group: 2017-11-14 Date of return of last returnee group: 2018-08-20

Are there people displaced from this village / neighbourhood who have not returned yet?

Yes

# Special needs

No. pregnant women: 21 No. breastfeeding mothers: 36

Total number of individuals with special needs: 67

Special needs include pregnant and breastfeeding women, separated, orphaned and unaccompanied children, persons with mental or physical disabilities, persons with chronic diseases or serious medical conditions and old people without caregivers.

### **Protection**

Main security provider in the village / neighbourhood: Community Leaders

#### Health

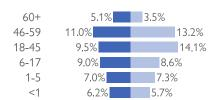
Most common concern: Malaria Main provider: Government

#### **Education**

Type of facility: Formal Primary Education

Availability of learning supplies: No Availability of teachers: Yes

# No. returnees: 455 Households: 91







# Yere (ssid\_SS1006\_0027) Western Equatoria, Mvolo



Distance from main water source

# <20 min walking

Water fit for human drinking

No

People feel safe collecting water

Yes



% collapsed or in danger of shelters\*

# Unknown Not reported

Average occupants

# Unknown

Not reported

Market access (NFIs)

No



Conditions of most latrines

# Unknown

Not reported

Evidence of open defecation

Yes

Hygiene promotion campaign

No



Access to food

## Yes onsite

Frequency of food assistance

#### Once a month

Market access (food)

Yes



Separate male / female latrines

# Unknown

Not reported
Toilets / bathrooms lock from inside

### Unknown

Not reported

Lighting around all toilets / bathrooms

Unknown

Not reported



Access to health facility

## Yes

Distance from health facility

# Off-site (>3 km)

Exclusion from health services

None



Security provided at location

#### Yes

Common conflict-related incidents

#### Unknown

## Not reported

Areas avoided by women / girls

No



Access to primary education

#### Yes

Distance to nearest education facility

<1 km

% children attending primary education

<25%

\*The share of collapsed and in danger of collapse shelters in the figure above refers to IDP/returnee shelters only.

#### **WASH**

Connections to functioning pipelines: No
Main water purification method: None
Main water source for cooking / washing: Lake/river
Main water source for drinking: Lake/river

No. functioning boreholes: 2 Non-functioning: 1

Complaints about drinking water quality: Yes

Main problem with water: Suspended Solids

Type of toilet: Open defecation No. garbage disposal points:

Main garbage disposal method: Burning Is solid waste a problem? Yes

Shelter / NFIs

Main shelter type: Tukul

Shelter materials available in nature: Poles, Rope, Grass Shelter mat. available from local market: Poles, Rope, Grass

Three most needed NFIs:

Kitchen sets, Hygiene kits, Mosquito nets

Food

Groups struggling most with food access:

Returnees, Host, community

Main source of food: Food assistance

Reason for lack of market access: N

# **Dulo Road**





Location SSID: ssid\_SS1006\_0008

Postcode: SS100604 IDPs 0%

Accessibility: Accessible by car

Community Leader: Yes Returnees 100%

Registration: Yes, paper-based

Who is being registered: Returnees only

No. IDPs: 0 Households: 0

Reason for displacement: NA

Origin of largest IDP group:

NA, NA

Origin of  $2^{nd}$  largest IDP group:

NA, NA

# Mobility (IDPs)

Date of arrival of first IDP group: NA Date of arrival of last IDP group: NA

Have the IDPs been displaced previously? No

Three main reasons preventing the majority of IDPs from returning:

Accessibility, Lack of food, Lack of safety

# Mobility (returnees)

Date of return of first returnee group: 2018-03-12 Date of return of last returnee group: 2018-10-20

Are there people displaced from this village / neighbourhood who have not returned yet?

Yes

Special needs

No. pregnant women: 10 No. breastfeeding mothers: 12

Total number of individuals with special needs: 32

Special needs include pregnant and breastfeeding women, separated, orphaned and unaccompanied children, persons with mental or physical disabilities, persons with chronic diseases or serious medical conditions and old people without caregivers.

**Protection** 

Main security provider in the village / neighbourhood: Local Authorities

Health

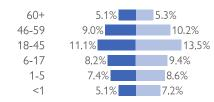
Most common concern: Malaria Main provider: NGO/INGO

Education

Type of facility: Temporary Learning Spaces

Availability of learning supplies: No Availability of teachers: Yes

# No. returnees: 512 Households: 93







# Dulo Road (ssid\_SS1006\_0008) Western Equatoria, Mvolo



Distance from main water source

>20 min walking

Water fit for human drinking

No

People feel safe collecting water

Yes



% collapsed or in danger of shelters\*

Unknown Not reported

Average occupants

Unknown Not reported

Market access (NFIs)

Yes



Conditions of most latrines

Unknown

Not reported

Evidence of open defecation

Yes

Hygiene promotion campaign

No



Access to food

Yes onsite

Frequency of food assistance

Unknown

Not reported

Market access (food)

Yes



Separate male / female latrines

Unknown

Not reported
Toilets / bathrooms lock from inside

Unknown

Not reported

Lighting around all toilets / bathrooms

Unknown

Not reported



Access to health facility

Yes

Distance from health facility

Mobile clinic / HEW

Exclusion from health services

**Host Community** 



Security provided at location

Yes

Common conflict-related incidents

Unknown

Not reported

Areas avoided by women / girls

No



Access to primary education

Yes

Distance to nearest education facility

1-2 km

% children attending primary education

>75%

\*The share of collapsed and in danger of collapse shelters in the figure above refers to IDP/returnee shelters only.

#### **WASH**

Connections to functioning pipelines: No

Main water purification method: Filtering

Main water source for cooking / washing: Hand Pumps
Main water source for drinking: Hand Pumps

No. functioning boreholes: 1 Non-functioning: 2

Complaints about drinking water quality: Yes

Main problem with water: Long queue

Type of toilet: Open defecation No. garbage disposal points:

Main garbage disposal method: Burning Is solid waste a problem? Yes

**Shelter / NFIs**Main shelter type:

Tukul

Shelter materials available in nature: Bamboo
Shelter mat. available from local market: Grass

Three most needed NFIs:

Emergency shelter kits, Kitchen sets, Hygiene kits

Food

Groups struggling most with food access: Returnees

Main source of food: Cultivation/Sale of livestock

Reason for lack of market access: NA

# Kokori Center





Location SSID: ssid\_SS1006\_0015

Postcode: SS100604 **IDPs** 0%

Accessibility: Accessible by car

Community Leader: Yes 100% Returnees

Registration: Yes, paper-based

Who is being registered: Returnees only

No. IDPs: 0 Households: 0

Reason for displacement: NA

Origin of largest IDP group:

NA. NA

Origin of 2<sup>nd</sup> largest IDP group:

NA. NA

Mobility (IDPs)

Date of arrival of first IDP group: Date of arrival of last IDP group: NA

Have the IDPs been displaced previously? No

Three main reasons preventing the majority of IDPs from returning:

Lack of food, House damaged/destroyed, Lack of safety

Mobility (returnees)

Date of return of first returnee group: 2018-04-18 Date of return of last returnee group: 2018-06-30

Are there people displaced from this village / neighbourhood who have not returned yet? Yes

Special needs

No. pregnant women: No. breastfeeding mothers: 11

Total number of individuals with special needs: 24

Special needs include pregnant and breastfeeding women, separated, orphaned and unaccompanied children, persons with mental or physical disabilities, persons with chronic diseases or serious medical conditions and old people without caregivers.

**Protection** 

Main security provider in the village / neighbourhood: Local Authorities

Health

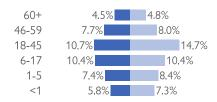
Most common concern: Malaria Main provider: NA

Education

Type of facility: Formal Primary Education

Availability of learning supplies: No Availability of teachers: Yes

# No. returnees: 797 Households: 145









# Kokori Center (ssid\_SS1006\_0015) Western Equatoria, Mvolo



Distance from main water source

# >20 min walking

Water fit for human drinking

# Unknown

Not reported

People feel safe collecting water

Yes



% collapsed or in danger of shelters\*

# Unknown Not reported

Average occupants

# Unknown

Not reported

Market access (NFIs)

No



Conditions of most latrines

# Unknown

Not reported

Evidence of open defecation

Yes

Hygiene promotion campaign

Access to food

No

Yes onsite

Unknown

Not reported

Yes

Frequency of food assistance

Market access (food)



Separate male / female latrines

# Unknown

Not reported

Toilets / bathrooms lock from inside

#### Unknown

Not reported

Lighting around all toilets / bathrooms

Unknown

Not reported



Access to health facility

# No

Distance from health facility

# Unknown Not reported

Exclusion from health services

Unknown

Not reported



Security provided at location

#### Yes

Common conflict-related incidents

## Unknown

# Not reported

Areas avoided by women / girls

No



Access to primary education

#### Yes

Distance to nearest education facility

<1 km

% children attending primary education

>75%

\*The share of collapsed and in danger of collapse shelters in the figure above refers to IDP/returnee shelters only.

Hand Pumps

## **WASH**

Connections to functioning pipelines: No

Main water purification method: None

Main water source for cooking / washing: Hand Pumps

No. functioning boreholes: 2 Non-functioning: 0

Complaints about drinking water quality: Yes

Main water source for drinking:

Main problem with water: Long queue

Type of toilet: Open defecation No. garbage disposal points:

Main garbage disposal method: Burning Is solid waste a problem? Unknown

Shelter / NFIs

Main shelter type: Tukul

Shelter materials available in nature: Bamboo Shelter mat. available from local market: Bamboo

Three most needed NFIs:

Emergency shelter kits, Kitchen sets, Mosquito nets

Food

Groups struggling most with food access: Returnees

Main source of food: Cultivation/Sale of livestock

Reason for lack of market access: N

# Kombi





Location SSID: ssid\_SS1006\_0016

Postcode: SS100604 **IDPs** 0%

Accessibility: Accessible by car

Community Leader: Yes 100% Returnees

Registration: No

Who is being registered: NA

No. IDPs: 0 Households: 0

Reason for displacement: NA

Origin of largest IDP group:

NA. NA

Origin of 2<sup>nd</sup> largest IDP group:

NA. NA

# Mobility (IDPs)

Date of arrival of first IDP group: Date of arrival of last IDP group: NA

Have the IDPs been displaced previously? No

Three main reasons preventing the majority of IDPs from returning:

Lack of food, House damaged/destroyed, No livelihood

# Mobility (returnees)

Date of return of first returnee group: 2017-10-12 Date of return of last returnee group: 2018-05-20

Are there people displaced from this village / neighbourhood who have not returned yet? Yes

Special needs

No. pregnant women: No. breastfeeding mothers: 10

Total number of individuals with special needs: 19

Special needs include pregnant and breastfeeding women, separated, orphaned and unaccompanied children, persons with mental or physical disabilities, persons with chronic diseases or serious medical conditions and old people without caregivers.

**Protection** 

Main security provider in the village / neighbourhood: Local Authorities

Health

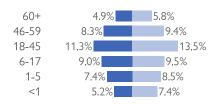
Most common concern: Malaria Main provider: Government

Education

Temporary Learning Spaces Type of facility:

Availability of learning supplies: No Availability of teachers: Yes

# No. returnees: 556 Households: 101









# Kombi (ssid\_SS1006\_0016) Western Equatoria, Mvolo



Distance from main water source

>20 min walking

Water fit for human drinking

No

People feel safe collecting water

Yes



% collapsed or in danger of shelters\*

50-75%

Average occupants

1-4

Market access (NFIs)

Unknown

Not reported



Conditions of most latrines

Unknown

Not reported

Evidence of open defecation

Yes

Hygiene promotion campaign

No



Access to food

No

Frequency of food assistance

Unknown

Not reported

Market access (food)

Yes



Separate male / female latrines

Unknown

Not reported

Toilets / bathrooms lock from inside

Unknown

Not reported

Lighting around all toilets / bathrooms

Unknown

Not reported



Access to health facility

Yes

Distance from health facility

On-site (>3 km)

Exclusion from health services

None



Security provided at location

Yes

Common conflict-related incidents

Unknown

Not reported

Areas avoided by women / girls

No



Access to primary education

Yes

Distance to nearest education facility

<1 km

% children attending primary education

>75%

NA

\*The share of collapsed and in danger of collapse shelters in the figure above refers to IDP/returnee shelters only.

## **WASH**

Connections to functioning pipelines: No

Main water purification method: Filtering
Main water source for cooking / washing: Hand Pu

Main water source for cooking / washing: Hand Pumps
Main water source for drinking: Hand Pumps

No. functioning boreholes: 1 Non-functioning: 1

Complaints about drinking water quality: Ye

Main problem with water: Long queue

Type of toilet: Open defecation No. garbage disposal points:

Main garbage disposal method: Burning Is solid waste a problem? Yes

# Shelter / NFIs

Main shelter type: Tukul

Shelter materials available in nature: Poles, Bamboo, Rope, Grass Shelter mat. available from local market: Poles, Bamboo, Rope, Grass

Three most needed NFIs:

Emergency shelter kits, Kitchen sets, Mosquito nets

#### Food

Groups struggling most with food access:

Main source of food: Cultivation/Sale of livestock

Reason for lack of market access: NA

# Kullu



100%



Location SSID: ssid\_SS1006\_0018

Postcode: SS100604 IDPs 0%

Accessibility: Accessible by car

Community Leader: Yes Returnees

Registration: No

Who is being registered: NA

No. IDPs: 0 Households: 0

Reason for displacement: NA

Origin of largest IDP group:

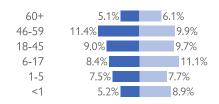
NA, NA

Origin of 2<sup>nd</sup> largest IDP group:

NA, NA

# No. returnees: 765 Households: 155

Reason for displacement: Conflict Origin of largest retunee group: Western Equatoria, Mvolo



Female Male Mobility (IDPs)

Date of arrival of first IDP group: NA Date of arrival of last IDP group: NA

Have the IDPs been displaced previously?

No

Three main reasons preventing the majority of IDPs from returning:

Lack of food, House damaged/destroyed, Lack of safety

**Mobility (returnees)** 

Date of return of first returnee group: 2017-11-17 Date of return of last returnee group: 2018-01-10

Are there people displaced from this village / neighbourhood who have not returned yet?

Yes

Special needs

No. pregnant women: 12 No. breastfeeding mothers: 19

Total number of individuals with special needs: 36

Special needs include pregnant and breastfeeding women, separated, orphaned and unaccompanied children, persons with mental or physical disabilities, persons with chronic diseases or serious medical conditions and old people without caregivers.

**Protection** 

Main security provider in the village / neighbourhood: Local Authorities

Health

Most common concern: Malaria Main provider: Government

**Education** 

Type of facility: Formal Primary Education

Availability of learning supplies: No Availability of teachers: Yes



# Kullu (ssid\_SS1006\_0018) Western Equatoria, Mvolo



Distance from main water source

# >20 min walking

Water fit for human drinking

No

People feel safe collecting water

Yes



% collapsed or in danger of shelters\*

# Unknown Not reported

Average occupants

Unknown

Not reported

Market access (NFIs)

No



Conditions of most latrines

# Unknown

# Not reported

Evidence of open defecation

Yes

Hygiene promotion campaign

No



Access to food

### Yes onsite

Frequency of food assistance

# Unknown

# Not reported

Market access (food)

No



Separate male / female latrines

## Unknown

## Not reported

Toilets / bathrooms lock from inside

#### Unknown

## Not reported

Lighting around all toilets / bathrooms

Unknown

Not reported



Access to health facility

## Yes

Distance from health facility

Off-site (<3 km)

Exclusion from health services

**Host Community** 



Security provided at location

#### Yes

Common conflict-related incidents

#### Unknown

# Not reported

Areas avoided by women / girls

No



Access to primary education

#### Yes

Distance to nearest education facility

<1 km

% children attending primary education

>75%

\*The share of collapsed and in danger of collapse shelters in the figure above refers to IDP/returnee shelters only.

#### **WASH**

Connections to functioning pipelines: No

Main water purification method: Filtering

Main water source for cooking / washing: Hand Pumps
Main water source for drinking: Hand Pumps

No. functioning boreholes: 2 Non-functioning: 2

Complaints about drinking water quality: Yes

Main problem with water: Long queue

Type of toilet: Open defecation No. garbage disposal points:

Main garbage disposal method: Burning Is solid waste a problem? Yes

## Shelter / NFIs

Main shelter type: Tukul

Shelter materials available in nature: Poles, Bamboo, Rope, Grass Shelter mat. available from local market: Poles, Bamboo, Rope, Grass

Three most needed NFIs:

Emergency shelter kits, Kitchen sets, Mosquito nets

#### Food

Groups struggling most with food access: Returnees

Main source of food: Cultivation/Sale of livestock

Reason for lack of market access: Far from the village/neighbourhood

# Mukeri





Location SSID: ssid\_SS1006\_0022

Postcode: SS100604 **IDPs** 0%

Accessibility: Accessible by car

Community Leader: Yes 100% Returnees

Registration: Yes, paper-based

Who is being registered: Returnees only

No. IDPs: 0 Households: 0

Reason for displacement: NA

Origin of largest IDP group:

NA. NA

Origin of 2<sup>nd</sup> largest IDP group:

NA. NA

# Mobility (IDPs)

Date of arrival of first IDP group: Date of arrival of last IDP group: NA

Have the IDPs been displaced previously? No

Three main reasons preventing the majority of IDPs from returning:

Lack of food, House damaged/destroyed, Lack of safety

Mobility (returnees)

Date of return of first returnee group: 2018-01-11 Date of return of last returnee group: 2018-04-20

Are there people displaced from this village / neighbourhood who have not returned yet? Yes

Special needs

No. breastfeeding mothers: No. pregnant women:

Total number of individuals with special needs: 18

Special needs include pregnant and breastfeeding women, separated, orphaned and unaccompanied children, persons with mental or physical disabilities, persons with chronic diseases or serious medical conditions and old people without caregivers.

**Protection** 

Main security provider in the village / neighbourhood: Local Authorities

Health

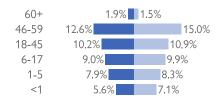
Most common concern: Malaria Main provider: NGO/INGO

Education

Temporary Learning Spaces Type of facility:

Availability of learning supplies: No Availability of teachers: Yes

# No. returnees: 745 Households: 149







# Mukeri (ssid SS1006 0022) Western Equatoria, Mvolo



Distance from main water source

# >20 min walking

Water fit for human drinking

No

People feel safe collecting water

Yes



% collapsed or in danger of shelters\*

# Unknown Not reported

Average occupants

# Unknown

Not reported

Market access (NFIs)

No



Conditions of most latrines

# Unknown

# Not reported

Evidence of open defecation

Yes

Hygiene promotion campaign

Access to food

No

Yes onsite

Unknown

Not reported

Yes

Frequency of food assistance

Market access (food)



Separate male / female latrines

Unknown

Not reported

Toilets / bathrooms lock from inside Unknown

Not reported

Unknown

Lighting around all toilets / bathrooms

Access to health facility

### Yes

Distance from health facility

On-site (<3 km)

Exclusion from health services

**Host Community** 



Security provided at location

#### Yes

Common conflict-related incidents

# Unknown

## Not reported

Areas avoided by women / girls

No



Access to primary education

#### Yes

Distance to nearest education facility

3-5 km

% children attending primary education

>75%

Returnees

\*The share of collapsed and in danger of collapse shelters in the figure above refers to IDP/returnee shelters only.

#### **WASH**

Connections to functioning pipelines: No

Main water purification method: Filtering

Main water source for cooking / washing: Hand Pumps Main water source for drinking: Hand Pumps

No. functioning boreholes: Non-functioning: 0

Complaints about drinking water quality:

Main problem with water: Long queue

Type of toilet: Open defecation No. garbage disposal points:

Main garbage disposal method: Burning Is solid waste a problem? Yes

### Shelter / NFIs

Main shelter type: Tukul

Shelter materials available in nature: Bamboo

Shelter mat. available from local market: Bamboo, Grass

Three most needed NFIs:

Emergency shelter kits, Kitchen sets, Mosquito nets

#### Food

Groups struggling most with food access: Cultivation/Sale of livestock Main source of food:

Reason for lack of market access:

# Dari



100%



Location SSID: ssid\_SS1006\_0004

Postcode: SS100605

Accessibility: Accessible by other means of transport

Community Leader: Yes Returnees 0%

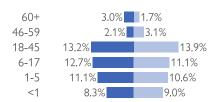
Registration: Yes, paper-based

Who is being registered: IDPs, returnees and host community

No. IDPs: 575 Households: 115

Reason for displacement: Conflict

Origin of largest IDP group: Western Equatoria, Mvolo Origin of 2<sup>nd</sup> largest IDP group: Western Equatoria, Mvolo



Female Male

No. returnees: 0 Households: 0

Reason for displacement: NA Origin of largest retunee group: Western Equatoria, Mvolo

# Mobility (IDPs)

Date of arrival of first IDP group: NA Date of arrival of last IDP group: NA

Have the IDPs been displaced previously?

Three main reasons preventing the majority of IDPs from returning:

NA

# **Mobility (returnees)**

Date of return of first returnee group: NA Date of return of last returnee group: NA

Are there people displaced from this village / neighbourhood who have not returned yet?

Special needs

No. pregnant women: 0 No. breastfeeding mothers: 0

Total number of individuals with special needs: 0

Special needs include pregnant and breastfeeding women, separated, orphaned and unaccompanied children, persons with mental or physical disabilities, persons with chronic diseases or serious medical conditions and old people without caregivers.

**IDPs** 

**Protection** 

Main security provider in the village / neighbourhood: Self Organized

Health

Most common concern: Malaria Main provider: Government

**Education** 

Type of facility: Formal Primary Education

Availability of learning supplies: No Availability of teachers: Yes



# Dari (ssid\_SS1006\_0004) Western Equatoria, Mvolo



Distance from main water source

## <20 min walking

Water fit for human drinking

No

People feel safe collecting water

Yes



% collapsed or in danger of shelters\*

# Unknown Not reported

Average occupants

## Unknown

Not reported

Market access (NFIs)

No



Conditions of most latrines

### Unknown

Not reported

Evidence of open defecation

Yes

Hygiene promotion campaign

Access to food

No

Yes onsite

Unknown

Not reported

Yes

Is solid waste a problem? Unknown

Frequency of food assistance

Market access (food)



Separate male / female latrines

## Unknown

Not reported

Toilets / bathrooms lock from inside

#### Unknown

Not reported

Lighting around all toilets / bathrooms

Unknown

Not reported



Access to health facility

#### Yes

Distance from health facility

On-site (<3 km)

Exclusion from health services

None



Security provided at location

#### Yes

Common conflict-related incidents

## Unknown

### Not reported

Areas avoided by women / girls

Yes



Access to primary education

#### Yes

Distance to nearest education facility

1-2 km

% children attending primary education

25-50%

\*The share of collapsed and in danger of collapse shelters in the figure above refers to IDP/returnee shelters only.

#### **WASH**

Connections to functioning pipelines: Unknown
Main water purification method: None

Main water source for cooking / washing: Hand Pumps
Main water source for drinking: Lake/river

No. functioning boreholes: 3 Non-functioning:

Complaints about drinking water quality: Yes

Main problem with water: Insufficient amount

Type of toilet: Open defecation No. garbage disposal points:

Main garbage disposal method: Unknown

Non-functioning: 2

nt
rbage disposal points: 0

## Shelter / NFIs

Main shelter type: Tukul

Shelter materials available in nature: Poles, Rope, Grass
Shelter mat. available from local market: Poles, Bamboo, Grass

Three most needed NFIs:

Emergency shelter kits, Hygiene kits, Mosquito nets

#### Food

Groups struggling most with food access:

IDPs, Host, community

Main source of food: Cultivation/Sale of livestock

Reason for lack of market access:

# **Kpelkire**





Location SSID: ssid\_SS1006\_0017

Postcode: SS100605 IDPs 0%

Accessibility: Accessible by other means of transport

Community Leader: Yes Returnees 100%

Registration: Yes, paper-based

Who is being registered: IDPs, returnees and host community

No. IDPs: 0 Households: 0

Reason for displacement: Conflict

Origin of largest IDP group: Western Equatoria, Mvolo Origin of 2<sup>nd</sup> largest IDP group: NA, NA Mobility (IDPs)

Date of arrival of first IDP group: NA Date of arrival of last IDP group: NA

Have the IDPs been displaced previously?

Three main reasons preventing the majority of IDPs from returning:

Lack of food, House damaged/destroyed

**Mobility (returnees)** 

Date of return of first returnee group: 2018-04-21 Date of return of last returnee group: 2018-11-17

Are there people displaced from this village / neighbourhood who have not returned yet?

Yes

Special needs

No. pregnant women: 51 No. breastfeeding mothers: 39

Total number of individuals with special needs: 98

Special needs include pregnant and breastfeeding women, separated, orphaned and unaccompanied children, persons with mental or physical disabilities, persons with chronic diseases or serious medical conditions and old people without caregivers.

**Protection** 

Main security provider in the village / neighbourhood: Self Organized

Health

Most common concern: Malaria Main provider: Government

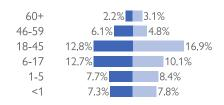
Education

Type of facility: Formal Primary Education

Availability of learning supplies: No Availability of teachers: Yes

## No. returnees: 1115 Households: 223

Reason for displacement: Conflict Origin of largest retunee group: Western Equatoria, Mvolo







# Kpelkire (ssid SS1006 0017) Western Equatoria, Mvolo



Distance from main water source

>20 min walking

Water fit for human drinking

No

People feel safe collecting water

Yes



% collapsed or in danger of shelters\*

0-10%

Average occupants

5-6

Market access (NFIs)

No



Conditions of most latrines

Unknown

Not reported

Evidence of open defecation

Yes

Hygiene promotion campaign

Unknown

Not reported



Access to food

Yes onsite

Frequency of food assistance

Unknown

Not reported

Market access (food)

No



Separate male / female latrines

Unknown

Not reported

Toilets / bathrooms lock from inside

Unknown

Not reported

Lighting around all toilets / bathrooms

Unknown

Not reported



Access to health facility

Yes

Distance from health facility

Off-site (>3 km)

Exclusion from health services

None



Security provided at location

Yes

Common conflict-related incidents

No

Areas avoided by women / girls

No



Access to primary education

Yes

Distance to nearest education facility

<1 km

% children attending primary education

<25%

\*The share of collapsed and in danger of collapse shelters in the figure above refers to IDP/returnee shelters only.

#### **WASH**

Connections to functioning pipelines: No Main water purification method: None Main water source for cooking / washing: Lake/river Main water source for drinking: Lake/river

No. functioning boreholes: Non-functioning: 0

Complaints about drinking water quality: Main problem with water: NA

Type of toilet: Open defecation No. garbage disposal points:

Main garbage disposal method: Burning

Is solid waste a problem? Yes

## Shelter / NFIs

Main shelter type: Tukul

Shelter materials available in nature: Poles, Rope, Grass Shelter mat. available from local market: Poles, Rope, Grass

Three most needed NFIs: Kitchen sets, Hygiene kits

#### Food

Groups struggling most with food access: Returnees Cultivation/Sale of livestock Main source of food:

Far from the village/neighbourhood Reason for lack of market access:

# Lessi





Location SSID: ssid\_SS1006\_0019

Postcode: SS100605 IDPs 0%

Accessibility: Accessible by other means of transport

Community Leader: Yes Returnees 100%

Registration: Yes, paper-based

Who is being registered: IDPs, returnees and host community

## No. IDPs: 0 Households: 0

Reason for displacement: NA Origin of largest IDP group:

NA, NA

Origin of 2<sup>nd</sup> largest IDP group:

NA, NA

## Mobility (IDPs)

Date of arrival of first IDP group: NA Date of arrival of last IDP group: NA

Have the IDPs been displaced previously?

Three main reasons preventing the majority of IDPs from returning:

Lack of food, House damaged/destroyed, Lack of safety

## **Mobility (returnees)**

Date of return of first returnee group: 2018-01-14 Date of return of last returnee group: 2018-06-03

Are there people displaced from this village / neighbourhood who have not returned yet? Yes

## Special needs

No. pregnant women: 13 No. breastfeeding mothers: 31

Total number of individuals with special needs: 49

Special needs include pregnant and breastfeeding women, separated, orphaned and unaccompanied children, persons with mental or physical disabilities, persons with chronic diseases or serious medical conditions and old people without caregivers.

#### **Protection**

Main security provider in the village / neighbourhood: Self Organized

#### Health

Most common concern: Malaria Main provider: Government

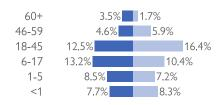
#### **Education**

Type of facility: Formal Primary Education

Availability of learning supplies: Yes Availability of teachers: Yes

## No. returnees: 1145 Households: 235

Reason for displacement: Conflict Origin of largest retunee group: Western Equatoria, Mvolo







# Lessi (ssid\_SS1006\_0019) Western Equatoria, Mvolo



Distance from main water source

## >20 min walking

Water fit for human drinking

No

People feel safe collecting water

Yes



% collapsed or in danger of shelters\*

0-10%

Average occupants

5-6

Market access (NFIs)

No



Conditions of most latrines

### Unknown

Not reported

Evidence of open defecation

Yes

Hygiene promotion campaign

No



Access to food

#### Yes onsite

Frequency of food assistance

## Unknown

Not reported

Market access (food)

No



Separate male / female latrines

#### Unknown

### Not reported

Toilets / bathrooms lock from inside

#### Unknown

#### Not reported

Lighting around all toilets / bathrooms

Unknown

Not reported



Access to health facility

#### Yes

Distance from health facility

## Off-site (>3 km)

Exclusion from health services

None



Security provided at location

#### Yes

Common conflict-related incidents

No

Areas avoided by women / girls

No



Access to primary education

#### Yes

Distance to nearest education facility

<1 km

% children attending primary education

25-50%

\*The share of collapsed and in danger of collapse shelters in the figure above refers to IDP/returnee shelters only.

#### **WASH**

Connections to functioning pipelines: No
Main water purification method: Boiling
Main water source for cooking / washing: Lake/river
Main water source for drinking: Lake/river

No. functioning boreholes: 1 Non-functioning: 1

Complaints about drinking water quality: Yes

Main problem with water: Insufficient amount

Type of toilet: Open defecation No. garbage disposal points:

Main garbage disposal method: Burning Is solid waste a problem? Yes

#### Shelter / NFIs

Main shelter type: Tukul

Shelter materials available in nature: Poles, Rope, Grass Shelter mat. available from local market: Poles, Rope, Grass

Three most needed NFIs:

Kitchen sets, Hygiene kits, Mosquito nets

#### Food

Groups struggling most with food access: IDPs, Returnees, Host, community

Main source of food: Cultivation/Sale of livestock

Reason for lack of market access: Far from the village/neighbourhood

# Hai Matara



NA



Location SSID: ssid\_SS1006\_0011

Postcode: SS100606

Accessibility: Accessible by car

Community Leader: Yes

Registration: Unknown

Who is being registered: NA

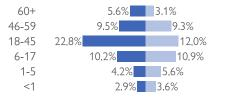


No. IDPs: 850 Households: 150

Reason for displacement: Conflict

Origin of largest IDP group:
Western Equatoria, Mvolo
Origin of 2<sup>nd</sup> largest IDP group:
NA NA

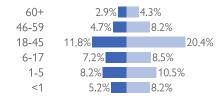
NA, NA



Female Male

No. returnees: 515 Households: 93

Reason for displacement: Conflict Origin of largest retunee group: Western Equatoria, Mvolo



Female Male Mobility (IDPs)

Date of arrival of first IDP group: NA Date of arrival of last IDP group:

Have the IDPs been displaced previously?

No

Three main reasons preventing the majority of IDPs from returning:

Lack of food, House damaged/destroyed, Lack of safety

**Mobility (returnees)** 

Date of return of first returnee group: NA Date of return of last returnee group: NA

Are there people displaced from this village / neighbourhood who have not returned yet?

Special needs

No. pregnant women: 29 No. breastfeeding mothers: 9

Total number of individuals with special needs: 41

Special needs include pregnant and breastfeeding women, separated, orphaned and unaccompanied children, persons with mental or physical disabilities, persons with chronic diseases or serious medical conditions and old people without caregivers.

**Protection** 

Main security provider in the village / neighbourhood: Local Authorities

Health

Most common concern: Malaria Main provider: NGO/INGO

**Education** 

Type of facility: Formal Primary Education

Availability of learning supplies: Yes Availability of teachers: Yes



## Hai Matara (ssid\_SS1006\_0011) Western Equatoria, Mvolo



Distance from main water source

## >20 min walking

Water fit for human drinking

No

People feel safe collecting water

Yes



% collapsed or in danger of shelters\*

## Unknown Not reported

Average occupants

## Unknown Not reported

Market access (NFIs)

No



Conditions of most latrines

#### Unknown

### Not reported

Evidence of open defecation

Yes

Hygiene promotion campaign

No



Access to food

#### Yes onsite

Frequency of food assistance

### Unknown

## Not reported

Market access (food)

Yes



Separate male / female latrines

#### Unknown

## Not reported

Toilets / bathrooms lock from inside

#### Unknown

#### Not reported

Lighting around all toilets / bathrooms

## Unknown

Not reported



Access to health facility

#### Yes

Distance from health facility

### On-site (>3 km)

Exclusion from health services

**Returnees Host Community** 



Security provided at location

#### Yes

Common conflict-related incidents

#### Unknown

#### Not reported

Areas avoided by women / girls

No



Access to primary education

#### Yes

Distance to nearest education facility

#### 1-2 km

% children attending primary education

>75%

\*The share of collapsed and in danger of collapse shelters in the figure above refers to IDP/returnee shelters only.

#### **WASH**

Connections to functioning pipelines: Unknown
Main water purification method: Filtering
Main water source for cooking / washing: Hand Pumps
Main water source for drinking: Hand Pumps

No. functioning boreholes: 1 Non-functioning: 2

Complaints about drinking water quality: Ye

Main problem with water: Long queue

Type of toilet: Open defecation No. garbage disposal points:

Main garbage disposal method: Burning Is solid waste a problem? Yes

#### Shelter / NFIs

Main shelter type: Tukul

Shelter materials available in nature: Bamboo, Rope, Grass Shelter mat. available from local market: Bamboo, Rope, Grass

Three most needed NFIs:

Emergency shelter kits, Kitchen sets, Mosquito nets

#### Food

Groups struggling most with food access: IDPs

Main source of food: Cultivation/Sale of livestock

Reason for lack of market access: NA

# Kila





Location SSID: ssid SS1006 0013

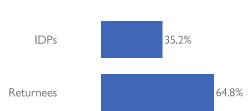
Postcode: SS100606

Accessibility: Accessible by car

Community Leader: Yes

Registration: Yes, paper-based

Who is being registered: IDPs only



No. IDPs: 245 Households: 49

Reason for displacement: Conflict

Origin of largest IDP group: Western Equatoria, Mvolo Origin of 2<sup>nd</sup> largest IDP group:

NA. NA



Female Male

No. returnees: 451 Households: 82

Reason for displacement: Conflict Origin of largest retunee group: Western Equatoria, Mvolo



Female Male

Mobility (IDPs)

Date of arrival of first IDP group: Date of arrival of last IDP group: NA

Have the IDPs been displaced previously? No

Three main reasons preventing the majority of IDPs from returning:

Lack of food, House damaged/destroyed, Lack of safety

Mobility (returnees)

Date of return of first returnee group: NA Date of return of last returnee group: NA

Are there people displaced from this village / neighbourhood who have not returned yet?

Special needs

No. pregnant women: 19 No. breastfeeding mothers: 29

Total number of individuals with special needs: 54

Special needs include pregnant and breastfeeding women, separated, orphaned and unaccompanied children, persons with mental or physical disabilities, persons with chronic diseases or serious medical conditions and old people without caregivers.

**Protection** 

Main security provider in the village / neighbourhood: Local Authorities

Health

Most common concern: Malaria Main provider: NGO/INGO

Education

Temporary Learning Spaces Type of facility:

Availability of learning supplies: No Availability of teachers: Yes



# Kila (ssid\_SS1006\_0013) Western Equatoria, Mvolo



Distance from main water source

## <20 min walking

Water fit for human drinking

No

People feel safe collecting water

Yes



% collapsed or in danger of shelters\*

25-50%

Average occupants

5-6

Market access (NFIs)

No



Conditions of most latrines

#### Unknown

## Not reported

Evidence of open defecation

Yes

Hygiene promotion campaign

No



Access to food

#### Yes onsite

Frequency of food assistance

## Unknown

## Not reported

Market access (food)

Yes



Separate male / female latrines

#### Unknown

#### Not reported

Toilets / bathrooms lock from inside

#### Unknown

#### Not reported

Lighting around all toilets / bathrooms

Unknown

Not reported



Access to health facility

#### Yes

Distance from health facility

#### Mobile clinic / HEW

Exclusion from health services

**Returnees Host Community** 



Security provided at location

#### Yes

Common conflict-related incidents

#### Unknown

#### Not reported

Areas avoided by women / girls

No



Access to primary education

#### Yes

Distance to nearest education facility

#### 1-2 km

% children attending primary education

>75%

**IDPs** 

Cultivation/Sale of livestock

\*The share of collapsed and in danger of collapse shelters in the figure above refers to IDP/returnee shelters only.

#### **WASH**

Connections to functioning pipelines: No

Main water purification method: Filtering

Main water source for cooking / washing: Hand Pumps
Main water source for drinking: Hand Pumps

No. functioning boreholes: 1 Non-functioning: 0

Complaints about drinking water quality: Yes

Main problem with water: Too far

Type of toilet: Open defecation No. garbage disposal points:

Main garbage disposal method: Burning

Is solid waste a problem? Yes

#### Shelter / NFIs

Main shelter type: Tukul

Shelter materials available in nature: Poles, Bamboo, Rope, Grass

Shelter mat. available from local market:

Poles, Bamboo, Rope, Grass

Three most needed NFIs:

Emergency shelter kits, Kitchen sets, Mosquito nets

### Food

Groups struggling most with food access:

Main source of food: Cultivation/S
Reason for lack of market access: N

# **Mbadumo**





Location SSID: ssid\_SS1006\_0020

Postcode: SS100606

Accessibility: Accessible by car

Community Leader: Yes

Registration: No

Who is being registered: NA



No. IDPs: 660 Households: 132

Reason for displacement: Conflict

Origin of largest IDP group: Western Equatoria, Mvolo Origin of 2<sup>nd</sup> largest IDP group:

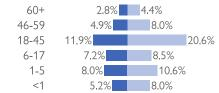
NA. NA



Female Male

No. returnees: 388 Households: 70

Reason for displacement: Conflict Origin of largest retunee group: Western Equatoria, Mvolo



Female Male

Mobility (IDPs)

Date of arrival of first IDP group: Date of arrival of last IDP group: NA

Have the IDPs been displaced previously? No

Three main reasons preventing the majority of IDPs from returning:

Lack of food, House damaged/destroyed, Lack of safety

Mobility (returnees)

Date of return of first returnee group: NA Date of return of last returnee group: NA

Are there people displaced from this village / neighbourhood who have not returned yet?

Special needs

No. pregnant women: 32 No. breastfeeding mothers: 26

Total number of individuals with special needs: 80

Special needs include pregnant and breastfeeding women, separated, orphaned and unaccompanied children, persons with mental or physical disabilities, persons with chronic diseases or serious medical conditions and old people without caregivers.

**Protection** 

Main security provider in the village / neighbourhood: Local Authorities

Health

Most common concern: Malaria Main provider: NGO/INGO

Education

Temporary Learning Spaces Type of facility:

Availability of learning supplies: No Availability of teachers: Yes



## Mbadumo (ssid\_SS1006\_0020) Western Equatoria, Mvolo



Distance from main water source

>20 min walking

Water fit for human drinking

No

People feel safe collecting water

Yes



% collapsed or in danger of shelters\*

Unknown Not reported

Average occupants

Unknown Not reported

Market access (NFIs)

No



Conditions of most latrines

Unknown

Not reported

Evidence of open defecation

Yes

Hygiene promotion campaign

Yes



Access to food

Yes onsite

Frequency of food assistance

Unknown

Not reported

Market access (food)

Yes



Separate male / female latrines

Unknown

Not reported

Toilets / bathrooms lock from inside

Unknown

Not reported

Lighting around all toilets / bathrooms

Unknown

Not reported



Access to health facility

Yes

Distance from health facility

Unknown

Not reported

Exclusion from health services

Returnees Host Community



Security provided at location

Yes

Common conflict-related incidents

Unknown

Not reported

Areas avoided by women / girls

No



Access to primary education

Yes

Distance to nearest education facility

3-5 km

% children attending primary education

**51-75**%

\*The share of collapsed and in danger of collapse shelters in the figure above refers to IDP/returnee shelters only.

#### **WASH**

Connections to functioning pipelines: Unknown
Main water purification method: Unknown
Main water source for cooking / washing: Hand Pumps
Main water source for drinking: Hand Pumps

No. functioning boreholes: 1 Non-functioning: 1

Complaints about drinking water quality: Ye

Main problem with water: Long queue

Type of toilet: Open defecation No. garbage disposal points:

Main garbage disposal method: Burning Is solid waste a problem? Yes

Shelter / NFIs

Main shelter type: Tukul

Shelter materials available in nature: Bamboo Shelter mat. available from local market: Bamboo

Three most needed NFIs:

Emergency shelter kits, Kitchen sets, Mosquito nets

Food

Groups struggling most with food access: IDPs

Main source of food: Cultivation/Sale of livestock

Reason for lack of market access: NA

# Mvolo





Location SSID: ssid\_SS1006\_0024

Postcode: SS100606

Accessibility: Accessible by car

Community Leader: Yes

Registration: No

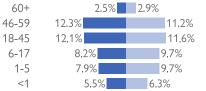
Who is being registered: NA



No. IDPs: 1494 Households: 299

Reason for displacement: Conflict

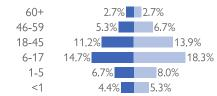
Origin of largest IDP group: Western Equatoria, Mvolo Origin of 2<sup>nd</sup> largest IDP group: Western Equatoria, Mvolo



Female Male

No. returnees: 787 Households: 143

Reason for displacement: Conflict Origin of largest retunee group: Western Equatoria, Mvolo



Female Male

Mobility (IDPs)

Date of arrival of first IDP group: 2015-02-10

Date of arrival of last IDP group:

2018-01-20

Have the IDPs been displaced previously?

Three main reasons preventing the majority of IDPs from returning:

Lack of food, House damaged/destroyed, Lack of safety

Mobility (returnees)

Date of return of first returnee group: NA

Date of return of last returnee group: NA

Are there people displaced from this village / neighbourhood who have not returned yet?

Special needs

No. pregnant women:

15

No. breastfeeding mothers:

23

Total number of individuals with special needs:

50

Special needs include pregnant and breastfeeding women, separated, orphaned and unaccompanied children, persons with mental or physical disabilities, persons with chronic diseases or serious medical conditions and old people without caregivers.

**Protection** 

Main security provider in the village / neighbourhood: Local Authorities

Health

Most common concern: Malaria

Main provider: Government

Education

Type of facility: Formal Primary Education

Availability of learning supplies: Yes Availability of teachers: Yes



# Mvolo (ssid\_SS1006\_0024) Western Equatoria, Mvolo



Distance from main water source

## >20 min walking

Water fit for human drinking

No

People feel safe collecting water

Unknown Not reported



% collapsed or in danger of shelters\*

## Unknown Not reported

Average occupants

## Unknown

Not reported

Market access (NFIs)

No



Conditions of most latrines

## Unknown

Not reported

.

Yes

Hygiene promotion campaign

Evidence of open defecation

No



Access to food

#### Yes onsite

Frequency of food assistance

Irregular

Market access (food)

Yes



Separate male / female latrines

#### Unknown

#### Not reported

Toilets / bathrooms lock from inside

#### Unknown

#### Not reported

Lighting around all toilets / bathrooms

Unknown

Not reported



Access to health facility

#### Yes

Distance from health facility

On-site (<3 km)

Exclusion from health services

**IDPs** Returnees



Security provided at location

#### Yes

Common conflict-related incidents

#### Unknown

#### Not reported

Areas avoided by women / girls

No



Access to primary education

#### Yes

Distance to nearest education facility

<1 km

% children attending primary education

>75%

**IDPs** 

\*The share of collapsed and in danger of collapse shelters in the figure above refers to IDP/returnee shelters only.

#### **WASH**

Connections to functioning pipelines: No

Main water purification method: Filtering

Main water source for cooking / washing: Hand Pumps
Main water source for drinking: Hand Pumps

No. functioning boreholes: 2 Non-functioning: 0

Complaints about drinking water quality: Ye

Main problem with water: Long queue

Type of toilet: Open defecation No. garbage disposal points: (

Main garbage disposal method: Burning Is solid waste a problem? Yes

#### Shelter / NFIs

Main shelter type: Tukul

Shelter materials available in nature: Bamboo Shelter mat. available from local market: Bamboo

Three most needed NFIs:

Emergency shelter kits, Kitchen sets, Mosquito nets

#### Food

Groups struggling most with food access:

Main source of food: Food assistance
Reason for lack of market access: NA

# IOM DISPLACEMENT TRACKING MATRIX SOUTH SUDAN

# **Dograng**

Location SSID: ssid\_SS1006\_0005

Postcode: SS100607 IDPs 0%

Accessibility: Accessible by other means of transport

Community Leader: Yes Returnees 100%

Registration: Yes, paper-based

Who is being registered: IDPs, returnees and host community



## No. IDPs: 0 Households: 0

Reason for displacement: NA
Origin of largest IDP group:

NA, NA

Origin of  $2^{nd}$  largest IDP group:

NA, NA

## Mobility (IDPs)

Date of arrival of first IDP group: NA Date of arrival of last IDP group: NA

Have the IDPs been displaced previously?

Three main reasons preventing the majority of IDPs from returning:

Nothing

## **Mobility (returnees)**

Date of return of first returnee group: 2017-12-14 Date of return of last returnee group: 2018-05-21

Are there people displaced from this village / neighbourhood who have not returned yet? Yes

## Special needs

No. pregnant women: 7 No. breastfeeding mothers: 1

Total number of individuals with special needs: 22

Special needs include pregnant and breastfeeding women, separated, orphaned and unaccompanied children, persons with mental or physical disabilities, persons with chronic diseases or serious medical conditions and old people without caregivers.

#### **Protection**

Main security provider in the village / neighbourhood: NA

#### Health

Most common concern: Malaria Main provider: Government

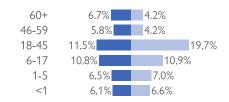
## Education

Type of facility: Formal Primary Education

Availability of learning supplies: No Availability of teachers: Yes

## No. returnees: 1325 Households: 265

Reason for displacement: Conflict Origin of largest retunee group: Western Equatoria, Mvolo







# Dograng (ssid\_SS1006\_0005) Western Equatoria, Mvolo



Distance from main water source

## <20 min walking

Water fit for human drinking

Yes

People feel safe collecting water

Yes



% collapsed or in danger of shelters\*

## Unknown Not reported

Average occupants

## Unknown Not reported

Market access (NFIs)

Yes



Conditions of most latrines

## Unknown

Not reported

Evidence of open defecation

Yes

Hygiene promotion campaign

Access to food

No

Yes onsite

Unknown

Not reported

No

Frequency of food assistance

Market access (food)



Access to health facility

#### Yes

Separate male / female latrines

Unknown

Not reported

Toilets / bathrooms lock from inside

Unknown

Not reported

Unknown

Not reported

Lighting around all toilets / bathrooms

Distance from health facility

Off-site (<3 km)

Exclusion from health services

None



Security provided at location

#### No

Common conflict-related incidents

No

Areas avoided by women / girls

No



Access to primary education

#### Yes

Distance to nearest education facility

1-2 km

% children attending primary education

25-50%

\*The share of collapsed and in danger of collapse shelters in the figure above refers to IDP/returnee shelters only.

#### **WASH**

Connections to functioning pipelines: No

Main water purification method: None

Main water source for cooking / washing: Hand Pumps
Main water source for drinking: Hand Pumps

No. functioning boreholes: 1 Non-functioning: 1

Complaints about drinking water quality: Ye

Main problem with water: Insufficient amount

Type of toilet: Open defecation No. garbage disposal points:

Main garbage disposal method: Compost Is solid waste a problem? Yes

#### Shelter / NFIs

Main shelter type: Tukul

Shelter materials available in nature: Poles, Rope, Grass Shelter mat. available from local market: Poles, Rope, Grass

Three most needed NFIs:

Kitchen sets, Hygiene kits, Mosquito nets

#### Food

Groups struggling most with food access:

Returnees, Host, community

Main source of food: Cultivation/Sale of livestock

Reason for lack of market access: Far from the village/neighbourhood

# Moyewe





Location SSID: ssid\_SS1006\_0021

Postcode: SS100607 **IDPs** 0%

Accessibility: Accessible by other means of transport

Community Leader: Yes 100% Returnees

Registration: Yes, paper-based

Who is being registered: IDPs, returnees and host community

## No. IDPs: 0 Households: 0

Reason for displacement: NA Origin of largest IDP group:

NA. NA

Origin of 2<sup>nd</sup> largest IDP group:

NA. NA

## Mobility (IDPs)

Date of arrival of first IDP group: Date of arrival of last IDP group: NA

Have the IDPs been displaced previously?

Three main reasons preventing the majority of IDPs from returning:

Nothing

## Mobility (returnees)

Date of return of first returnee group: 2017-11-14 Date of return of last returnee group: 2018-08-19

Are there people displaced from this village / neighbourhood who have not returned yet? Yes

## Special needs

No. pregnant women: 15 No. breastfeeding mothers: 21

Total number of individuals with special needs: 39

Special needs include pregnant and breastfeeding women, separated, orphaned and unaccompanied children, persons with mental or physical disabilities, persons with chronic diseases or serious medical conditions and old people without caregivers.

#### **Protection**

Main security provider in the village / neighbourhood: Police militia

#### Health

Most common concern: Malaria Main provider: Government

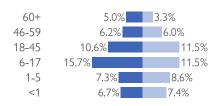
#### Education

Type of facility: Formal Primary Education

Availability of learning supplies: No Availability of teachers: Yes

## No. returnees: 980 Households: 196

Reason for displacement: Conflict Origin of largest retunee group: Western Equatoria, Mvolo









# Moyewe (ssid\_SS1006\_0021) Western Equatoria, Mvolo



Distance from main water source

## >20 min walking

Water fit for human drinking

#### Yes

People feel safe collecting water

Yes



% collapsed or in danger of shelters\*

## Unknown Not reported

Average occupants

## Unknown Not reported

Market access (NFIs)

No



Conditions of most latrines

## Unknown Not reported

Evidence of open defecation

Yes

Hygiene promotion campaign

No



Access to food

#### Yes onsite

Frequency of food assistance

## Unknown

## Not reported

Market access (food)

No



Separate male / female latrines

### Unknown

## Not reported

Toilets / bathrooms lock from inside

#### Unknown

#### Not reported

Lighting around all toilets / bathrooms

## Unknown

Not reported



Access to health facility

#### Yes

Distance from health facility

## Off-site (>3 km)

Exclusion from health services

None



Security provided at location

#### Yes

Common conflict-related incidents

#### No

Areas avoided by women / girls

No



Access to primary education

#### Yes

Distance to nearest education facility

#### 1-2 km

% children attending primary education

25-50%

\*The share of collapsed and in danger of collapse shelters in the figure above refers to IDP/returnee shelters only.

#### **WASH**

Connections to functioning pipelines: No

Main water purification method: None

Main water source for cooking / washing: Hand Pumps
Main water source for drinking: Hand Pumps

No. functioning boreholes: 2 Non-functioning: 2

Complaints about drinking water quality: Ye

Main problem with water: Insufficient amount

Type of toilet: Open defecation No. garbage disposal points:

Main garbage disposal method: Unknown Is solid waste a problem? Yes

#### Shelter / NFIs

Main shelter type: Tukul

Shelter materials available in nature: Poles, Rope, Grass
Shelter mat. available from local market: Bamboo, Rope, Grass

Three most needed NFIs:

Hygiene kits, Mosquito nets, Other (specify)

#### Food

Groups struggling most with food access:

Returnees, Host, community

Main source of food: Cultivation/Sale of livestock

Reason for lack of market access: Far from the village/neighbourhood

# IOM DISPLACEMENT TRACKING MATRIX SOUTH SUDAN

100%

# Mygronge

Location SSID: ssid\_SS1006\_0025

Postcode: SS100607

Accessibility: Accessible by other means of transport

Community Leader: Unknown Returnees 0%

Registration: Yes, paper-based

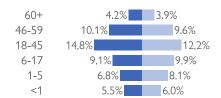
Who is being registered: IDPs, returnees and host community



No. IDPs: 385 Households: 77

Reason for displacement: Conflict

Origin of largest IDP group: Western Equatoria, Mvolo Origin of 2<sup>nd</sup> largest IDP group: Western Equatoria, Mvolo



Female Male

No. returnees: 0 Households: 0

Reason for displacement: NA Origin of largest retunee group: NA

## Mobility (IDPs)

Date of arrival of first IDP group: NA Date of arrival of last IDP group: NA

Have the IDPs been displaced previously?

Three main reasons preventing the majority of IDPs from returning:

NA

## **Mobility (returnees)**

Date of return of first returnee group: NA Date of return of last returnee group: NA

Are there people displaced from this village / neighbourhood who have not returned yet?

## Special needs

No. pregnant women: 0 No. breastfeeding mothers: 0

Total number of individuals with special needs:

Special needs include pregnant and breastfeeding women, separated, orphaned and unaccompanied children, persons with mental or physical disabilities, persons with chronic diseases or serious medical conditions and old people without caregivers.

**IDPs** 

#### **Protection**

Main security provider in the village / neighbourhood: Self Organized

#### Health

Most common concern: Malaria Main provider: Government

#### **Education**

Type of facility: Formal Primary Education

Availability of learning supplies: No Availability of teachers: Yes



## Mygronge (ssid\_SS1006\_0025) Western Equatoria, Mvolo



Distance from main water source

## Unknown Not reported

Water fit for human drinking

No

People feel safe collecting water

Yes



% collapsed or in danger of shelters\*

## Unknown Not reported

Average occupants

## Unknown Not reported

Market access (NFIs)

No



Conditions of most latrines

#### Unknown

### Not reported

Evidence of open defecation

Yes

Hygiene promotion campaign

Yes



Access to food

#### Yes offsite

Frequency of food assistance

### Unknown

## Not reported

Market access (food)

Yes

Is solid waste a problem? Unknown



Separate male / female latrines

#### Unknown

## Not reported

Toilets / bathrooms lock from inside

#### Unknown

#### Not reported

Lighting around all toilets / bathrooms

Unknown

Not reported



Access to health facility

#### Yes

Distance from health facility

## On-site (<3 km)

Exclusion from health services

None



Security provided at location

#### Yes

Common conflict-related incidents

### Unknown

### Not reported

Areas avoided by women / girls

Yes



Access to primary education

#### Yes

Distance to nearest education facility

#### >10 km

% children attending primary education

25-50%

\*The share of collapsed and in danger of collapse shelters in the figure above refers to IDP/returnee shelters only.

#### **WASH**

Connections to functioning pipelines: No

Main water purification method: None

Main water source for cooking / washing: Hand Pumps
Main water source for drinking: Hand Pumps

No. functioning boreholes: 2 Non-functioning: 4

Complaints about drinking water quality: Yes

Main problem with water: Insufficient amount

Type of toilet: Open defecation No. garbage disposal points:

Main garbage disposal method: Unknown

**Shelter / NFIs**Main shelter type:

Main shelter type: Tukul

Shelter materials available in nature:

Poles, Rope

Shelter mat. available from local market:

Poles, Bamboo, Grass

Three most needed NFIs:

Emergency shelter kits, Hygiene kits

#### Food

Groups struggling most with food access:

Host, community

Main source of food:

Cultivation/Sale of livestock

Reason for lack of market access:

196

# Yeri





Location SSID: ssid\_SS1006\_0028

Postcode: SS100607 IDPs 0%

Accessibility: Accessible by other means of transport

Community Leader: Yes Returnees 100%

Registration: Yes, paper-based

Who is being registered: IDPs, returnees and host community

## No. IDPs: 0 Households: 0

Reason for displacement: NA Origin of largest IDP group:

NA, NA

Origin of 2<sup>nd</sup> largest IDP group:

NA, NA

## Mobility (IDPs)

Date of arrival of first IDP group: NA Date of arrival of last IDP group: NA

Have the IDPs been displaced previously?

Three main reasons preventing the majority of IDPs from returning:

Nothing

## **Mobility (returnees)**

Date of return of first returnee group: 2017-11-19 Date of return of last returnee group: 2018-04-22

Are there people displaced from this village / neighbourhood who have not returned yet? Yes

## Special needs

No. pregnant women: 10 No. breastfeeding mothers: 13

Total number of individuals with special needs: 25

Special needs include pregnant and breastfeeding women, separated, orphaned and unaccompanied children, persons with mental or physical disabilities, persons with chronic diseases or serious medical conditions and old people without caregivers.

#### **Protection**

Main security provider in the village / neighbourhood: Police militia

#### Health

Most common concern: Malaria Main provider: Government

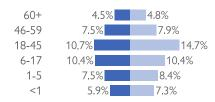
## Education

Type of facility: Formal Primary Education

Availability of learning supplies: No Availability of teachers: Yes

# No. returnees: 441 Households: 80

Reason for displacement: Conflict Origin of largest retunee group: Western Equatoria, Mvolo







# Yeri (ssid\_SS1006\_0028) Western Equatoria, Mvolo



Distance from main water source

#### <20 min walking

Water fit for human drinking

Yes

People feel safe collecting water

Yes



% collapsed or in danger of shelters\*

0-10%

Average occupants

5-6

Market access (NFIs)

Yes



Conditions of most latrines

#### Not so good

Evidence of open defecation

Yes

Hygiene promotion campaign

Yes



Access to food

#### Yes onsite

Frequency of food assistance

# Unknown

Not reported

Market access (food)

Yes



Separate male / female latrines

#### No

Toilets / bathrooms lock from inside

#### Yes

Lighting around all toilets / bathrooms

No



Access to health facility

#### Yes

Distance from health facility

## On-site (<3 km)

Exclusion from health services

None



Security provided at location

#### Yes

Common conflict-related incidents

#### No

Areas avoided by women / girls

No



Access to primary education

#### Yes

Distance to nearest education facility

<1 km

% children attending primary education

51-75%

\*The share of collapsed and in danger of collapse shelters in the figure above refers to IDP/returnee shelters only.

#### **WASH**

Connections to functioning pipelines: No

Main water purification method: None

Main water source for cooking / washing: Hand Pumps
Main water source for drinking: Hand Pumps

No. functioning boreholes: 1 Non-functioning: 1

Complaints about drinking water quality: Yes

Main problem with water: Insufficient amount

Type of toilet: Latrines No. garbage disposal points: 21

Main garbage disposal method: Burning Is solid waste a problem? Yes

#### Shelter / NFIs

Main shelter type: Tukul

Shelter materials available in nature: Poles, Rope, Grass
Shelter mat. available from local market: Poles, Bamboo, Grass

Three most needed NFIs:

Hygiene kits, Mosquito nets, Other (specify)

#### Food

Groups struggling most with food access:

Returnees, Host, community

Main source of food: Cultivation/Sale of livestock

Reason for lack of market access: NA

# Duma



NA

27



Location SSID: ssid\_SS1007\_0002

Postcode: SS100701

Accessibility: Accessible by car

Community Leader: Yes

Registration: Yes, paper-based

Who is being registered: IDPs only



Date of arrival of last IDP group:

No. IDPs: 179 Households: 35

Reason for displacement: Conflict

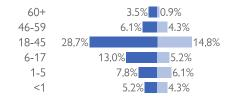
Origin of largest IDP group: Western Equatoria, Nagero Origin of 2<sup>nd</sup> largest IDP group: Western Equatoria, Nagero



Female Male

No. returnees: 115 Households: 23

Reason for displacement: Conflict Origin of largest retunee group: Western Equatoria, Nagero





Mobility (IDPs)

Date of arrival of first IDP group: NA

Have the IDPs been displaced previously? Yes

Three main reasons preventing the majority of IDPs from returning:

Lack of food, House damaged/destroyed, Lack of safety

**Mobility (returnees)** 

Date of return of first returnee group: NA

Date of return of last returnee group: NA

Are there people displaced from this village / neighbourhood who have not returned yet?

Yes

Special needs

No. pregnant women: 8 No. breastfeeding mothers:

Total number of individuals with special needs: 65

Special needs include pregnant and breastfeeding women, separated, orphaned and unaccompanied children, persons with mental or physical disabilities, persons with chronic diseases or serious medical conditions and old people without caregivers.

**Protection** 

Main security provider in the village / neighbourhood: Community Leaders

Health

Most common concern: Malaria Main provider: NGO/INGO

**Education** 

Type of facility: Temporary Learning Spaces

Availability of learning supplies: No Availability of teachers: Yes



## Duma (ssid SS1007 0002) Western Equatoria, Nagero



Distance from main water source

## >20 min walking

Water fit for human drinking

Yes

People feel safe collecting water

Yes



% collapsed or in danger of shelters\*

## Unknown Not reported

Average occupants

Unknown Not reported

Market access (NFIs)

Yes



Conditions of most latrines

### Unknown

Not reported

Evidence of open defecation

Yes

Hygiene promotion campaign

Yes



Access to food

#### Yes offsite

Frequency of food assistance

Unknown

Not reported

Market access (food)

Yes



Separate male / female latrines

#### Unknown

Not reported

Toilets / bathrooms lock from inside

#### Unknown

Not reported

Lighting around all toilets / bathrooms

Unknown

Not reported



Access to health facility

Yes

Distance from health facility

Off-site (<3 km)

Exclusion from health services

None



Security provided at location

Yes

Common conflict-related incidents

No

Areas avoided by women / girls

Yes



Access to primary education

Yes

Distance to nearest education facility

3-5 km

% children attending primary education

25-50%

\*The share of collapsed and in danger of collapse shelters in the figure above refers to IDP/returnee shelters only.

#### **WASH**

Connections to functioning pipelines: No Main water purification method: Boiling Main water source for cooking / washing: Lake/river Main water source for drinking: Lake/river

No. functioning boreholes: Non-functioning: 2

Complaints about drinking water quality: Main problem with water: NA

Type of toilet: Open defecation No. garbage disposal points: NA

Main garbage disposal method: Burning

Is solid waste a problem? No

Shelter / NFIs

Main shelter type: Tukul

Shelter materials available in nature: Rope, Grass

Shelter mat. available from local market: Bamboo, Rope, Grass

Three most needed NFIs:

Emergency shelter kits, Kitchen sets, Hygiene kits

Food

Groups struggling most with food access:

Host. community

Main source of food: Host Community Donation

Reason for lack of market access: NA

# Hai Matar



100%



Location SSID: ssid\_SS1007\_0003

Postcode: SS100702

Accessibility: Accessible by foot

Community Leader: Yes Returnees

Registration: Yes, paper-based

Who is being registered: IDPs, returnees and host community

No. IDPs: 496 Households: 92

Reason for displacement: Conflict

Origin of largest IDP group: Western Bahr El Ghazal, Wau Origin of 2<sup>nd</sup> largest IDP group: NA. NA



Female Male

No. returnees: 0 Households: 0

Reason for displacement: Conflict Origin of largest retunee group: NA

## Mobility (IDPs)

Date of arrival of first IDP group: 2015-11-03 Date of arrival of last IDP group: 2018-09-08

**IDPs** 

0%

Have the IDPs been displaced previously?

Three main reasons preventing the majority of IDPs from returning:

Accessibility, Lack of food, No livelihood

## Mobility (returnees)

Date of return of first returnee group: NA Date of return of last returnee group: NA

Are there people displaced from this village / neighbourhood who have not returned yet?

## Special needs

No. pregnant women: 31 No. breastfeeding mothers: 101

Total number of individuals with special needs: 213

Special needs include pregnant and breastfeeding women, separated, orphaned and unaccompanied children, persons with mental or physical disabilities, persons with chronic diseases or serious medical conditions and old people without caregivers.

#### **Protection**

Main security provider in the village / neighbourhood: Local Authorities

#### Health

Most common concern: Malaria Main provider: NGO/INGO

#### Education

Type of facility: Formal Primary Education

Availability of learning supplies: Yes Availability of teachers: Yes



# Hai Matar (ssid\_SS1007\_0003) Western Equatoria, Nagero



Distance from main water source

### >20 min walking

Water fit for human drinking

No

People feel safe collecting water

No



% collapsed or in danger of shelters\*

25-50%

Average occupants

1-4

Market access (NFIs)

Yes



Conditions of most latrines

#### Unknown

### Not reported

Evidence of open defecation

Yes

Hygiene promotion campaign

Yes



Access to food

#### Yes offsite

Frequency of food assistance

## Unknown

## Not reported

Market access (food)

No



Separate male / female latrines

#### Unknown

#### Not reported

Toilets / bathrooms lock from inside

#### Unknown

#### Not reported

Lighting around all toilets / bathrooms

## Unknown

Not reported



Access to health facility

#### Yes

Distance from health facility

## On-site (<3 km)

Exclusion from health services

None



Security provided at location

#### Yes

Common conflict-related incidents

#### No

Areas avoided by women / girls

Yes



Access to primary education

#### Yes

Distance to nearest education facility

#### 1-2 km

% children attending primary education

51-75%

\*The share of collapsed and in danger of collapse shelters in the figure above refers to IDP/returnee shelters only.

#### **WASH**

Connections to functioning pipelines: No

Main water purification method: Unknown

Main water source for cooking / washing: Hand Pumps
Main water source for drinking: Hand Pumps

No. functioning boreholes: 6 Non-functioning: 3

Complaints about drinking water quality: Ye

Main problem with water: Long queue

Type of toilet: Open defecation No. garbage disposal points:

Main garbage disposal method: Burning Is solid waste a problem? No

#### Shelter / NFIs

Main shelter type: Tukul

Shelter materials available in nature: Poles, Bamboo, Rope, Grass Shelter mat. available from local market: Poles, Bamboo, Rope, Grass

Three most needed NFIs:

Emergency shelter kits, Kitchen sets, Hygiene kits

#### Food

Groups struggling most with food access:

IDPs, Host, community

Main source of food: Bought with cash from market

Reason for lack of market access: Far from the village/neighbourhood

# Nakpatagura



100%



Location SSID: ssid\_SS1007\_0004

Postcode: SS100702

Accessibility: Accessible by car

Community Leader: Yes Returnees

Registration: Unknown

Who is being registered: NA

No. IDPs: 238 Households: 53

Reason for displacement: Conflict

Origin of largest IDP group: Western Equatoria, Mvolo Origin of 2<sup>nd</sup> largest IDP group: NA. NA



Female Male

No. returnees: 0 Households: 0

Reason for displacement: NA Origin of largest retunee group: NA

## Mobility (IDPs)

Date of arrival of first IDP group: 2017-01-04 Date of arrival of last IDP group: 2017-11-21

**IDPs** 

0%

Have the IDPs been displaced previously?

Three main reasons preventing the majority of IDPs from returning:

Accessibility, Lack of food, House damaged/destroyed

## Mobility (returnees)

Date of return of first returnee group: NA Date of return of last returnee group: NA

Are there people displaced from this village / neighbourhood who have not returned yet?

## Special needs

No. pregnant women: 14 No. breastfeeding mothers: 21

Total number of individuals with special needs: 71

Special needs include pregnant and breastfeeding women, separated, orphaned and unaccompanied children, persons with mental or physical disabilities, persons with chronic diseases or serious medical conditions and old people without caregivers.

#### **Protection**

Main security provider in the village / neighbourhood: Community Leaders

#### Health

Most common concern: Malaria Main provider: NGO/INGO

#### **Education**

Type of facility: Formal Primary Education

Availability of learning supplies: Unknown Availability of teachers: Yes



# Nakpatagura (ssid\_SS1007\_0004) Western Equatoria, Nagero



Distance from main water source

## >20 min walking

Water fit for human drinking

No

People feel safe collecting water

No



% collapsed or in danger of shelters\*

10-25%

Average occupants

1-4

Market access (NFIs)

Yes



Conditions of most latrines

#### Unknown

#### Not reported

Evidence of open defecation

Yes

Hygiene promotion campaign

No



Access to food

#### No

Frequency of food assistance

## Unknown

## Not reported

Market access (food)

No



Separate male / female latrines

## Unknown

Not reported Toilets / bathrooms lock from inside

No

Lighting around all toilets / bathrooms

No



Access to health facility

#### Yes

Distance from health facility

## On-site (>3 km)

Exclusion from health services

None



Security provided at location

#### Yes

Common conflict-related incidents

No

Areas avoided by women / girls

No



Access to primary education

#### Yes

Distance to nearest education facility

#### 6-10 km

% children attending primary education

51-75%

\*The share of collapsed and in danger of collapse shelters in the figure above refers to IDP/returnee shelters only.

#### **WASH**

Connections to functioning pipelines: No

Main water purification method: Boiling

Main water source for cooking / washing: Hand Pumps Main water source for drinking: Hand Pumps

No. functioning boreholes: Non-functioning: 1

Complaints about drinking water quality: Main problem with water: Too far

Type of toilet: Individual toilets No. garbage disposal points:

Main garbage disposal method: Burning

Is solid waste a problem? No

Shelter / NFIs

Main shelter type:

Shelter materials available in nature:

Poles, Bamboo, Rope, Grass

Shelter mat. available from local market:

Poles, Bamboo, Rope, Grass

NA

Three most needed NFIs:

Emergency shelter kits, Bedding sets, Hygiene kits

Tukul

#### Food

Groups struggling most with food access:

Cultivation/Sale of livestock Main source of food: Reason for lack of market access: Due to Conflict

# Basukangbi



48,1%

51.9%

34



Location SSID: ssid\_SS1008\_0003

Postcode: SS100801

Accessibility: Accessible by other means of transport

Community Leader: Yes

Registration: No

Who is being registered: NA

No. IDPs: 217 Households: 39

Reason for displacement: Conflict

Origin of largest IDP group: Western Equatoria, Nzara Origin of 2<sup>nd</sup> largest IDP group: Western Equatoria, Nzara

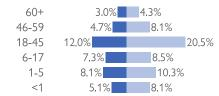


Female Male

<1 1.4% 2.3%

No. returnees: 234 Households: 42

Reason for displacement: Conflict Origin of largest retunee group: Western Equatoria, Nzara



Female Male

## Mobility (IDPs)

Date of arrival of first IDP group: Date of arrival of last IDP group: 2017-06-21 2017-06-28

**IDPs** 

Returnees

Have the IDPs been displaced previously? Unknown

Three main reasons preventing the majority of IDPs from returning:

Lack of food, House damaged/destroyed, Lack of safety

## Mobility (returnees)

Date of return of first returnee group: 2018-01-25 Date of return of last returnee group: 2018-07-07

Are there people displaced from this village / neighbourhood who have not returned yet?

## Special needs

No. pregnant women: No. breastfeeding mothers:

Total number of individuals with special needs: 68

Special needs include pregnant and breastfeeding women, separated, orphaned and unaccompanied children, persons with mental or physical disabilities, persons with chronic diseases or serious medical conditions and old people without caregivers.

#### **Protection**

Main security provider in the village / neighbourhood: Local Authorities

#### Health

Main provider: NGO/INGO Most common concern: Malaria

#### Education

Type of facility: Formal Primary Education

Availability of learning supplies: No Availability of teachers: No



## Basukangbi (ssid\_SS1008\_0003) Western Equatoria, Nzara



Distance from main water source

>20 min walking

Water fit for human drinking

No

People feel safe collecting water

No



% collapsed or in danger of shelters\*

Unknown Not reported

Average occupants

Unknown

Not reported

Market access (NFIs)

Yes



Conditions of most latrines

Unknown

Not reported

Evidence of open defecation

Yes

Hygiene promotion campaign

Unknown

Not reported



Access to food

Yes offsite

Frequency of food assistance

Unknown

Not reported

Market access (food)

Yes

\*

Separate male / female latrines

Unknown

Not reported

Toilets / bathrooms lock from inside

Unknown

Not reported

Lighting around all toilets / bathrooms

Unknown

Not reported



Access to health facility

Yes

Distance from health facility

Off-site (>3 km)

Exclusion from health services

None



Security provided at location

Yes

Common conflict-related incidents

Yes

Areas avoided by women / girls

Yes



Access to primary education

Yes

Distance to nearest education facility

>10 km

% children attending primary education

<25%

\*The share of collapsed and in danger of collapse shelters in the figure above refers to IDP/returnee shelters only.

#### **WASH**

Connections to functioning pipelines: No

Main water purification method: Boiling

Main water source for cooking / washing: Hand Pumps
Main water source for drinking: Lake/river

No. functioning boreholes: 2 Non-functioning: 1

Complaints about drinking water quality: Yes

Main problem with water: Insufficient amount

Type of toilet: Open defecation No. garbage disposal points:

Main garbage disposal method: Burning Is solid waste a problem? Yes

#### Shelter / NFIs

Main shelter type: Tukul

Shelter materials available in nature: Poles, Rope, Grass Shelter mat. available from local market: Poles, Rope, Grass

Three most needed NFIs:

Emergency shelter kits, Kitchen sets, Bedding sets

#### Food

Groups struggling most with food access:

IDPs, Returnees, Host, community

Main source of food: Bought with cash from market

Reason for lack of market access: NA

# Kapoeta





Location SSID: ssid\_SS1008\_0005

Postcode: SS100802

**IDPs** 



Accessibility: Accessible by car

Returnees 0%

Community Leader: Yes

Registration: No

Who is being registered: NA

No. IDPs: 15 Households: 4

Reason for displacement: Conflict

Origin of largest IDP group: Western Equatoria, Yambio Origin of 2<sup>nd</sup> largest IDP group:

NA. NA



Female Male

No. returnees: 0 Households: 0

Reason for displacement: NA Origin of largest retunee group: NA

Mobility (IDPs)

Date of arrival of first IDP group: 2014-01-12 Date of arrival of last IDP group:

2018-06-28

Have the IDPs been displaced previously?

Three main reasons preventing the majority of IDPs from returning:

Lack of food, Lack of safety

Mobility (returnees)

Date of return of first returnee group: NA

Date of return of last returnee group: NA

Are there people displaced from this village / neighbourhood who have not returned yet?

11

Special needs

No. pregnant women:

No. breastfeeding mothers:

Total number of individuals with special needs:

Special needs include pregnant and breastfeeding women, separated, orphaned and unaccompanied children, persons with mental or physical disabilities, persons with chronic diseases or serious medical conditions and old people without caregivers.

**Protection** 

Main security provider in the village / neighbourhood: Local Authorities

Health

Most common concern: Malaria Main provider: Government

Education

Type of facility: Formal Primary Education

Availability of learning supplies: No Availability of teachers: No



# Kapoeta (ssid SS1008 0005) Western Equatoria, Nzara



Distance from main water source

#### <20 min walking

Water fit for human drinking

No

People feel safe collecting water

No



% collapsed or in danger of shelters\*

## Unknown Not reported

Average occupants

## Unknown Not reported

Market access (NFIs)

No



Conditions of most latrines

#### Not so good

Evidence of open defecation

Yes

Hygiene promotion campaign

Yes



Access to food

#### Yes onsite

Frequency of food assistance

## Unknown

## Not reported

Market access (food)

Yes



Separate male / female latrines

No

Toilets / bathrooms lock from inside

No

Lighting around all toilets / bathrooms

No



Access to health facility

#### Yes

Distance from health facility

## On-site (<3 km)

Exclusion from health services

None



Security provided at location

#### Yes

Common conflict-related incidents

Yes

Areas avoided by women / girls

Yes



Access to primary education

#### Yes

Distance to nearest education facility

3-5 km

% children attending primary education

25-50%

\*The share of collapsed and in danger of collapse shelters in the figure above refers to IDP/returnee shelters only.

#### **WASH**

Connections to functioning pipelines: No

Main water purification method: Boiling

Main water source for cooking / washing: Hand Pumps Main water source for drinking: Hand Pumps

No. functioning boreholes:

Complaints about drinking water quality: Yes Main problem with water: Too far

Type of toilet: Latrines No. garbage disposal points:

Main garbage disposal method: Unknown

Non-functioning: 1

Is solid waste a problem? Yes

#### Shelter / NFIs

Main shelter type:

Temporary shelter (Rakooba)

Shelter materials available in nature:

Rope, Grass

Shelter mat. available from local market: Rope, Grass

Three most needed NFIs:

Emergency shelter kits, Kitchen sets, Bedding sets

#### Food

Groups struggling most with food access:

IDPs, Host, community

Main source of food:

Bought with cash from market

Reason for lack of market access:

NA

# Yabua



50%

50%



Location SSID: ssid\_SS1008\_0011

Postcode: SS100802

Accessibility: Accessible by other means of transport

Community Leader: Yes

ity Leader: Yes Returnees

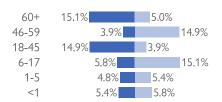
Registration: No

Who is being registered: NA

No. IDPs: 517 Households: 103

Reason for displacement: Conflict

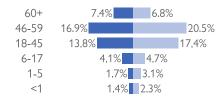
Origin of largest IDP group: Western Equatoria, Yambio Origin of 2<sup>nd</sup> largest IDP group: Western Equatoria, Yambio



Female Male

# No. returnees: 516 Households: 93

Reason for displacement: Conflict Origin of largest retunee group: Western Equatoria, Yambio





## Mobility (IDPs)

Date of arrival of first IDP group: 2017-06-13 Date of arrival of last IDP group: 2017-07-21

**IDPs** 

Have the IDPs been displaced previously?

Three main reasons preventing the majority of IDPs from returning:

Lack of food, Lack of safety, No livelihood

## Mobility (returnees)

Date of return of first returnee group: 2018-01-10 Date of return of last returnee group: 2018-08-22

Are there people displaced from this village / neighbourhood who have not returned yet?

Yes

## Special needs

No. pregnant women: 11 No. breastfeeding mothers: 21

Total number of individuals with special needs: 52

Special needs include pregnant and breastfeeding women, separated, orphaned and unaccompanied children, persons with mental or physical disabilities, persons with chronic diseases or serious medical conditions and old people without caregivers.

#### **Protection**

Main security provider in the village / neighbourhood: Local Authorities

#### Health

Most common concern: Malaria Main provider: Government

#### **Education**

Type of facility: Formal Primary Education

Availability of learning supplies: No Availability of teachers: Yes



## Yabua (ssid\_SS1008\_0011) Western Equatoria, Nzara



Distance from main water source

#### <20 min walking

Water fit for human drinking

No

People feel safe collecting water

Yes



% collapsed or in danger of shelters\*

25-50%

Average occupants

5-6

Market access (NFIs)

No



Conditions of most latrines

#### Not so good

Evidence of open defecation

Yes

Hygiene promotion campaign

Yes



Access to food

### Yes offsite

Frequency of food assistance

## Unknown Not reported

Market access (food)

Yes



Separate male / female latrines

No

Toilets / bathrooms lock from inside

No

Lighting around all toilets / bathrooms

No



Access to health facility

Yes

Distance from health facility

On-site (<3 km)

Exclusion from health services

None



Security provided at location

Yes

Common conflict-related incidents

Yes

Areas avoided by women / girls

Yes



Access to primary education

Yes

Distance to nearest education facility

6-10 km

% children attending primary education

<25%

\*The share of collapsed and in danger of collapse shelters in the figure above refers to IDP/returnee shelters only.

#### **WASH**

Connections to functioning pipelines: No

Main water purification method: Boiling

Main water source for cooking / washing: Hand Pumps
Main water source for drinking: Hand Pumps

No. functioning boreholes: 2 Non-functioning: 1

Complaints about drinking water quality: Ye

Main problem with water: Odor/smell

Type of toilet: Latrines No. garbage disposal points: 14

Main garbage disposal method: Burning Is solid waste a problem? Yes

#### Shelter / NFIs

Main shelter type: Tukul

Shelter materials available in nature: Poles, Rope, Grass
Shelter mat. available from local market: Poles, Bamboo, Rope

Three most needed NFIs:

Emergency shelter kits, Kitchen sets, Bedding sets

#### Food

Groups struggling most with food access:

IDPs, Returnees, Host, community

Main source of food: Bought with cash from market

Reason for lack of market access: NA

210

# Ringasi





Location SSID: ssid\_SS1008\_0007

Postcode: SS100803

Accessibility: Accessible by other means of transport

Community Leader: Yes

Registration: Yes, paper-based

Who is being registered: IDPs and returnees

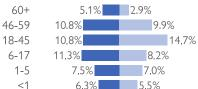
60,5% **IDPs** 39.5% Returnees

No. IDPs: 415 Households: 75

Reason for displacement: Conflict

Origin of largest IDP group: Western Equatoria, Nzara Origin of 2<sup>nd</sup> largest IDP group:

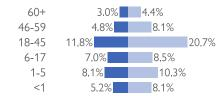
NA. NA



Female Male

No. returnees: 271 Households: 49

Reason for displacement: Conflict Origin of largest retunee group: Western Equatoria, Nzara



Female Male

## Mobility (IDPs)

Date of arrival of first IDP group: 2017-01-21 Date of arrival of last IDP group: 2017-06-23

Have the IDPs been displaced previously?

Three main reasons preventing the majority of IDPs from returning:

Lack of food, House damaged/destroyed, Lack of safety

## Mobility (returnees)

Date of return of first returnee group: 2018-06-05 Date of return of last returnee group: 2018-10-17

Are there people displaced from this village / neighbourhood who have not returned yet? Yes

## Special needs

No. pregnant women: 15 No. breastfeeding mothers: 17

Total number of individuals with special needs: 46

Special needs include pregnant and breastfeeding women, separated, orphaned and unaccompanied children, persons with mental or physical disabilities, persons with chronic diseases or serious medical conditions and old people without caregivers.

#### **Protection**

Main security provider in the village / neighbourhood: Local Authorities

#### Health

Most common concern: Malaria Main provider: NGO/INGO

#### Education

Type of facility: Formal Primary Education

Availability of learning supplies: No Availability of teachers: Yes



# Ringasi (ssid\_SS1008\_0007) Western Equatoria, Nzara



Distance from main water source

## >20 min walking

Water fit for human drinking

No

People feel safe collecting water

No



% collapsed or in danger of shelters\*

## Unknown Not reported

Average occupants

# Unknown

Not reported Market access (NFIs)

Yes



Conditions of most latrines

### Unknown

Not reported

Evidence of open defecation

Yes

Hygiene promotion campaign

Yes



Access to food

#### Yes offsite

Frequency of food assistance

#### Unknown

Not reported

Market access (food)

Yes



Separate male / female latrines

#### Unknown

## Not reported

Toilets / bathrooms lock from inside

#### Unknown

#### Not reported

Lighting around all toilets / bathrooms

Unknown

Not reported



Access to health facility

#### Yes

Distance from health facility

## Off-site (>3 km)

Exclusion from health services

None



Security provided at location

#### Yes

Common conflict-related incidents

#### Yes

Areas avoided by women / girls

Yes



Access to primary education

#### Yes

Distance to nearest education facility

#### 6-10 km

% children attending primary education

<25%

\*The share of collapsed and in danger of collapse shelters in the figure above refers to IDP/returnee shelters only.

#### **WASH**

Connections to functioning pipelines: No

Main water purification method: Boiling

Main water source for cooking / washing: Hand Pumps
Main water source for drinking: Hand Pumps

No. functioning boreholes: 1 Non-functioning: 1

Complaints about drinking water quality: Yes

Main problem with water: Insufficient amount

Type of toilet: Open defecation No. garbage disposal points:

Main garbage disposal method: Burning Is solid waste a problem? Yes

#### Shelter / NFIs

Main shelter type: Tukul

Shelter materials available in nature: Poles, Rope, Grass Shelter mat. available from local market: Poles, Rope, Grass

Three most needed NFIs:

Emergency shelter kits, Kitchen sets, Bedding sets

#### Food

Groups struggling most with food access:

IDPs, Returnees, Host, community

Main source of food: Bought

Bought with cash from market

Reason for lack of market access: NA

# Sakure



55%



Location SSID: ssid\_SS1008\_0008

Postcode: SS100804

Accessibility: Accessible by other means of transport

Community Leader: Yes

Returnees

**IDPs** 



Registration: Yes, paper-based

Who is being registered: IDPs only

No. IDPs: 224 Households: 39

Reason for displacement: Conflict

Origin of largest IDP group: Western Equatoria, Yambio Origin of 2<sup>nd</sup> largest IDP group:

NA. NA



Mobility (IDPs)

Date of arrival of first IDP group: 2013-06-15

Date of arrival of last IDP group:

2018-06-27

Have the IDPs been displaced previously?

Three main reasons preventing the majority of IDPs from returning:

Lack of food, House damaged/destroyed, Lack of safety

Mobility (returnees)

Date of return of first returnee group: NA

Date of return of last returnee group: NA

Are there people displaced from this village / neighbourhood who have not returned yet?

Special needs

No. pregnant women:

No. breastfeeding mothers:

Total number of individuals with special needs: 30

Special needs include pregnant and breastfeeding women, separated, orphaned and unaccompanied children, persons with mental or physical disabilities, persons with chronic diseases or serious medical conditions and old people without caregivers.

**Protection** 

Main security provider in the village / neighbourhood: Local Authorities

Health

Most common concern: Malaria Main provider: NGO/INGO

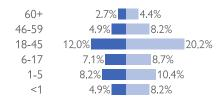
Education

Type of facility: Formal Primary Education

Availability of learning supplies: Yes Availability of teachers: Yes

## No. returnees: 183 Households: 32

Reason for displacement: Conflict Origin of largest retunee group: Western Equatoria, Nzara







### Sakure (ssid\_SS1008\_0008) Western Equatoria, Nzara



Distance from main water source

#### <20 min walking

Water fit for human drinking

No

People feel safe collecting water

No



% collapsed or in danger of shelters\*

## Unknown Not reported

Average occupants

#### Unknown Not reported

Market access (NFIs)

No



Conditions of most latrines

#### Not so good

Evidence of open defecation

Yes

Hygiene promotion campaign

Yes



Access to food

#### Yes offsite

Frequency of food assistance

## Unknown

Not reported

Market access (food)

No



Separate male / female latrines

No

Toilets / bathrooms lock from inside

No

Lighting around all toilets / bathrooms

No



Access to health facility

#### Yes

Distance from health facility

#### On-site (>3 km)

Exclusion from health services

**Returnees Host Community** 



Security provided at location

#### Yes

Common conflict-related incidents

#### Yes

Areas avoided by women / girls

Yes



Access to primary education

#### Yes

Distance to nearest education facility

3-5 km

% children attending primary education

<25%

\*The share of collapsed and in danger of collapse shelters in the figure above refers to IDP/returnee shelters only.

#### **WASH**

Connections to functioning pipelines: No
Main water purification method: Boiling

Main water source for cooking / washing: Hand Pumps
Main water source for drinking: Hand Pumps

No. functioning boreholes: 2 Non-functioning: 2

Complaints about drinking water quality: Yes

Main problem with water: Too far

Type of toilet: Latrines No. garbage disposal points: (

Main garbage disposal method: Burning Is solid waste a problem? Yes

#### Shelter / NFIs

Main shelter type: Temporary shelter (Rakooba)

Shelter materials available in nature: Poles, Rope, Grass Shelter mat. available from local market: Poles, Rope, Grass

Three most needed NFIs:

Emergency shelter kits, Kitchen sets, Bedding sets

#### Food

Groups struggling most with food access: IDPs

Main source of food: Bought with cash from market Reason for lack of market access: Due to Conflict

# Sangua



2016-08-05



Location SSID: ssid\_SS1008\_0009

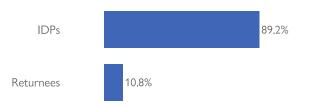
Postcode: SS100805

Accessibility: Accessible by car

Community Leader: Yes

Registration: Yes, paper-based

Who is being registered: IDPs and returnees



No. IDPs: 831 Households: 151

Reason for displacement: Conflict

Origin of largest IDP group: Western Equatoria, Yambio Origin of 2<sup>nd</sup> largest IDP group: Western Equatoria, Nzara





No. returnees: 101 Households: 18

Reason for displacement: Conflict Origin of largest retunee group: Western Equatoria, Nzara





Mobility (IDPs)

Date of arrival of first IDP group: 2013-05-17

Have the IDPs been displaced previously?

Three main reasons preventing the majority of IDPs from returning: Lack of food, House damaged/destroyed, Lack of safety

Mobility (returnees)

Date of return of first returnee group: 2016-11-08

Date of return of last returnee group: 2018-09-09

Date of arrival of last IDP group:

Are there people displaced from this village / neighbourhood who have not returned yet? Yes

Special needs

No. pregnant women:

No. breastfeeding mothers:

Total number of individuals with special needs: 45

Special needs include pregnant and breastfeeding women, separated, orphaned and unaccompanied children, persons with mental or physical disabilities, persons with chronic diseases or serious medical conditions and old people without caregivers.

**Protection** 

Main security provider in the village / neighbourhood: Community Leaders

Health

Most common concern: Malaria Main provider: NGO/INGO

Education

Type of facility: Formal Primary Education

Availability of learning supplies: No Availability of teachers: Yes



## Sangua (ssid\_SS1008\_0009) Western Equatoria, Nzara



Distance from main water source

#### <20 min walking

Water fit for human drinking

No

People feel safe collecting water

No



% collapsed or in danger of shelters\*

### Unknown

Not reported

Average occupants

#### Unknown Not reported

Market access (NFIs)

No



Conditions of most latrines

#### Not so good

Evidence of open defecation

#### Yes

Hygiene promotion campaign

Yes



Access to food

#### Yes onsite

Frequency of food assistance

### Unknown

Not reported

Market access (food)

No



Separate male / female latrines

#### No

Toilets / bathrooms lock from inside

No

Lighting around all toilets / bathrooms

No



Access to health facility

#### Yes

Distance from health facility

#### On-site (>3 km)

Exclusion from health services

**Host Community** 



Security provided at location

#### Yes

Common conflict-related incidents

#### Yes

Areas avoided by women / girls

Yes



Access to primary education

#### Yes

Distance to nearest education facility

3-5 km

% children attending primary education

25-50%

\*The share of collapsed and in danger of collapse shelters in the figure above refers to IDP/returnee shelters only.

#### **WASH**

Connections to functioning pipelines: No

Main water purification method: Boiling

Main water source for cooking / washing: Hand Pumps

Main water source for drinking: Spring

No. functioning boreholes: 3 Non-functioning: 1

Complaints about drinking water quality: Yes

Main problem with water: Too far

Type of toilet: Latrines No. garbage disposal points:

Main garbage disposal method: Burning Is solid waste a problem? Yes

#### Shelter / NFIs

Main shelter type: Temporary shelter (Rakooba)

Shelter materials available in nature: Poles, Bamboo, Grass
Shelter mat. available from local market: Poles, Rope, Grass

Three most needed NFIs:

Emergency shelter kits, Kitchen sets, Mosquito nets

#### Food

Groups struggling most with food access: IDPs, Returnees

Main source of food: Bought with cash from market

Reason for lack of market access: Due to Conflict

## Digimo





Location SSID: ssid\_SS1009\_0001

Postcode: SS100901 **IDPs** 0%

Accessibility: Accessible by car

Community Leader: No 100% Returnees

Registration: No

Who is being registered: NA

No. IDPs: 0

Reason for displacement: NA

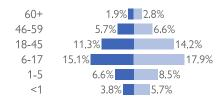
NA. NA

## Households: 0

Origin of largest IDP group: NA. NA Origin of 2<sup>nd</sup> largest IDP group:

No. returnees: 106 Households: 21

Reason for displacement: Conflict Origin of largest retunee group: Western Equatoria, Tambura



Female Male

Mobility (IDPs)

Date of arrival of first IDP group: Date of arrival of last IDP group: NA

Have the IDPs been displaced previously? No

Three main reasons preventing the majority of IDPs from returning:

House damaged/destroyed

Mobility (returnees)

Date of return of first returnee group: 2018-01-16 Date of return of last returnee group: 2018-08-22

Are there people displaced from this village / neighbourhood who have not returned yet? Yes

Special needs

No. breastfeeding mothers: No. pregnant women:

Total number of individuals with special needs: 20

Special needs include pregnant and breastfeeding women, separated, orphaned and unaccompanied children, persons with mental or physical disabilities, persons with chronic diseases or serious medical conditions and old people without caregivers.

**Protection** 

Main security provider in the village / neighbourhood: Community Leaders

Health

Most common concern: Malaria Main provider: Government

Education

Type of facility: Formal Primary Education

Availability of learning supplies: No Availability of teachers: No



## Digimo (ssid\_SS1009\_0001) Western Equatoria, Tambura



Distance from main water source

#### >20 min walking

Water fit for human drinking

Yes

People feel safe collecting water

Yes



% collapsed or in danger of shelters\*

## Unknown Not reported

Average occupants

#### Unknown Not reported

Market access (NFIs)

No



Conditions of most latrines

#### Unknown

Not reported

Evidence of open defecation

Yes

Hygiene promotion campaign

Access to food

No

Yes onsite

Unknown

Not reported

Yes

Frequency of food assistance

Market access (food)



Access to health facility

#### Yes

Separate male / female latrines

Unknown

Not reported

Toilets / bathrooms lock from inside

Unknown

Not reported

Unknown

Not reported

Lighting around all toilets / bathrooms

Distance from health facility

On-site (>3 km)

Exclusion from health services

None



Security provided at location

#### Yes

Common conflict-related incidents

No

Areas avoided by women / girls

Yes



Access to primary education

#### Yes

Distance to nearest education facility

1-2 km

% children attending primary education

51-75%

\*The share of collapsed and in danger of collapse shelters in the figure above refers to IDP/returnee shelters only.

#### **WASH**

Connections to functioning pipelines: No

Main water purification method: Unknown

Main water source for cooking / washing: Hand Pumps

Main water source for drinking: Hand Pumps

No. functioning boreholes: 2 Non-functioning: 0

Complaints about drinking water quality: Yes

Main problem with water: Odor/smell

Type of toilet: Open defecation No. garbage disposal points:

Main garbage disposal method: No waste disposal Is solid waste a problem? Yes

#### Shelter / NFIs

Main shelter type: Tukul

Shelter materials available in nature: Poles, Bamboo, Rope, Grass

Shelter mat. available from local market:

Poles, Bamboo, Rope, Grass

Three most needed NFIs:

Kitchen sets, Bedding sets, Hygiene kits

#### Food

Groups struggling most with food access:

Returnees, Host, community

Main source of food: Cultivation/Sale of livestock

Reason for lack of market access: NA

218

# **Dingimo**

IOM DISPLACEMENT TRACKING MATRIX SOUTH SUDAN



Location SSID: ssid\_SS1009\_0002

Postcode: SS100901 IDPs 0%

Accessibility: Accessible by car

Community Leader: No Returnees 100%

Registration: No

Who is being registered: NA

No. IDPs: 0 Households: 0

Reason for displacement: NA

Origin of largest IDP group:

NA, NA

Origin of 2<sup>nd</sup> largest IDP group:

NA, NA

Mobility (IDPs)

Date of arrival of first IDP group: NA Date of arrival of last IDP group: NA

Have the IDPs been displaced previously?

No

Three main reasons preventing the majority of IDPs from returning:

House damaged/destroyed

**Mobility (returnees)** 

Date of return of first returnee group: 2018-05-09 Date of return of last returnee group: 2018-08-22

Are there people displaced from this village / neighbourhood who have not returned yet?

Yes

Special needs

No. pregnant women: 11 No. breastfeeding mothers: 19

Total number of individuals with special needs: 44

Special needs include pregnant and breastfeeding women, separated, orphaned and unaccompanied children, persons with mental or physical disabilities, persons with chronic diseases or serious medical conditions and old people without caregivers.

**Protection** 

Main security provider in the village / neighbourhood: Local Authorities

Health

Most common concern: Malaria Main provider: Government

**Education** 

Type of facility: Formal Primary Education

Availability of learning supplies: Yes Availability of teachers: Yes

## No. returnees: 303 Households: 60

Reason for displacement: Conflict Origin of largest retunee group: Central African Republic







### Dingimo (ssid\_SS1009\_0002) Western Equatoria, Tambura



Distance from main water source

#### >20 min walking

Water fit for human drinking

Yes

People feel safe collecting water

Yes



% collapsed or in danger of shelters\*

## Unknown Not reported

Average occupants

Unknown

Not reported

Market access (NFIs)

No



Conditions of most latrines

#### Unknown

#### Not reported

Evidence of open defecation

No

Hygiene promotion campaign

Yes



Access to food

#### Yes onsite

Frequency of food assistance

#### Unknown

#### Not reported

Market access (food)

Yes



Separate male / female latrines

### Unknown

Not reported
Toilets / bathrooms lock from inside

No

Lighting around all toilets / bathrooms

No



Access to health facility

#### Yes

Distance from health facility

On-site (<3 km)

Exclusion from health services

None



Security provided at location

#### Yes

Common conflict-related incidents

No

Areas avoided by women / girls

No



Access to primary education

#### Yes

Distance to nearest education facility

1-2 km

% children attending primary education

51-75%

\*The share of collapsed and in danger of collapse shelters in the figure above refers to IDP/returnee shelters only.

#### **WASH**

Connections to functioning pipelines: No

Main water purification method: Unknown

Main water source for cooking / washing: Protected well

Main water source for drinking: Protected well

No. functioning boreholes: 0 Non-functioning: 0

Complaints about drinking water quality: No Main problem with water: NA

Type of toilet: Individual toilets No. garbage disposal points:

Main garbage disposal method: Burning

Is solid waste a problem? Yes

Shelter / NFIs

Main shelter type:

Concret walls

Shelter materials available in nature:

Poles, Bamboo, Rope, Grass

Shelter mat. available from local market:

Poles, Bamboo, Rope, Grass

Three most needed NFIs:

Kitchen sets, Bedding sets, Hygiene kits

Food

Groups struggling most with food access:

Returnees, Host, community

Main source of food: Cultivation/Sale of livestock

Reason for lack of market access: N

## Mupoi Center





Location SSID: ssid\_SS1009\_0009

Postcode: SS100902

**IDPs** 



Accessibility: Accessible by other means of transport

Community Leader: Yes

Returnees

0%

Registration: Yes, biometric

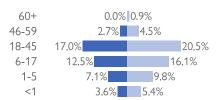
Who is being registered: IDPs only

No. IDPs: 112 Households: 20

Reason for displacement: Conflict

Origin of largest IDP group: Western Equatoria, Nagero Origin of 2<sup>nd</sup> largest IDP group:

NA. NA



Female Male

No. returnees: 0 Households: 0

Reason for displacement: NA Origin of largest retunee group: NA

Mobility (IDPs)

Date of arrival of first IDP group: 2016-09-11

Date of arrival of last IDP group:

2017-01-27

Have the IDPs been displaced previously?

Three main reasons preventing the majority of IDPs from returning: Lack of food, No livelihood, Basic infrastructures damaged/flooded

Mobility (returnees)

Date of return of first returnee group: NA

Date of return of last returnee group: NA

Are there people displaced from this village / neighbourhood who have not returned yet?

Special needs

No. pregnant women:

No. breastfeeding mothers:

Total number of individuals with special needs: 31

Special needs include pregnant and breastfeeding women, separated, orphaned and unaccompanied children, persons with mental or

physical disabilities, persons with chronic diseases or serious medical conditions and old people without caregivers.

**Protection** 

Main security provider in the village / neighbourhood: Local Authorities

Health

Most common concern: Malaria Main provider: Government

Education

Type of facility: Formal Primary Education

Availability of learning supplies: Yes Availability of teachers: Yes



## Mupoi Center (ssid\_SS1009\_0009) Western Equatoria, Tambura



Distance from main water source

#### <20 min walking

Water fit for human drinking

Yes

People feel safe collecting water

Yes



% collapsed or in danger of shelters\*

0-10%

Average occupants

5-6

Market access (NFIs)

Yes



Conditions of most latrines

#### Unknown

#### Not reported

Evidence of open defecation

No

Hygiene promotion campaign

No



Access to food

#### Yes onsite

Frequency of food assistance

#### Unknown

#### Not reported

Market access (food)

Yes



Separate male / female latrines

#### Unknown

#### Not reported Toilets / bathrooms lock from inside

No

Lighting around all toilets / bathrooms

No



Access to health facility

#### Yes

Distance from health facility

#### Off-site (>3 km)

Exclusion from health services

None

Shelter / NFIs

Food

Main shelter type:

Three most needed NFIs:



Security provided at location

#### Yes

Common conflict-related incidents

No

Areas avoided by women / girls

No



Access to primary education

#### Yes

Distance to nearest education facility

1-2 km

% children attending primary education

<25%

Temporary shelter (Rakooba)

Shelter mat. available from local market: Poles, Bamboo, Rope, Grass

\*The share of collapsed and in danger of collapse shelters in the figure above refers to IDP/returnee shelters only.

#### **WASH**

Connections to functioning pipelines: No

Main water purification method: None

Main water source for cooking / washing: Hand Pumps Main water source for drinking: Hand Pumps

No. functioning boreholes: Non-functioning: 0

Complaints about drinking water quality: Yes

Main problem with water: Insufficient amount

No. garbage disposal points: Type of toilet: Individual toilets

Main garbage disposal method: Burning

Is solid waste a problem? No

Groups struggling most with food access:

Shelter materials available in nature:

IDPs, Host, community

Poles, Bamboo, Rope, Grass

Bought with cash from market Main source of food:

Emergency shelter kits, Kitchen sets, Hygiene kits

Reason for lack of market access: NA

# Seneguse





Location SSID: ssid\_SS1009\_0013

Postcode: SS100902

**IDPs** 

0%



Accessibility: Accessible by other means of transport

Community Leader: Yes Returnees

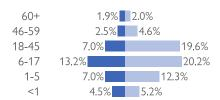
Registration: Yes, paper-based

Who is being registered: IDPs only

No. IDPs: 1600 Households: 320

Reason for displacement: Conflict

Origin of largest IDP group: Western Equatoria, Yambio Origin of 2<sup>nd</sup> largest IDP group: NA. NA





Mobility (IDPs)

Date of arrival of first IDP group: NA Date of arrival of last IDP group: NA

Have the IDPs been displaced previously?

Three main reasons preventing the majority of IDPs from returning:

NA

**Mobility (returnees)** 

Date of return of first returnee group: NA Date of return of last returnee group: NA

Are there people displaced from this village / neighbourhood who have not returned yet?

Special needs

No. pregnant women: 20 No. breastfeeding mothers: 50

Total number of individuals with special needs: 227

Special needs include pregnant and breastfeeding women, separated, orphaned and unaccompanied children, persons with mental or physical disabilities, persons with chronic diseases or serious medical conditions and old people without caregivers.

**Protection** 

Main security provider in the village / neighbourhood: Community Leaders

Health

Most common concern: Diarrhea Main provider: Government

**Education** 

Type of facility: Formal Primary Education

Availability of learning supplies: Yes Availability of teachers: Yes

## No. returnees: 0 Households: 0

Reason for displacement: NA Origin of largest retunee group: NA



## Seneguse (ssid\_SS1009\_0013) Western Equatoria, Tambura



Distance from main water source

#### >20 min walking

Water fit for human drinking

Yes

People feel safe collecting water

No



% collapsed or in danger of shelters\*

>75%

Average occupants

5-6

Market access (NFIs)

Yes



Conditions of most latrines

#### Not so good

Evidence of open defecation

No

Hygiene promotion campaign

No



Access to food

#### Yes onsite

Frequency of food assistance

### Unknown

Not reported

Market access (food)

Yes



Separate male / female latrines

No

Toilets / bathrooms lock from inside

No

Lighting around all toilets / bathrooms

No



Access to health facility

Yes

Distance from health facility

Off-site (>3 km)

Exclusion from health services

None



Security provided at location

Yes

Common conflict-related incidents

Yes

Areas avoided by women / girls

No



Access to primary education

Yes

Distance to nearest education facility

3-5 km

% children attending primary education

25-50%

#### **WASH**

Connections to functioning pipelines: No Main water purification method: None

Main water source for cooking / washing: Unprotected well
Main water source for drinking: Unprotected well

No. functioning boreholes: 0 Non-functioning: 0

Complaints about drinking water quality: Yes

Main problem with water: Insufficient amount

Type of toilet: Latrines No. garbage disposal points:

Main garbage disposal method: Burning Is solid waste a problem? No

#### Shelter / NFIs

Main shelter type: Temporary shelter (Rakooba)

Shelter materials available in nature: Poles, Rope, Grass Shelter mat. available from local market: Poles, Rope, Grass

Three most needed NFIs:

Emergency shelter kits, Kitchen sets, Child Clothing

#### Food

Groups struggling most with food access:

IDPs, Host, community

Main source of food: Cultivation/Sale of livestock

Reason for lack of market access: N

<sup>\*</sup>The share of collapsed and in danger of collapse shelters in the figure above refers to IDP/returnee shelters only.

## Hai Gaididi





Location SSID: ssid\_SS1009\_0003

Postcode: SS100904 **IDPs** 0%

Accessibility: Accessible by car

Community Leader: Yes 100% Returnees

Registration: Yes, paper-based

Who is being registered: Returnees only

No. IDPs: 0 Households: 0

Reason for displacement: NA

Origin of largest IDP group:

NA. NA

Origin of 2<sup>nd</sup> largest IDP group:

NA. NA

## Mobility (IDPs)

Date of arrival of first IDP group: Date of arrival of last IDP group: NA

Have the IDPs been displaced previously? No

Three main reasons preventing the majority of IDPs from returning:

Accessibility, Lack of food, House damaged/destroyed

#### Mobility (returnees)

Date of return of first returnee group: NA Date of return of last returnee group: NA

Are there people displaced from this village / neighbourhood who have not returned yet?

Special needs

No. pregnant women: 42 No. breastfeeding mothers: 30

Total number of individuals with special needs: 86

Special needs include pregnant and breastfeeding women, separated, orphaned and unaccompanied children, persons with mental or physical disabilities, persons with chronic diseases or serious medical conditions and old people without caregivers.

**Protection** 

Main security provider in the village / neighbourhood: Local Authorities

Health

Most common concern: Malaria Main provider: Government

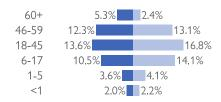
Education

Type of facility: Formal Primary Education

Availability of learning supplies: No Availability of teachers: Yes

### No. returnees: 7992 Households: 1453

Reason for displacement: Conflict Origin of largest retunee group: Central African Republic







## Hai Gaididi (ssid SS1009 0003) Western Equatoria, Tambura



Distance from main water source

#### <20 min walking

Water fit for human drinking

Yes

People feel safe collecting water

Yes



% collapsed or in danger of shelters\*

#### Unknown Not reported

Average occupants

### Unknown

Not reported Market access (NFIs)

Yes



Conditions of most latrines

#### Unknown

Not reported

Evidence of open defecation

Yes

Hygiene promotion campaign

Yes



Access to food

#### Yes onsite

Frequency of food assistance

#### Unknown

#### Not reported

Market access (food)

Yes



Separate male / female latrines

#### Unknown

#### Not reported

Toilets / bathrooms lock from inside

#### Unknown

#### Not reported

Lighting around all toilets / bathrooms

#### Unknown

Not reported



Access to health facility

#### Yes

Distance from health facility

#### On-site (<3 km)

Exclusion from health services

None



Security provided at location

#### Yes

Common conflict-related incidents

No

Areas avoided by women / girls

No



Access to primary education

#### Yes

Distance to nearest education facility

#### 1-2 km

% children attending primary education

>75%

\*The share of collapsed and in danger of collapse shelters in the figure above refers to IDP/returnee shelters only.

#### **WASH**

Connections to functioning pipelines: No

Main water purification method: Unknown

Main water source for cooking / washing: Hand Pumps Main water source for drinking: Hand Pumps

No. functioning boreholes: Non-functioning: 4

Complaints about drinking water quality: Main problem with water: NA

Type of toilet: Open defecation No. garbage disposal points:

Main garbage disposal method: Unknown

Is solid waste a problem? Unknown

## Shelter / NFIs

Main shelter type: Temporary shelter (Rakooba)

Shelter materials available in nature:

Poles, Bamboo, Rope, Grass

Shelter mat. available from local market: Poles, Bamboo, Rope, Grass

Three most needed NFIs:

Emergency shelter kits, Kitchen sets, Hygiene kits

#### Food

Groups struggling most with food access:

Returnees, Host, community

Main source of food:

Cultivation/Sale of livestock

Reason for lack of market access:

## Hai Matar





Location SSID: ssid\_SS1009\_0004

Postcode: SS100904 IDPs 0%

Accessibility: Accessible by car

Community Leader: Yes Returnees 100%

Registration: Yes, paper-based

Who is being registered: Returnees only

No. IDPs: 0 Households: 0

Reason for displacement: NA

Origin of largest IDP group:

NA, NA

Origin of 2<sup>nd</sup> largest IDP group:

NA, NA

No. returnees: 4009 Households: 728

Reason for displacement: Conflict Origin of largest retunee group: Western Equatoria, Tambura





Mobility (IDPs)

Date of arrival of first IDP group: NA Date of arrival of last IDP group: NA

Have the IDPs been displaced previously? No

Three main reasons preventing the majority of IDPs from returning:

Accessibility, Lack of food, House damaged/destroyed

Mobility (returnees)

Date of return of first returnee group: NA Date of return of last returnee group: NA

Are there people displaced from this village / neighbourhood who have not returned yet?

Yes

Special needs

No. pregnant women: 20 No. breastfeeding mothers: 35

Total number of individuals with special needs: 67

Special needs include pregnant and breastfeeding women, separated, orphaned and unaccompanied children, persons with mental or physical disabilities, persons with chronic diseases or serious medical conditions and old people without caregivers.

**Protection** 

Main security provider in the village / neighbourhood: Local Authorities

Health

Most common concern: Malaria Main provider: Government

**Education** 

Type of facility: Formal Primary Education

Availability of learning supplies: No Availability of teachers: Yes



### Hai Matar (ssid SS1009 0004) Western Equatoria, Tambura



Distance from main water source

#### >20 min walking

Water fit for human drinking

Yes

People feel safe collecting water

Yes



% collapsed or in danger of shelters\*

#### Unknown Not reported

Average occupants

#### Unknown

Not reported

Market access (NFIs)

No



Conditions of most latrines

#### Unknown

Not reported

Evidence of open defecation

Yes

Hygiene promotion campaign

Yes



Access to food

#### Yes onsite

Frequency of food assistance

#### Unknown

Not reported

Market access (food)

Yes



Separate male / female latrines

#### Unknown

#### Not reported

Toilets / bathrooms lock from inside

#### Unknown

#### Not reported

Lighting around all toilets / bathrooms

Unknown

Not reported



Access to health facility

#### Yes

Distance from health facility

On-site (<3 km)

Exclusion from health services

None



Security provided at location

#### Yes

Common conflict-related incidents

No

Areas avoided by women / girls

No



Access to primary education

#### Yes

Distance to nearest education facility

1-2 km

% children attending primary education

51-75%

\*The share of collapsed and in danger of collapse shelters in the figure above refers to IDP/returnee shelters only.

#### **WASH**

Connections to functioning pipelines: No

Main water purification method: Boiling

Main water source for cooking / washing: Protected well Main water source for drinking: Protected well

No. functioning boreholes: Non-functioning: 3

Complaints about drinking water quality: No Main problem with water: NA

Type of toilet: Open defecation No. garbage disposal points:

Main garbage disposal method: Burning

Is solid waste a problem? No

#### Shelter / NFIs

Main shelter type: Concret walls

Shelter materials available in nature: Poles, Bamboo, Rope, Grass Shelter mat. available from local market: Poles, Bamboo, Rope, Grass

Three most needed NFIs:

Kitchen sets, Hygiene kits, Child Clothing

#### Food

Groups struggling most with food access:

Returnees, Host, community

Cultivation/Sale of livestock Main source of food:

Reason for lack of market access:

# Mangburu



2016-07-01



Location SSID: ssid SS1009 0007

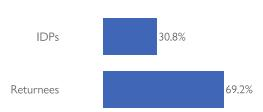
Postcode: SS100905

Accessibility: Accessible by car

Community Leader: Yes

Registration: No

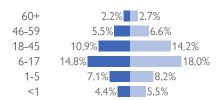
Who is being registered: NA



No. IDPs: 183 Households: 33

Reason for displacement: Conflict

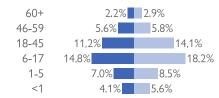
Origin of largest IDP group: Western Equatoria, Nagero Origin of 2<sup>nd</sup> largest IDP group: Western Equatoria, Nagero



Female Male

No. returnees: 412 Households: 74

Reason for displacement: Conflict Origin of largest retunee group: Western Equatoria, Tambura





Mobility (IDPs)

Date of arrival of first IDP group: 2013-08-18

Have the IDPs been displaced previously?

Three main reasons preventing the majority of IDPs from returning:

House damaged/destroyed, Lack of safety, No livelihood

Mobility (returnees)

Date of return of first returnee group: 2017-01-21

Date of return of last returnee group: 2016-05-18

Date of arrival of last IDP group:

Are there people displaced from this village / neighbourhood who have not returned yet? Yes

Special needs

No. pregnant women:

11

No. breastfeeding mothers:

19

Total number of individuals with special needs: 40

Special needs include pregnant and breastfeeding women, separated, orphaned and unaccompanied children, persons with mental or physical disabilities, persons with chronic diseases or serious medical conditions and old people without caregivers.

**Protection** 

Main security provider in the village / neighbourhood: Community Leaders

Health

Most common concern: Malaria Main provider: NGO/INGO

Education

Type of facility: Formal Primary Education

Availability of learning supplies: No Availability of teachers: Yes



## Mangburu (ssid\_SS1009\_0007) Western Equatoria, Tambura



Distance from main water source

#### >20 min walking

Water fit for human drinking

No

People feel safe collecting water

No



% collapsed or in danger of shelters\*

## Unknown Not reported

Average occupants

#### Unknown

Not reported

Market access (NFIs)

Yes



Conditions of most latrines

#### Unknown

#### Not reported

Evidence of open defecation

No

Hygiene promotion campaign

No



Access to food

#### Yes offsite

Frequency of food assistance

#### Unknown

#### Not reported

Market access (food)

Yes



Separate male / female latrines

#### Unknown

Not reported
Toilets / bathrooms lock from inside

No

Lighting around all toilets / bathrooms

No



Access to health facility

#### Yes

Distance from health facility

#### Off-site (>3 km)

Exclusion from health services

None



Security provided at location

#### Yes

Common conflict-related incidents

No

Areas avoided by women / girls

Yes



Access to primary education

#### Yes

Distance to nearest education facility

1-2 km

% children attending primary education

51-75%

\*The share of collapsed and in danger of collapse shelters in the figure above refers to IDP/returnee shelters only.

#### **WASH**

Connections to functioning pipelines: No

Main water purification method: Unknown

Main water source for cooking / washing: Protected well

Main water source for drinking: Protected well

No. functioning boreholes: 1 Non-functioning: 0

Complaints about drinking water quality: Yes

Main problem with water: Insufficient amount

Type of toilet: Individual toilets No. garbage disposal points:

Main garbage disposal method: Burning Is solid waste a problem? Yes

#### Shelter / NFIs

Main shelter type: Temporary shelter (Rakooba)

Shelter materials available in nature: Poles, Bamboo, Rope, Grass Shelter mat. available from local market: Poles, Bamboo, Rope, Grass

Three most needed NFIs:

Kitchen sets, Bedding sets, Adult Clothing

#### Food

Groups struggling most with food access:

IDPs, Host, community

Main source of food: Bought with cash from market

Reason for lack of market access:

NΑ

## **Nazereda**





Location SSID: ssid\_SS1009\_0010

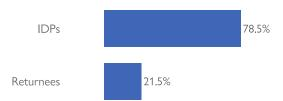
Postcode: SS100905

Accessibility: Accessible by other means of transport

Community Leader: Yes

Registration: Yes, paper-based

Who is being registered: IDPs and returnees



No. IDPs: 1060 Households: 194

Reason for displacement: Conflict

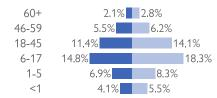
Origin of largest IDP group: Western Equatoria, Tambura Origin of 2<sup>nd</sup> largest IDP group: Western Equatoria, Nagero



Female Male

No. returnees: 290 Households: 52

Reason for displacement: Conflict Origin of largest retunee group: Western Equatoria, Tambura





Mobility (IDPs)

Date of arrival of first IDP group: 2016-07-20

Date of arrival of last IDP group:

2016-11-30

Have the IDPs been displaced previously?

Three main reasons preventing the majority of IDPs from returning:

Lack of food, House damaged/destroyed, Lack of safety

Mobility (returnees)

Date of return of first returnee group: 2018-01-21

Date of return of last returnee group: 2018-07-15

18

Are there people displaced from this village / neighbourhood who have not returned yet? Yes

Special needs

No. pregnant women:

10

No. breastfeeding mothers:

Total number of individuals with special needs:

40

Special needs include pregnant and breastfeeding women, separated, orphaned and unaccompanied children, persons with mental or physical disabilities, persons with chronic diseases or serious medical conditions and old people without caregivers.

**Protection** 

Main security provider in the village / neighbourhood: Community Leaders

Health

Most common concern: Malaria

Main provider: Government

Education

Temporary Learning Spaces Type of facility:

Availability of learning supplies: Yes Availability of teachers: Yes



### Nazereda (ssid\_SS1009\_0010) Western Equatoria, Tambura



Distance from main water source

#### <20 min walking

Water fit for human drinking

No

People feel safe collecting water

Yes



% collapsed or in danger of shelters\*

0-10%

Average occupants

5-6

Market access (NFIs)

No



Conditions of most latrines

#### Not so good

Evidence of open defecation

No

Hygiene promotion campaign

No



Access to food

#### Yes onsite

Frequency of food assistance

## Unknown

Not reported

Market access (food)

Yes



Separate male / female latrines

No

Toilets / bathrooms lock from inside

No

Lighting around all toilets / bathrooms

No



Access to health facility

Yes

Distance from health facility

On-site (>3 km)

Exclusion from health services

None



Security provided at location

#### Yes

Common conflict-related incidents

Yes

Areas avoided by women / girls

Yes



Access to primary education

Yes

Distance to nearest education facility

1-2 km

% children attending primary education

51-75%

\*The share of collapsed and in danger of collapse shelters in the figure above refers to IDP/returnee shelters only.

#### **WASH**

Connections to functioning pipelines: No

Main water purification method: Unknown

Main water source for cooking / washing: Hand Pumps

Main water source for drinking: Hand Pumps

No. functioning boreholes: 0 Non-functioning: 0

Complaints about drinking water quality: Yes

Main problem with water: Odor/smell

Type of toilet: Latrines No. garbage disposal points:

Main garbage disposal method: No waste disposal Is solid waste a problem? No

#### Shelter / NFIs

Main shelter type: Tukul

Shelter materials available in nature: Poles, Bamboo, Rope, Grass Shelter mat. available from local market: Poles, Bamboo, Rope, Grass

Three most needed NFIs:

Emergency shelter kits, Bedding sets, Hygiene kits

#### Food

Groups struggling most with food access:

IDPs, Returnees, Host, community

Main source of food: Bought with cash from market

Reason for lack of market access: NA

232

## Tambura Center





Location SSID: ssid\_SS1009\_0014

Postcode: SS100905 **IDPs** 0%

Accessibility: Accessible by other means of transport

Community Leader: No 100% Returnees

Registration: No

Who is being registered: NA

No. IDPs: 0 Households: 0

Reason for displacement: Conflict

Origin of largest IDP group:

NA. NA

Origin of 2<sup>nd</sup> largest IDP group:

NA. NA

#### Mobility (IDPs)

Date of arrival of first IDP group: Date of arrival of last IDP group: NA

Have the IDPs been displaced previously? No

Three main reasons preventing the majority of IDPs from returning:

Nothing

#### Mobility (returnees)

Date of return of first returnee group: 2017-11-14 Date of return of last returnee group: 2018-08-21

Are there people displaced from this village / neighbourhood who have not returned yet?

Special needs

No. pregnant women: No. breastfeeding mothers: 11

Total number of individuals with special needs: 32

Special needs include pregnant and breastfeeding women, separated, orphaned and unaccompanied children, persons with mental or physical disabilities, persons with chronic diseases or serious medical conditions and old people without caregivers.

**Protection** 

Main security provider in the village / neighbourhood: Local Authorities

Health

Most common concern: Malaria Main provider: Government

Education

Type of facility: Formal Primary Education

Availability of learning supplies: Availability of teachers: No

### No. returnees: 15 Households: 7

Reason for displacement: Conflict Origin of largest retunee group: Central African Republic







## Tambura Center (ssid\_SS1009\_0014) Western Equatoria, Tambura



Distance from main water source

#### <20 min walking

Water fit for human drinking

Yes

People feel safe collecting water

Yes



% collapsed or in danger of shelters\*

## Unknown Not reported

Average occupants

Unknown

Not reported Market access (NFIs)

No



Conditions of most latrines

#### Unknown

Not reported

Evidence of open defecation

Yes

Hygiene promotion campaign

Yes



Access to food

#### Yes onsite

Frequency of food assistance

#### Unknown

Not reported

Market access (food)

Yes



Separate male / female latrines

No

Toilets / bathrooms lock from inside

No

Lighting around all toilets / bathrooms

No



Access to health facility

#### Yes

Distance from health facility

On-site (>3 km)

Exclusion from health services

None



Security provided at location

#### Yes

Common conflict-related incidents

No

Areas avoided by women / girls

Yes



Access to primary education

#### Yes

Distance to nearest education facility

1-2 km

% children attending primary education

25-50%

\*The share of collapsed and in danger of collapse shelters in the figure above refers to IDP/returnee shelters only.

#### **WASH**

Connections to functioning pipelines: Yes

Main water purification method: None

Main water source for cooking / washing: Hand Pumps
Main water source for drinking: Hand Pumps

No. functioning boreholes: 2 Non-functioning: 1

Complaints about drinking water quality: Yes

Main problem with water: Insufficient amount

Type of toilet: Latrines No. garbage disposal points:

Main garbage disposal method: Burning Is solid waste a problem? No

#### Shelter / NFIs

Main shelter type: Tukul

Shelter materials available in nature: Poles, Bamboo, Rope, Grass Shelter mat. available from local market: Poles, Bamboo, Rope, Grass

Three most needed NFIs:

Kitchen sets, Bedding sets, Hygiene kits

#### Food

Groups struggling most with food access:

IDPs, Returnees, Host, community

Main source of food: Bought with cash from market

Reason for lack of market access:

NA

## Bangasu Center





Location SSID: ssid SS1010 0002

Postcode: SS101001

Accessibility: Accessible by foot

Community Leader: Yes

Registration: Unknown

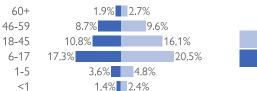
Who is being registered: NA



No. IDPs: 415 Households: 79

Reason for displacement: Conflict

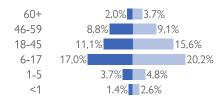
Origin of largest IDP group: Western Equatoria, Yambio Origin of 2<sup>nd</sup> largest IDP group: Western Equatoria, Yambio



Female Male

No. returnees: 352 Households: 64

Reason for displacement: Conflict Origin of largest retunee group: Western Equatoria, Yambio



Female Male

Mobility (IDPs)

Date of arrival of first IDP group:

2016-04-03

Date of arrival of last IDP group:

2016-05-06

Have the IDPs been displaced previously?

Three main reasons preventing the majority of IDPs from returning:

Lack of food, House damaged/destroyed, Lack of safety

Mobility (returnees)

Date of return of first returnee group: 2017-02-05

Date of return of last returnee group: 2018-02-09

Are there people displaced from this village / neighbourhood who have not returned yet? Yes

Special needs

No. pregnant women:

15

No. breastfeeding mothers:

25

Total number of individuals with special needs: 304

Special needs include pregnant and breastfeeding women, separated, orphaned and unaccompanied children, persons with mental or physical disabilities, persons with chronic diseases or serious medical conditions and old people without caregivers.

**Protection** 

Main security provider in the village / neighbourhood: Police militia

Health

Most common concern: Malaria Main provider: Government

Education

Temporary Learning Spaces Type of facility:

Availability of learning supplies: No Availability of teachers: No



## Bangasu Center (ssid SS1010 0002) Western Equatoria, Yambio



Distance from main water source

#### >20 min walking

Water fit for human drinking

No

People feel safe collecting water

No



% collapsed or in danger of shelters\*

0-10%

Average occupants

5-6

Market access (NFIs)

Yes



Conditions of most latrines

#### Unknown

#### Not reported

Evidence of open defecation

Yes

Hygiene promotion campaign

Access to food

No

Yes offsite

Unknown

Not reported

Yes

Frequency of food assistance

Market access (food)



Separate male / female latrines

Unknown

Not reported

Toilets / bathrooms lock from inside

Unknown

Not reported

Unknown

Not reported

Lighting around all toilets / bathrooms

Access to health facility

#### Yes

Distance from health facility

Off-site (<3 km)

Exclusion from health services

**IDPs** Returnees



Security provided at location

#### Yes

Common conflict-related incidents

#### Yes

Areas avoided by women / girls

Yes



Access to primary education

#### Yes

Distance to nearest education facility

6-10 km

% children attending primary education

<25%

\*The share of collapsed and in danger of collapse shelters in the figure above refers to IDP/returnee shelters only.

#### **WASH**

Connections to functioning pipelines: No

Main water purification method: None

Main water source for cooking / washing: Hand Pumps Main water source for drinking: Hand Pumps

No. functioning boreholes: Non-functioning: 4

Complaints about drinking water quality: Main problem with water: Too far

Type of toilet: Open defecation No. garbage disposal points:

Main garbage disposal method: Burning

Is solid waste a problem? No

#### Shelter / NFIs

Main shelter type: Tukul

Shelter materials available in nature: Poles, Rope, Grass Shelter mat. available from local market: Poles, Rope, Grass

Three most needed NFIs:

Kitchen sets, Hygiene kits, Mosquito nets

#### Food

Groups struggling most with food access:

Host, community

Cultivation/Sale of livestock Main source of food:

Reason for lack of market access:

## Berezibo





Location SSID: ssid\_SS1010\_0006

Postcode: SS101001

Accessibility: Accessible by foot

Community Leader: Yes

Registration: No

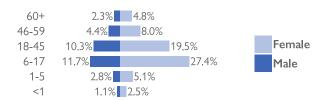
Who is being registered: NA



No. IDPs: 435 Households: 87

Reason for displacement: Conflict

Origin of largest IDP group: Western Equatoria, Yambio Origin of 2<sup>nd</sup> largest IDP group: Western Equatoria, Yambio



No. returnees: 485 Households: 88

Reason for displacement: Conflict Origin of largest retunee group: Western Equatoria, Yambio





Mobility (IDPs)

Date of arrival of first IDP group: 2016-02-24

Date of arrival of last IDP group:

2016-02-27

Have the IDPs been displaced previously?

Three main reasons preventing the majority of IDPs from returning:

House damaged/destroyed, Lack of safety

Mobility (returnees)

Date of return of first returnee group: 2017-02-21

Date of return of last returnee group: 2018-02-12

Are there people displaced from this village / neighbourhood who have not returned yet? Yes

Special needs

No. pregnant women:

25

No. breastfeeding mothers:

Total number of individuals with special needs:

294

Special needs include pregnant and breastfeeding women, separated, orphaned and unaccompanied children, persons with mental or physical disabilities, persons with chronic diseases or serious medical conditions and old people without caregivers.

**Protection** 

Main security provider in the village / neighbourhood: Local Authorities

Health

Most common concern:

Malaria

Main provider: Government

Education

Type of facility:

Temporary Learning Spaces

Availability of learning supplies: No Availability of teachers: No



### Berezibo (ssid\_SS1010\_0006) Western Equatoria, Yambio



Distance from main water source

#### >20 min walking

Water fit for human drinking

No

People feel safe collecting water

No



% collapsed or in danger of shelters\*

#### Unknown Not reported

Average occupants

#### Unknown Not reported

Market access (NFIs)

No



Conditions of most latrines

#### Unknown

#### Not reported

Evidence of open defecation

Yes

Hygiene promotion campaign

No



Access to food

#### Yes offsite

Frequency of food assistance

#### Unknown

#### Not reported

Market access (food)

Yes



Separate male / female latrines

#### Unknown

#### Not reported

Toilets / bathrooms lock from inside

#### Unknown

#### Not reported

Lighting around all toilets / bathrooms

#### Unknown

Not reported



Access to health facility

#### Yes

Distance from health facility

#### On-site (>3 km)

Exclusion from health services

**IDPs Returnees** 



Security provided at location

#### Yes

Common conflict-related incidents

#### Yes

Areas avoided by women / girls

Yes



Access to primary education

#### Yes

Distance to nearest education facility

3-5 km

% children attending primary education

<25%

\*The share of collapsed and in danger of collapse shelters in the figure above refers to IDP/returnee shelters only.

#### **WASH**

Connections to functioning pipelines: No

Main water purification method: Tablets

Main water source for cooking / washing: Hand Pumps
Main water source for drinking: Hand Pumps

No. functioning boreholes: 2 Non-functioning: 3

Complaints about drinking water quality: Yes

Main problem with water: Insufficient amount

Type of toilet: Open defecation No. garbage disposal points:

Main garbage disposal method: Burning Is solid waste a problem? Yes

#### Shelter / NFIs

Main shelter type: Temporary shelter (Rakooba)

Shelter materials available in nature: Poles, Bamboo, Rope, Grass Shelter mat. available from local market: Poles, Bamboo, Rope, Grass

Three most needed NFIs:

Kitchen sets, Hygiene kits, Mosquito nets

#### Food

Groups struggling most with food access:

Host, community

Host Community Donation

Reason for lack of market access: NA

## Makpundu



2017-01-01



Location SSID: ssid SS1010 0015

Postcode: SS101001

Accessibility: Accessible by foot

Community Leader: Yes

Registration: No

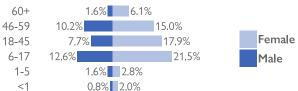
Who is being registered: NA



No. IDPs: 246 Households: 49

Reason for displacement: Conflict

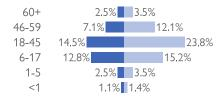
Origin of largest IDP group: Western Equatoria, Yambio Origin of 2<sup>nd</sup> largest IDP group: Western Equatoria, Yambio



Male

No. returnees: 282 Households: 51

Reason for displacement: Conflict Origin of largest retunee group: Western Equatoria, Yambio





Mobility (IDPs)

Date of arrival of first IDP group: 2017-01-06

Have the IDPs been displaced previously?

Three main reasons preventing the majority of IDPs from returning:

Lack of food, House damaged/destroyed, Lack of safety

Mobility (returnees)

Date of return of first returnee group: 2018-03-02

Date of return of last returnee group: 2018-03-05

14

Are there people displaced from this village / neighbourhood who have not returned yet?

26

Special needs

No. pregnant women:

10

No. breastfeeding mothers:

Date of arrival of last IDP group:

Total number of individuals with special needs:

Special needs include pregnant and breastfeeding women, separated, orphaned and unaccompanied children, persons with mental or physical disabilities, persons with chronic diseases or serious medical conditions and old people without caregivers.

**Protection** 

Main security provider in the village / neighbourhood: Local Authorities

Health

Most common concern: Malaria Main provider: Government

Education

Temporary Learning Spaces Type of facility:

Availability of learning supplies: No Availability of teachers: No



## Makpundu (ssid SS1010 0015) Western Equatoria, Yambio



Distance from main water source

>20 min walking

Water fit for human drinking

No

People feel safe collecting water

No



% collapsed or in danger of shelters\*

0-10%

Average occupants

1-4

Market access (NFIs)

Yes



Conditions of most latrines

Unknown

Not reported

Evidence of open defecation

Yes

Hygiene promotion campaign

No



Access to food

Yes offsite

Frequency of food assistance

Unknown

Not reported

Market access (food)

Yes



Separate male / female latrines

Unknown

Not reported

Toilets / bathrooms lock from inside

Unknown

Not reported

Lighting around all toilets / bathrooms

Unknown

Not reported



Access to health facility

Yes

Distance from health facility

Off-site (<3 km)

Exclusion from health services

**IDPs** Returnees



Security provided at location

Yes

Common conflict-related incidents

Yes

Areas avoided by women / girls

Yes



Access to primary education

Yes

Distance to nearest education facility

3-5 km

% children attending primary education

<25%

\*The share of collapsed and in danger of collapse shelters in the figure above refers to IDP/returnee shelters only.

#### **WASH**

Connections to functioning pipelines: No

Main water purification method: Unknown

Main water source for cooking / washing: Hand Pumps Main water source for drinking: Hand Pumps

No. functioning boreholes: Non-functioning: 3

Complaints about drinking water quality: Main problem with water: Too far

Type of toilet: Open defecation No. garbage disposal points:

Main garbage disposal method: Burning

Is solid waste a problem? No

Shelter / NFIs

Main shelter type: Tukul

Shelter materials available in nature: Poles, Rope, Grass Shelter mat. available from local market: Poles, Rope, Grass

Three most needed NFIs:

Kitchen sets, Hygiene kits, Mosquito nets

Food

Groups struggling most with food access:

Host, community

Bought with cash from market Main source of food:

Reason for lack of market access: NA

240

## Remenze Village



100%



Location SSID: ssid\_SS1010\_0032

Postcode: SS101001 IDPs 0%

Accessibility: Accessible by foot

Community Leader: Yes Returnees

Registration: No

Who is being registered: NA

No. IDPs: 0 Households: 0

Reason for displacement: Conflict

Origin of largest IDP group: Western Equatoria, Yambio Origin of 2<sup>nd</sup> largest IDP group: Western Equatoria, Yambio Mobility (IDPs)

Date of arrival of first IDP group: 2016-03-05 Date of arrival of last IDP group: 2017-01-03

Have the IDPs been displaced previously?

Three main reasons preventing the majority of IDPs from returning:

Lack of food, House damaged/destroyed, Lack of safety

**Mobility (returnees)** 

Date of return of first returnee group: 2018-05-26 Date of return of last returnee group: 2018-07-30

Are there people displaced from this village / neighbourhood who have not returned yet?

Yes

Special needs

No. pregnant women: 8 No. breastfeeding mothers: 16

Total number of individuals with special needs: 105

Special needs include pregnant and breastfeeding women, separated, orphaned and unaccompanied children, persons with mental or physical disabilities, persons with chronic diseases or serious medical conditions and old people without caregivers.

**Protection** 

Main security provider in the village / neighbourhood: Community Leaders

Health

Most common concern: Malaria Main provider: NA

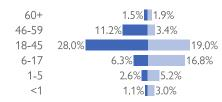
**Education** 

Type of facility: Temporary Learning Spaces

Availability of learning supplies: No Availability of teachers: Yes

# No. returnees: 268 Households: 46

Reason for displacement: Conflict Origin of largest retunee group: Western Equatoria, Yambio







## Remenze Village (ssid\_SS1010\_0032) Western Equatoria, Yambio



Distance from main water source

#### >20 min walking

Water fit for human drinking

No

People feel safe collecting water

No



% collapsed or in danger of shelters\*

#### Unknown Not reported

Average occupants

### Unknown

Not reported Market access (NFIs)

No



Conditions of most latrines

#### Unknown

#### Not reported

Evidence of open defecation

Yes

Hygiene promotion campaign

Access to food

No

Yes onsite

Once a month

No

Frequency of food assistance

Market access (food)



Separate male / female latrines

Unknown

Not reported

Toilets / bathrooms lock from inside

Unknown

Not reported

Unknown

Not reported

Lighting around all toilets / bathrooms

Access to health facility

#### Unknown Not reported

Distance from health facility

#### Unknown Not reported

Exclusion from health services

Unknown

Not reported



Security provided at location

#### Yes

Common conflict-related incidents

No

Areas avoided by women / girls

No



Access to primary education

#### Yes

Distance to nearest education facility

#### >10 km

% children attending primary education

<25%

\*The share of collapsed and in danger of collapse shelters in the figure above refers to IDP/returnee shelters only.

#### **WASH**

Connections to functioning pipelines: No Main water purification method: None

Main water source for cooking / washing: Protected well

Main water source for drinking: Protected well

No. functioning boreholes: 0 Non-functioning: 0

Complaints about drinking water quality: Yes

Main problem with water: Too far

Type of toilet: Open defecation No. garbage disposal points:

Main garbage disposal method: Burning Is solid waste a problem? Yes

#### Shelter / NFIs

Main shelter type: No shelter/living under a tree

Shelter materials available in nature: NA
Shelter mat. available from local market: NA

Three most needed NFIs:

Bedding sets, Hygiene kits, Mosquito nets

#### Food

Groups struggling most with food access:

IDPs, Returnees

Main source of food: Food assistance

Reason for lack of market access: Far from the village/neighbourhood

## Ukuo





Location SSID: ssid SS1010 0034

Postcode: SS101001

Accessibility: Accessible by foot

Community Leader: Yes

Registration: No

Who is being registered: NA



No. IDPs: 186 Households: 33

Reason for displacement: Conflict

Origin of largest IDP group: Western Equatoria, Yambio Origin of 2<sup>nd</sup> largest IDP group: Western Equatoria, Yambio



Female Male

No. returnees: 150 Households: 25

Reason for displacement: Conflict Origin of largest retunee group: Western Equatoria, Yambio



Female Male

Mobility (IDPs)

Date of arrival of first IDP group:

2016-01-05

Date of arrival of last IDP group:

2016-03-03

Have the IDPs been displaced previously?

Three main reasons preventing the majority of IDPs from returning:

House damaged/destroyed, Lack of safety

Mobility (returnees)

Date of return of first returnee group: 2017-03-01

Date of return of last returnee group: 2018-03-06

Are there people displaced from this village / neighbourhood who have not returned yet? Yes

Special needs

No. pregnant women:

No. breastfeeding mothers: 10

Total number of individuals with special needs:

149

Special needs include pregnant and breastfeeding women, separated, orphaned and unaccompanied children, persons with mental or physical disabilities, persons with chronic diseases or serious medical conditions and old people without caregivers.

**Protection** 

Main security provider in the village / neighbourhood: Community Leaders

Health

Most common concern: Malaria Main provider: Government

Education

Temporary Learning Spaces Type of facility:

Availability of learning supplies: No Availability of teachers: No



### Ukuo (ssid\_SS1010\_0034) Western Equatoria, Yambio



Distance from main water source

#### >20 min walking

Water fit for human drinking

No

People feel safe collecting water

No



% collapsed or in danger of shelters\*

#### Unknown Not reported

Average occupants

#### Unknown Not reported

Market access (NFIs)

Yes



Conditions of most latrines

#### Unknown

Not reported

Evidence of open defecation

Yes

Hygiene promotion campaign

No



Access to food

#### Yes offsite

Frequency of food assistance

#### Unknown

Not reported

Market access (food)

Yes



Separate male / female latrines

#### Unknown

Not reported
Toilets / bathrooms lock from inside

#### Unknown

#### Not reported

Lighting around all toilets / bathrooms

Unknown

Not reported



Access to health facility

#### Yes

Distance from health facility

Off-site (<3 km)

Exclusion from health services

**IDPs** Returnees



Security provided at location

#### Yes

Common conflict-related incidents

Yes

Areas avoided by women / girls

Yes



Access to primary education

#### Yes

Distance to nearest education facility

3-5 km

% children attending primary education

<25%

\*The share of collapsed and in danger of collapse shelters in the figure above refers to IDP/returnee shelters only.

#### **WASH**

Connections to functioning pipelines: No

Main water purification method: Tablets

Main water source for cooking / washing: Hand Pumps
Main water source for drinking: Hand Pumps

No. functioning boreholes: 1 Non-functioning: 2

Complaints about drinking water quality: Yes

Main problem with water: Insufficient amount

Type of toilet: Open defecation No. garbage disposal points:

Main garbage disposal method: Burning Is solid waste a problem? No

#### Shelter / NFIs

Main shelter type: Temporary shelter (Rakooba)

Shelter materials available in nature: Poles, Bamboo, Rope, Grass Shelter mat. available from local market: Poles, Bamboo, Rope, Grass

Three most needed NFIs:

Kitchen sets, Hygiene kits, Mosquito nets

#### Food

Groups struggling most with food access:

Host, community

Main source of food: Cultivation/Sale of livestock

Reason for lack of market access: NA

# Banzungua 1





Location SSID: ssid SS1010 0003

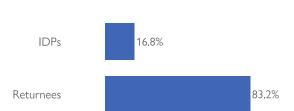
Postcode: SS101002

Accessibility: Accessible by foot

Community Leader: Yes

Registration: Yes, paper-based

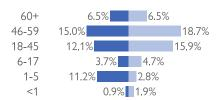
Who is being registered: IDPs only



No. IDPs: 107 Households: 17

Reason for displacement: Conflict

Origin of largest IDP group: Western Equatoria, Yambio Origin of 2<sup>nd</sup> largest IDP group: Western Equatoria, Yambio



Female Male

No. returnees: 530 Households: 106

Reason for displacement: Conflict Origin of largest retunee group: Western Equatoria, Yambio



Female Male

Mobility (IDPs)

Date of arrival of first IDP group: 2016-04-01

Date of arrival of last IDP group:

2016-06-04

Have the IDPs been displaced previously?

Three main reasons preventing the majority of IDPs from returning:

Lack of food, House damaged/destroyed, Lack of safety

Mobility (returnees)

Date of return of first returnee group: 2017-03-03

Date of return of last returnee group: 2018-03-06

Are there people displaced from this village / neighbourhood who have not returned yet?

Special needs

No. pregnant women:

15

No. breastfeeding mothers:

26

Total number of individuals with special needs:

343

Special needs include pregnant and breastfeeding women, separated, orphaned and unaccompanied children, persons with mental or physical disabilities, persons with chronic diseases or serious medical conditions and old people without caregivers.

**Protection** 

Main security provider in the village / neighbourhood: Local Authorities

Health

Most common concern: Malaria Main provider: Government

Education

Temporary Learning Spaces Type of facility:

Availability of learning supplies: Yes Availability of teachers: No



### Banzungua 1 (ssid\_SS1010\_0003) Western Equatoria, Yambio



Distance from main water source

>20 min walking

Water fit for human drinking

No

People feel safe collecting water

No



% collapsed or in danger of shelters\*

Unknown Not reported

Average occupants

Unknown Not reported

Market access (NFIs)

Yes



Conditions of most latrines

Unknown

Not reported

Evidence of open defecation

Yes

Hygiene promotion campaign

Access to food

No

Yes offsite

Twice a week

Yes

Frequency of food assistance

Market access (food)



Access to health facility

Yes

Separate male / female latrines

Unknown

Not reported

Toilets / bathrooms lock from inside

Unknown

Not reported

Unknown

Not reported

Lighting around all toilets / bathrooms

Distance from health facility

Off-site (<3 km)

Exclusion from health services

**IDPs** Returnees



Security provided at location

Yes

Common conflict-related incidents

No

Areas avoided by women / girls

Yes



Access to primary education

Yes

Distance to nearest education facility

6-10 km

% children attending primary education

Host, community

<25%

\*The share of collapsed and in danger of collapse shelters in the figure above refers to IDP/returnee shelters only.

#### **WASH**

Connections to functioning pipelines: No

Main water purification method: Boiling

Main water source for cooking / washing: Hand Pumps
Main water source for drinking: Hand Pumps

No. functioning boreholes: 1 Non-functioning: 2

Complaints about drinking water quality: Yes

Main problem with water: Insufficient amount

Type of toilet: Open defecation No. garbage disposal points:

Main garbage disposal method: No waste disposal Is solid waste a problem? Yes

#### Shelter / NFIs

Main shelter type: Tukul

Shelter materials available in nature: Poles, Rope, Grass Shelter mat. available from local market: Poles, Rope, Grass

Three most needed NFIs:

Kitchen sets, Hygiene kits, Mosquito nets

Food

Groups struggling most with food access:

- - -

Main source of food: Cash assistance Reason for lack of market access: NA

246

# Banzungua 2



2018-04-04

25



Location SSID: ssid SS1010 0004

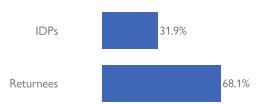
Postcode: SS101002

Accessibility: Accessible by foot

Community Leader: Yes

Registration: Yes, paper-based

Who is being registered: IDPs, returnees and host community



No. IDPs: 184 Households: 43

Reason for displacement: Conflict

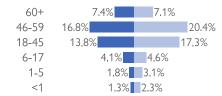
Origin of largest IDP group: Western Equatoria, Yambio Origin of 2<sup>nd</sup> largest IDP group: Western Equatoria, Yambio



Female Male

No. returnees: 392 Households: 71

Reason for displacement: Conflict Origin of largest retunee group: Western Equatoria, Yambio



Female Male

Mobility (IDPs)

Date of arrival of first IDP group: 2016-10-11

Have the IDPs been displaced previously?

Three main reasons preventing the majority of IDPs from returning:

Lack of food, House damaged/destroyed

Mobility (returnees)

Date of return of first returnee group: 2018-03-02 Date of return of last returnee group: 2018-04-04

Are there people displaced from this village / neighbourhood who have not returned yet?

196

Special needs

No. pregnant women:

10

No. breastfeeding mothers:

Date of arrival of last IDP group:

Total number of individuals with special needs:

Special needs include pregnant and breastfeeding women, separated, orphaned and unaccompanied children, persons with mental or physical disabilities, persons with chronic diseases or serious medical conditions and old people without caregivers.

**Protection** 

Main security provider in the village / neighbourhood: Community Leaders

Health

Most common concern: Malaria Main provider: Government

Education

Temporary Learning Spaces Type of facility:

Availability of learning supplies: No Availability of teachers: Yes



## Banzungua 2 (ssid SS1010 0004) Western Equatoria, Yambio



Distance from main water source

#### <20 min walking

Water fit for human drinking

No

People feel safe collecting water

No



% collapsed or in danger of shelters\*

#### Unknown Not reported

Average occupants

#### Unknown Not reported

Market access (NFIs)

Yes



Conditions of most latrines

#### Unknown

#### Not reported

Evidence of open defecation

Yes

Hygiene promotion campaign

No



Access to food

#### Yes offsite

Frequency of food assistance

#### Unknown

#### Not reported

Market access (food)

Yes



Separate male / female latrines

#### Unknown

#### Not reported

Toilets / bathrooms lock from inside

#### Unknown

#### Not reported

Lighting around all toilets / bathrooms

#### Unknown

Not reported



Access to health facility

#### Yes

Distance from health facility

#### Off-site (<3 km)

Exclusion from health services

**IDPs** Returnees



Security provided at location

#### Yes

Common conflict-related incidents

#### Yes

Areas avoided by women / girls

Yes



Access to primary education

#### Yes

Distance to nearest education facility

#### 6-10 km

% children attending primary education

<25%

\*The share of collapsed and in danger of collapse shelters in the figure above refers to IDP/returnee shelters only.

#### **WASH**

Connections to functioning pipelines: Yes

Main water purification method: Boiling

Main water source for cooking / washing: Hand Pumps Main water source for drinking: Hand Pumps

No. functioning boreholes: Non-functioning: 0

Complaints about drinking water quality:

Main problem with water: Insufficient amount

Type of toilet: Open defecation No. garbage disposal points:

Main garbage disposal method: Burning Is solid waste a problem? No

#### Shelter / NFIs

Main shelter type: Tukul

Shelter materials available in nature: Poles, Rope, Grass Shelter mat. available from local market: Poles, Rope, Grass

Three most needed NFIs:

Kitchen sets, Hygiene kits, Mosquito nets

#### Food

Groups struggling most with food access:

Host, community

Bought with cash from market Main source of food: Reason for lack of market access:

NA

## Bodo



2016-03-07



Location SSID: ssid SS1010 0007

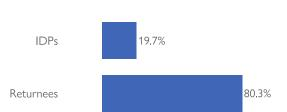
Postcode: SS101002

Accessibility: Accessible by foot

Community Leader: Yes

Registration: No

Who is being registered: NA



No. IDPs: 105 Households: 21

Reason for displacement: Conflict

Origin of largest IDP group: Western Equatoria, Yambio Origin of 2<sup>nd</sup> largest IDP group: Western Equatoria, Yambio



Female Male

No. returnees: 428 Households: 77

Reason for displacement: Conflict Origin of largest retunee group: Western Equatoria, Yambio



Female Male

Mobility (IDPs)

Date of arrival of first IDP group: 2016-02-03

Have the IDPs been displaced previously?

Three main reasons preventing the majority of IDPs from returning:

Lack of food, House damaged/destroyed, Lack of safety

Mobility (returnees)

Date of return of first returnee group: 2017-03-02 Date of return of last returnee group: 2018-04-06

Are there people displaced from this village / neighbourhood who have not returned yet? Yes

Special needs

No. pregnant women:

No. breastfeeding mothers:

Date of arrival of last IDP group:

Total number of individuals with special needs: 114

Special needs include pregnant and breastfeeding women, separated, orphaned and unaccompanied children, persons with mental or physical disabilities, persons with chronic diseases or serious medical conditions and old people without caregivers.

**Protection** 

Main security provider in the village / neighbourhood: Community Leaders

Health

Most common concern: Malaria Main provider: Government

Education

Temporary Learning Spaces Type of facility:

Availability of learning supplies: No Availability of teachers: No



# Bodo (ssid SS1010 0007) Western Equatoria, Yambio



Distance from main water source

## >20 min walking

Water fit for human drinking

No

People feel safe collecting water

No



% collapsed or in danger of shelters\*

0-10%

Average occupants

1-4

Market access (NFIs)

Yes



Conditions of most latrines

## Unknown

Not reported

Evidence of open defecation

Yes

Hygiene promotion campaign

Access to food

No

Yes offsite

Twice a week

Yes

Frequency of food assistance

Market access (food)



Separate male / female latrines

Unknown

Not reported

Toilets / bathrooms lock from inside

Unknown

Not reported

Unknown

Not reported

Lighting around all toilets / bathrooms

Access to health facility

Yes

Distance from health facility

Off-site (>3 km)

Exclusion from health services

**IDPs** Returnees



Security provided at location

Yes

Common conflict-related incidents

Yes

Areas avoided by women / girls

Yes



Access to primary education

Yes

Distance to nearest education facility

3-5 km

% children attending primary education

<25%

\*The share of collapsed and in danger of collapse shelters in the figure above refers to IDP/returnee shelters only.

#### **WASH**

Connections to functioning pipelines: Yes

Main water purification method: Boiling

Main water source for cooking / washing: Hand Pumps Main water source for drinking: Hand Pumps

No. functioning boreholes: Non-functioning: 3

Complaints about drinking water quality:

Main problem with water: Insufficient amount

Type of toilet: Open defecation No. garbage disposal points:

Main garbage disposal method: Burning Is solid waste a problem? No

Main shelter type: Tukul

Shelter materials available in nature: Poles, Rope, Grass Shelter mat. available from local market: Poles, Rope, Grass

Three most needed NFIs:

Main source of food:

Kitchen sets, Hygiene kits, Mosquito nets

#### Food

Groups struggling most with food access:

Food assistance

Reason for lack of market access:

Shelter / NFIs

Returnees, Host, community

# Gitikiri





Location SSID: ssid SS1010 0010

Postcode: SS101002

Accessibility: Accessible by foot

Community Leader: Yes

Registration: Yes, paper-based

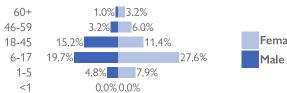
Who is being registered: IDPs only



No. IDPs: 315 Households: 63

Reason for displacement: Conflict

Origin of largest IDP group: Western Equatoria, Yambio Origin of 2<sup>nd</sup> largest IDP group: Western Equatoria, Yambio



Female

No. returnees: 376 Households: 68

Reason for displacement: Conflict Origin of largest retunee group: Western Equatoria, Yambio



Female Male

Mobility (IDPs)

Date of arrival of first IDP group: 2016-03-05

Date of arrival of last IDP group:

2016-05-10

Have the IDPs been displaced previously?

Three main reasons preventing the majority of IDPs from returning:

Lack of food, House damaged/destroyed, Lack of safety

Mobility (returnees)

Date of return of first returnee group: 2017-03-03

Date of return of last returnee group: 2018-02-01

Are there people displaced from this village / neighbourhood who have not returned yet? Yes

333

Special needs

No. pregnant women:

15

No. breastfeeding mothers:

32

Total number of individuals with special needs:

Special needs include pregnant and breastfeeding women, separated, orphaned and unaccompanied children, persons with mental or physical disabilities, persons with chronic diseases or serious medical conditions and old people without caregivers.

**Protection** 

Main security provider in the village / neighbourhood: Local Authorities

Health

Most common concern: Malaria Main provider: Government

Education

Temporary Learning Spaces Type of facility:

Availability of learning supplies: No Availability of teachers: No



# Gitikiri (ssid SS1010 0010) Western Equatoria, Yambio



Distance from main water source

## Unknown Not reported

Water fit for human drinking

No

People feel safe collecting water

No



% collapsed or in danger of shelters\*

## Unknown Not reported

Average occupants

## Unknown

Not reported

Market access (NFIs)

Yes



Conditions of most latrines

#### Unknown

### Not reported

Evidence of open defecation

Yes

Hygiene promotion campaign

No



Access to food

#### No

Frequency of food assistance

#### Twice a week

Market access (food)

Yes



Separate male / female latrines

#### Unknown

#### Not reported

Toilets / bathrooms lock from inside

#### Unknown

#### Not reported

Lighting around all toilets / bathrooms

Unknown

Not reported



Access to health facility

#### Yes

Distance from health facility

Off-site (<3 km)

Exclusion from health services

**IDPs** Returnees



Security provided at location

#### Yes

Common conflict-related incidents

#### Yes

Areas avoided by women / girls

Yes



Access to primary education

#### Yes

Distance to nearest education facility

3-5 km

% children attending primary education

<25%

\*The share of collapsed and in danger of collapse shelters in the figure above refers to IDP/returnee shelters only.

#### **WASH**

Connections to functioning pipelines: Yes

Main water purification method: Boiling

Main water source for cooking / washing: Hand Pumps Main water source for drinking: Hand Pumps

No. functioning boreholes:

Complaints about drinking water quality: Too far

Main problem with water: Type of toilet: Open defecation No. garbage disposal points:

Main garbage disposal method: Burning

Non-functioning: 2

Is solid waste a problem? No

Food

Groups struggling most with food access:

Main source of food: Food assistance

Shelter / NFIs

Main shelter type: Tukul

Three most needed NFIs:

Kitchen sets, Hygiene kits

Shelter materials available in nature:

Poles, Rope, Grass

Shelter mat. available from local market: Poles, Rope, Grass

NA

Reason for lack of market access:

# **Naambingo**



2016-09-01



Location SSID: ssid SS1010 0019

Postcode: SS101002

Accessibility: Accessible by foot

Community Leader: Yes

Registration: No

Who is being registered: NA

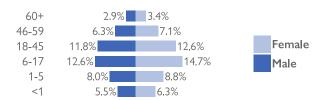


Date of arrival of last IDP group:

No. IDPs: 238 Households: 48

Reason for displacement: Conflict

Origin of largest IDP group: Western Equatoria, Yambio Origin of 2<sup>nd</sup> largest IDP group: Western Equatoria, Yambio



No. returnees: 140 Households: 28

Reason for displacement: Conflict Origin of largest retunee group: Western Equatoria, Yambio



Female Male

Mobility (IDPs)

Date of arrival of first IDP group: 2016-06-03

Have the IDPs been displaced previously?

Three main reasons preventing the majority of IDPs from returning:

Lack of food, House damaged/destroyed, Lack of safety

Mobility (returnees)

Date of return of first returnee group: 2017-02-21

Date of return of last returnee group: 2018-01-05

Are there people displaced from this village / neighbourhood who have not returned yet?

Special needs

No. pregnant women:

No. breastfeeding mothers:

25

Total number of individuals with special needs: 152

Special needs include pregnant and breastfeeding women, separated, orphaned and unaccompanied children, persons with mental or physical disabilities, persons with chronic diseases or serious medical conditions and old people without caregivers.

**Protection** 

Main security provider in the village / neighbourhood: Police militia

Health

Most common concern: Malaria Main provider: Government

Education

Temporary Learning Spaces Type of facility:

Availability of learning supplies: No Availability of teachers: No



## Naambingo (ssid\_SS1010\_0019) Western Equatoria, Yambio



Distance from main water source

### >20 min walking

Water fit for human drinking

No

People feel safe collecting water

No



% collapsed or in danger of shelters\*

10-25%

Average occupants

1-4

Market access (NFIs)

Yes



Conditions of most latrines

#### Unknown

## Not reported

Evidence of open defecation

Yes

Hygiene promotion campaign

Access to food

No

Yes offsite

Unknown

Not reported

Yes

Is solid waste a problem? Unknown

Frequency of food assistance

Market access (food)



Access to health facility

#### Yes

Separate male / female latrines

Unknown

Not reported

Toilets / bathrooms lock from inside

Unknown

Not reported

Unknown

Not reported

Lighting around all toilets / bathrooms

Distance from health facility

Off-site (<3 km)

Exclusion from health services

**IDPs** Returnees



Security provided at location

#### Yes

Common conflict-related incidents

#### Yes

Areas avoided by women / girls

No



Access to primary education

#### Yes

Distance to nearest education facility

3-5 km

% children attending primary education

<25%

\*The share of collapsed and in danger of collapse shelters in the figure above refers to IDP/returnee shelters only.

#### **WASH**

Connections to functioning pipelines: No

Main water purification method: None

Main water source for cooking / washing: Protected well

Main water source for drinking: Unprotected well

No. functioning boreholes: 0 Non-functioning: 0

Complaints about drinking water quality: Yes

Main problem with water: Too far

Type of toilet: Open defecation No. garbage disposal points:

Main garbage disposal method: Burning

Shelter / NFIs

Main shelter type: Tukul

Shelter materials available in nature: Poles, Rope, Grass Shelter mat. available from local market: Poles, Rope, Grass

Three most needed NFIs:

Kitchen sets, Hygiene kits, Mosquito nets

Food

Groups struggling most with food access:

Host, community

Main source of food: Cultivation/Sale of livestock

Reason for lack of market access:

NΑ

# Gangura



2018-06-05



Location SSID: ssid\_SS1010\_0009

Postcode: SS101003 **IDPs** 0%

Three main reasons preventing the majority of IDPs from returning:

Accessibility: Accessible by foot

Community Leader: Yes 100% Returnees

Registration: Yes, paper-based

Who is being registered: IDPs only

No. IDPs: 0 Households: 0

Reason for displacement: NA

Origin of largest IDP group:

NA. NA

Origin of 2<sup>nd</sup> largest IDP group:

NA. NA

# Accessibility, Lack of food, House damaged/destroyed Mobility (returnees)

Mobility (IDPs)

Date of arrival of first IDP group:

Have the IDPs been displaced previously?

Date of return of first returnee group: 2018-12-08 Date of return of last returnee group: 2018-12-08

Date of arrival of last IDP group:

Are there people displaced from this village / neighbourhood who have not returned yet? Yes

2015-07-10

Special needs

No. pregnant women: 15 No. breastfeeding mothers: 19

Total number of individuals with special needs: 62

Special needs include pregnant and breastfeeding women, separated, orphaned and unaccompanied children, persons with mental or physical disabilities, persons with chronic diseases or serious medical conditions and old people without caregivers.

**Protection** 

Main security provider in the village / neighbourhood: Local Authorities

Health

Most common concern: Malaria Main provider: Government

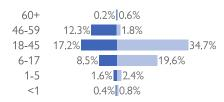
Education

Temporary Learning Spaces Type of facility:

Availability of learning supplies: Yes Availability of teachers: Yes

## No. returnees: 505 Households: 101

Reason for displacement: Conflict Origin of largest retunee group: Western Equatoria, Yambio







# Gangura (ssid\_SS1010\_0009) Western Equatoria, Yambio



Distance from main water source

#### <20 min walking

Water fit for human drinking

Yes

People feel safe collecting water

Yes



% collapsed or in danger of shelters\*

# Unknown Not reported

Average occupants

Unknown

Not reported

Market access (NFIs)

No



Conditions of most latrines

#### Not so good

Evidence of open defecation

Yes

Hygiene promotion campaign

Yes



Access to food

### Yes offsite

Frequency of food assistance

## Unknown

Not reported

Market access (food)

Yes



Separate male / female latrines

No

Toilets / bathrooms lock from inside

No

Lighting around all toilets / bathrooms

No



Access to health facility

#### Yes

Distance from health facility

On-site (>3 km)

Exclusion from health services

None



Security provided at location

#### Yes

Common conflict-related incidents

No

Areas avoided by women / girls

No



Access to primary education

#### Yes

Distance to nearest education facility

1-2 km

% children attending primary education

IDPs, Host, community

<25%

\*The share of collapsed and in danger of collapse shelters in the figure above refers to IDP/returnee shelters only.

#### **WASH**

Connections to functioning pipelines: No

Main water purification method: Boiling

Main water source for cooking / washing: Hand Pumps
Main water source for drinking: Hand Pumps

No. functioning boreholes: 2 Non-functioning: 1

Complaints about drinking water quality: Yes

Main problem with water: Suspended Solids

Type of toilet: Latrines No. garbage disposal points: 17

Main garbage disposal method: Burning Is solid waste a problem? Yes

#### Shelter / NFIs

Main shelter type: Tukul

Shelter materials available in nature: Poles, Bamboo, Rope, Grass Shelter mat. available from local market: Poles, Bamboo, Rope, Grass

Three most needed NFIs:

Emergency shelter kits, Kitchen sets, Bedding sets

#### Food

Groups struggling most with food access:

Main source of food: Cultivation/Sale of livestock

Reason for lack of market access: NA

# Nagoro





Location SSID: ssid\_SS1010\_0021

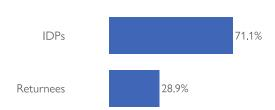
Postcode: SS101003

Accessibility: Accessible by car

Community Leader: Yes

Registration: No

Who is being registered: NA



No. IDPs: 91 Households: 15

Reason for displacement: Conflict

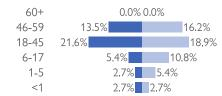
Origin of largest IDP group: Western Equatoria, Yambio Origin of 2<sup>nd</sup> largest IDP group: Western Equatoria, Yambio





No. returnees: 37 Households: 7

Reason for displacement: Conflict Origin of largest retunee group: Western Equatoria, Yambio





Mobility (IDPs)

Date of arrival of first IDP group: 2016-07-05

Date of arrival of last IDP group:

2017-08-08

Have the IDPs been displaced previously?

Three main reasons preventing the majority of IDPs from returning:

Accessibility, Lack of safety, No livelihood

Mobility (returnees)

Date of return of first returnee group: 2018-06-25

Date of return of last returnee group: 2018-08-07

Are there people displaced from this village / neighbourhood who have not returned yet?

Yes

Special needs

No. pregnant women:

No. breastfeeding mothers:

13

Total number of individuals with special needs:

63

Special needs include pregnant and breastfeeding women, separated, orphaned and unaccompanied children, persons with mental or physical disabilities, persons with chronic diseases or serious medical conditions and old people without caregivers.

**Protection** 

Main security provider in the village / neighbourhood:

Community Leaders

Health

Most common concern:

Malaria

Main provider: NA

Education

Type of facility: NA

Availability of learning supplies:

NA

Availability of teachers:

NA



# Nagoro (ssid\_SS1010\_0021) Western Equatoria, Yambio



Distance from main water source

## >20 min walking

Water fit for human drinking

No

People feel safe collecting water

No



% collapsed or in danger of shelters\*

## Unknown Not reported

Average occupants

## Unknown Not reported

Market access (NFIs)

No



Conditions of most latrines

## Unknown

Not reported

Evidence of open defecation

Yes

Hygiene promotion campaign

Access to food

No

Yes onsite

Unknown

Not reported

No

Frequency of food assistance

Market access (food)



Access to health facility

### No

Separate male / female latrines

Unknown

Not reported

Toilets / bathrooms lock from inside

Unknown

Not reported
Lighting around all toilets / bathrooms

Unknown

Distance from health facility

## Unknown Not reported

Exclusion from health services

Unknown Not reported



Security provided at location

#### Yes

Common conflict-related incidents

#### Yes

Areas avoided by women / girls

No



Access to primary education

#### No

Distance to nearest education facility

## Unknown Not reported

% children attending primary education

Unknown

Not reported

\*The share of collapsed and in danger of collapse shelters in the figure above refers to IDP/returnee shelters only.

#### **WASH**

Connections to functioning pipelines: No Main water purification method: None

Main water source for cooking / washing: Protected well

Main water source for drinking: Protected well

No. functioning boreholes: 0 Non-functioning: 0

Complaints about drinking water quality: Yes

Main problem with water: Too far

Type of toilet: Open defecation No. garbage disposal points:

Main garbage disposal method: Burning Is solid waste a problem? No

#### Shelter / NFIs

Main shelter type: No shelter/living under a tree

Shelter materials available in nature: None Shelter mat. available from local market: None

Three most needed NFIs:

Emergency shelter kits, Hygiene kits, Mosquito nets

#### Food

Groups struggling most with food access:

Host, community

Main source of food: Cultivation/Sale of livestock

Reason for lack of market access: Far from the village/neighbourhood

# Nanguruza





Location SSID: ssid\_SS1010\_0025

Postcode: SS101003 **IDPs** 0%

Accessibility: Accessible by foot

Community Leader: Yes 100% Returnees

Registration: No

Who is being registered: NA

No. IDPs: 0 Households: 0

Reason for displacement: NA

Origin of largest IDP group:

NA. NA

Origin of 2<sup>nd</sup> largest IDP group:

NA. NA

Mobility (IDPs)

Date of arrival of first IDP group: Date of arrival of last IDP group: NA

Have the IDPs been displaced previously? No

Three main reasons preventing the majority of IDPs from returning:

Accessibility, Lack of food, House damaged/destroyed

Mobility (returnees)

Date of return of first returnee group: 2018-07-22 Date of return of last returnee group: 2018-10-15

Are there people displaced from this village / neighbourhood who have not returned yet? Yes

Special needs

No. pregnant women: 17 No. breastfeeding mothers: 21

Total number of individuals with special needs: 101

Special needs include pregnant and breastfeeding women, separated, orphaned and unaccompanied children, persons with mental or physical disabilities, persons with chronic diseases or serious medical conditions and old people without caregivers.

**Protection** 

Main security provider in the village / neighbourhood: Local Authorities

Health

Most common concern: Malaria Main provider: NGO/INGO

Education

Type of facility: NA

Availability of learning supplies: NA Availability of teachers: NA

## No. returnees: 925 Households: 185

Reason for displacement: Conflict Origin of largest retunee group: Western Equatoria, Yambio







## Nanguruza (ssid\_SS1010\_0025) Western Equatoria, Yambio



Distance from main water source

## >20 min walking

Water fit for human drinking

No

People feel safe collecting water

No



% collapsed or in danger of shelters\*

0-10%

Average occupants

5-6

Market access (NFIs)

No



Conditions of most latrines

#### Unknown

### Not reported

Evidence of open defecation

Yes

Hygiene promotion campaign

No



Access to food

#### Yes onsite

Frequency of food assistance

## Unknown

## Not reported

Market access (food)

No



Separate male / female latrines

#### Unknown

#### Not reported

Toilets / bathrooms lock from inside

#### Unknown

#### Not reported

Lighting around all toilets / bathrooms

Unknown

Not reported



Access to health facility

#### Yes

Distance from health facility

## On-site (>3 km)

Exclusion from health services

None



Security provided at location

#### Yes

Common conflict-related incidents

#### Yes

Areas avoided by women / girls

Yes



Access to primary education

#### No

Distance to nearest education facility

## Unknown

## Not reported

% children attending primary education

## Unknown

Not reported

\*The share of collapsed and in danger of collapse shelters in the figure above refers to IDP/returnee shelters only.

#### **WASH**

Connections to functioning pipelines: No

Main water purification method: Boiling

Main water source for cooking / washing: Unprotected well
Main water source for drinking: Unprotected well

No. functioning boreholes: 0 Non-functioning: 0

Complaints about drinking water quality: Ye

Main problem with water: Odor/smell

Type of toilet: Open defecation No. garbage disposal points:

Main garbage disposal method: Burning Is solid waste a problem? Yes

#### Shelter / NFIs

Main shelter type: Tukul

Shelter materials available in nature: Poles, Grass
Shelter mat. available from local market: Poles, Grass

Three most needed NFIs:

Emergency shelter kits, Bedding sets, Mosquito nets

#### Food

Groups struggling most with food access:

IDPs, Returnees, Host, community

Main source of food: Cultivation/Sale of livestock

Reason for lack of market access: Far from the village/neighbourhood

# **Nasoro**





Location SSID: ssid\_SS1010\_0027

Postcode: SS101003 IDPs 0%

Accessibility: Accessible by foot

Community Leader: Yes Returnees 100%

Registration: Yes, paper-based

Who is being registered: Returnees only

No. IDPs: 0 Households: 0

Reason for displacement: NA

Origin of largest IDP group:

NA, NA

Origin of 2<sup>nd</sup> largest IDP group:

NA. NA

## Mobility (IDPs)

Date of arrival of first IDP group: NA Date of arrival of last IDP group: NA

Have the IDPs been displaced previously?

No

Three main reasons preventing the majority of IDPs from returning:

Accessibility, Lack of food, House damaged/destroyed

## Mobility (returnees)

Date of return of first returnee group: 2018-06-16 Date of return of last returnee group: 2018-11-07

Are there people displaced from this village / neighbourhood who have not returned yet?

Yes

Special needs

No. pregnant women: 12 No. breastfeeding mothers: 36

Total number of individuals with special needs: 71

Special needs include pregnant and breastfeeding women, separated, orphaned and unaccompanied children, persons with mental or physical disabilities, persons with chronic diseases or serious medical conditions and old people without caregivers.

**Protection** 

Main security provider in the village / neighbourhood: Self Organized

Health

Most common concern: Malaria Main provider: NA

Education

Type of facility: NA

Availability of learning supplies: NA Availability of teachers: NA

# No. returnees: 445 Households: 89

Reason for displacement: Conflict Origin of largest retunee group: Western Equatoria, Yambio







# Nasoro (ssid\_SS1010\_0027) Western Equatoria, Yambio



Distance from main water source

## >20 min walking

Water fit for human drinking

No

People feel safe collecting water

No



% collapsed or in danger of shelters\*

## Unknown Not reported

Average occupants

Unknown

Not reported Market access (NFIs)

No



Conditions of most latrines

## Unknown

## Not reported

Evidence of open defecation

Yes

Hygiene promotion campaign

Access to food

No

Yes onsite

Unknown

Not reported

No

Frequency of food assistance

Market access (food)



Separate male / female latrines

Unknown

Not reported

Toilets / bathrooms lock from inside

Unknown

Not reported
Lighting around all toilets / bathrooms

Unknown

Access to health facility

#### No

Distance from health facility

## Unknown Not reported

Exclusion from health services

Unknown Not reported



Security provided at location

#### Yes

Common conflict-related incidents

Yes

Areas avoided by women / girls

Yes



Access to primary education

#### No

Distance to nearest education facility

## Unknown

Not reported

% children attending primary education

Unknown

Not reported

\*The share of collapsed and in danger of collapse shelters in the figure above refers to IDP/returnee shelters only.

#### **WASH**

Connections to functioning pipelines: No

Main water purification method: Boiling

Main water source for cooking / washing: Protected well

Main water source for drinking: Unprotected well

No. functioning boreholes: 0 Non-functioning: 0

Complaints about drinking water quality: Ye

Main problem with water: Odor/smell

Type of toilet: Open defecation No. garbage disposal points:

Main garbage disposal method: Burning Is solid waste a problem? Yes

#### Shelter / NFIs

Main shelter type: Tukul

Shelter materials available in nature: Poles, Grass
Shelter mat. available from local market: Poles, Grass

Three most needed NFIs:

Emergency shelter kits, Bedding sets, Mosquito nets

#### Food

Groups struggling most with food access:

Returnees, Host, community

Main source of food: Cultivation/Sale of livestock

Reason for lack of market access: Far from the village/neighbourhood

# **Nasue**





Location SSID: ssid\_SS1010\_0028

Postcode: SS101003 **IDPs** 0%

Accessibility: Accessible by foot

Community Leader: Yes 100% Returnees

Registration: No

Who is being registered: NA

No. IDPs: 0 Households: 0

Reason for displacement: NA

Origin of largest IDP group:

NA. NA

Origin of 2<sup>nd</sup> largest IDP group:

NA. NA

Mobility (IDPs)

Date of arrival of first IDP group:

Date of arrival of last IDP group: NA

Have the IDPs been displaced previously? No

Three main reasons preventing the majority of IDPs from returning:

Accessibility, Lack of food, House damaged/destroyed

Mobility (returnees)

Date of return of first returnee group: 2018-07-22 Date of return of last returnee group: 2018-11-09

Are there people displaced from this village / neighbourhood who have not returned yet?

Yes

Special needs

No. pregnant women: 15 No. breastfeeding mothers: 19

Total number of individuals with special needs: 79

Special needs include pregnant and breastfeeding women, separated, orphaned and unaccompanied children, persons with mental or physical disabilities, persons with chronic diseases or serious medical conditions and old people without caregivers.

**Protection** 

Main security provider in the village / neighbourhood: Self Organized

Health

Most common concern: Malaria Main provider: NA

Education

Type of facility: NA

Availability of learning supplies: NA Availability of teachers: NA

## No. returnees: 550 Households: 110

Reason for displacement: Conflict Origin of largest retunee group: Western Equatoria, Yambio







# Nasue (ssid\_SS1010\_0028) Western Equatoria, Yambio



Distance from main water source

## >20 min walking

Water fit for human drinking

No

People feel safe collecting water

No



% collapsed or in danger of shelters\*

## Unknown Not reported

Average occupants

## Unknown

Not reported

Market access (NFIs)

Yes



Conditions of most latrines

## Unknown

### Not reported

Evidence of open defecation

Yes

Hygiene promotion campaign

Access to food

No

Yes onsite

Unknown

Not reported

No

Frequency of food assistance

Market access (food)



Separate male / female latrines

#### Unknown

#### Not reported

Toilets / bathrooms lock from inside

#### Unknown

#### Not reported

Lighting around all toilets / bathrooms

Unknown

Not reported



Access to health facility

#### No

Distance from health facility

## Unknown Not reported

Exclusion from health services

Unknown

Not reported



Security provided at location

#### Yes

Common conflict-related incidents

#### Yes

Areas avoided by women / girls

Yes



Access to primary education

#### No

Distance to nearest education facility

## Unknown

#### Not reported

% children attending primary education

Unknown

Not reported

\*The share of collapsed and in danger of collapse shelters in the figure above refers to IDP/returnee shelters only.

#### **WASH**

Connections to functioning pipelines: No

Main water purification method: Boiling

Main water source for cooking / washing: Unprotected well

Main water source for drinking: Unprotected well

No. functioning boreholes: 0 Non-functioning: 0

Complaints about drinking water quality: Yes

Main problem with water: Odor/smell

Type of toilet: Open defecation No. garbage disposal points:

Main garbage disposal method: No waste disposal Is solid waste a problem? Yes

#### Shelter / NFIs

Main shelter type: Tukul

Shelter materials available in nature: Poles, Grass
Shelter mat. available from local market: Poles, Grass

Three most needed NFIs:

Emergency shelter kits, Kitchen sets, Bedding sets

#### Food

Groups struggling most with food access:

Returnees, Host, community

Main source of food: Cultivation/Sale of livestock

Reason for lack of market access: Far from the village/neighbourhood

# Nawangu





Location SSID: ssid\_SS1010\_0029

Postcode: SS101003 IDPs 0%

Accessibility: Accessible by foot

Community Leader: Yes Returnees 100%

Registration: No

Who is being registered: NA

No. IDPs: 0 Households: 0

Reason for displacement: NA

Origin of largest IDP group:

NA, NA

Origin of 2<sup>nd</sup> largest IDP group:

NA, NA

# Mobility (IDPs)

Date of arrival of first IDP group: NA Date of arrival of last IDP group: NA

Have the IDPs been displaced previously?

No

Three main reasons preventing the majority of IDPs from returning:

Accessibility, Lack of food, House damaged/destroyed

## Mobility (returnees)

Date of return of first returnee group: 2018-08-09 Date of return of last returnee group: 2018-11-20

Are there people displaced from this village / neighbourhood who have not returned yet?

Yes

Special needs

No. pregnant women: 3 No. breastfeeding mothers: 13

Total number of individuals with special needs: 55

Special needs include pregnant and breastfeeding women, separated, orphaned and unaccompanied children, persons with mental or physical disabilities, persons with chronic diseases or serious medical conditions and old people without caregivers.

#### **Protection**

Main security provider in the village / neighbourhood: Local Authorities

Health

Most common concern: Malaria Main provider: NA

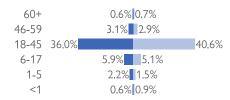
Education

Type of facility: NA

Availability of learning supplies: NA Availability of teachers: NA

# No. returnees: 545 Households: 109

Reason for displacement: Conflict Origin of largest retunee group: Western Equatoria, Yambio







## Nawangu (ssid\_SS1010\_0029) Western Equatoria, Yambio



Distance from main water source

## >20 min walking

Water fit for human drinking

No

People feel safe collecting water

No



% collapsed or in danger of shelters\*

## Unknown Not reported

Average occupants

## Unknown Not reported

Market access (NFIs)

No



Conditions of most latrines

## Unknown

### Not reported

Evidence of open defecation

Yes

Hygiene promotion campaign

No



Access to food

#### Yes onsite

Frequency of food assistance

#### Unknown

## Not reported

Market access (food)

No



Separate male / female latrines

#### Unknown

#### Not reported

Toilets / bathrooms lock from inside

#### Unknown

#### Not reported

Lighting around all toilets / bathrooms

Unknown

Not reported



Access to health facility

#### No

Distance from health facility

## Unknown Not reported

Exclusion from health services

Unknown

Not reported



Security provided at location

#### Yes

Common conflict-related incidents

#### No

Areas avoided by women / girls

Yes



Access to primary education

#### No

Distance to nearest education facility

## Unknown

#### Not reported

% children attending primary education

#### Unknown

Not reported

\*The share of collapsed and in danger of collapse shelters in the figure above refers to IDP/returnee shelters only.

#### **WASH**

Connections to functioning pipelines: No

Main water purification method: None

Main water source for cooking / washing: Protected well

Main water source for drinking: Unprotected well

No. functioning boreholes: 0 Non-functioning: 0

Complaints about drinking water quality: Yes

Main problem with water: Odor/smell

Type of toilet: Open defecation No. garbage disposal points:

Main garbage disposal method: Burning Is solid waste a problem? Yes

#### Shelter / NFIs

Main shelter type: Tukul

Shelter materials available in nature: Poles, Grass
Shelter mat. available from local market: Poles, Grass

Three most needed NFIs:

Emergency shelter kits, Kitchen sets, Bedding sets

#### Food

Groups struggling most with food access:

Returnees, Host, community

Main source of food: Cultivation/Sale of livestock

Reason for lack of market access: Far from the village/neighbourhood

# Ikpiro





Location SSID: ssid SS1010 0012

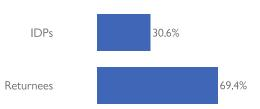
Postcode: SS101007

Accessibility: Accessible by foot

Community Leader: Yes

Registration: Yes, paper-based

Who is being registered: IDPs and returnees



No. IDPs: 190 Households: 30

Reason for displacement: Conflict

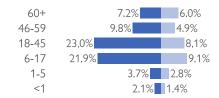
Origin of largest IDP group: Western Equatoria, Yambio Origin of 2<sup>nd</sup> largest IDP group: Western Equatoria, Yambio



Female Male

No. returnees: 430 Households: 78

Reason for displacement: Conflict Origin of largest retunee group: Western Equatoria, Yambio





Mobility (IDPs)

Date of arrival of first IDP group: 2015-07-01

Date of arrival of last IDP group:

2018-06-26

Have the IDPs been displaced previously?

Three main reasons preventing the majority of IDPs from returning:

Accessibility, Lack of food, House damaged/destroyed

Mobility (returnees)

Date of return of first returnee group: 2018-06-15

Date of return of last returnee group: 2018-11-06

Are there people displaced from this village / neighbourhood who have not returned yet? Yes

Special needs

No. pregnant women:

34

No. breastfeeding mothers:

19

Total number of individuals with special needs:

166

Special needs include pregnant and breastfeeding women, separated, orphaned and unaccompanied children, persons with mental or physical disabilities, persons with chronic diseases or serious medical conditions and old people without caregivers.

**Protection** 

Main security provider in the village / neighbourhood:

Community Leaders

Health

Most common concern:

Malaria

Main provider: NGO/INGO

Education

Type of facility: Formal Primary Education

Availability of learning supplies: No Availability of teachers: No



# Ikpiro (ssid\_SS1010\_0012) Western Equatoria, Yambio



Distance from main water source

## >20 min walking

Water fit for human drinking

No

People feel safe collecting water

No



% collapsed or in danger of shelters\*

## Unknown Not reported

Average occupants

## Unknown

Not reported Market access (NFIs)

Yes



Conditions of most latrines

## Unknown

## Not reported

Evidence of open defecation

Yes

Hygiene promotion campaign

No



Access to food

#### Yes onsite

Frequency of food assistance

#### Unknown

## Not reported

Market access (food)

Yes



Separate male / female latrines

#### Unknown

#### Not reported

Toilets / bathrooms lock from inside

#### Unknown

#### Not reported

Lighting around all toilets / bathrooms

## Unknown

Not reported



Access to health facility

#### Yes

Distance from health facility

#### Mobile clinic / HEW

Exclusion from health services

**Host Community** 

Shelter / NFIs

Food

Main shelter type:

Three most needed NFIs:



Security provided at location

#### Yes

Common conflict-related incidents

#### Yes

Areas avoided by women / girls

Yes



Access to primary education

#### Yes

Distance to nearest education facility

#### >10 km

% children attending primary education

25-50%

Poles, Grass Poles, Grass

\*The share of collapsed and in danger of collapse shelters in the figure above refers to IDP/returnee shelters only.

#### **WASH**

Connections to functioning pipelines: No

Main water purification method: None

Main water source for cooking / washing: Hand Pumps Main water source for drinking: Hand Pumps

No. functioning boreholes:

Complaints about drinking water quality: Main problem with water: Too far

Type of toilet: Open defecation No. garbage disposal points:

Main garbage disposal method: Garbage pit Non-functioning: 3

Is solid waste a problem? Yes

Groups struggling most with food access:

Shelter materials available in nature:

Shelter mat, available from local market:

IDPs, Returnees, Host, community

Bought with cash from market Main source of food:

Emergency shelter kits, Bedding sets, Child Clothing

Tukul

Reason for lack of market access: NA

# Kuzee





Location SSID: ssid SS1010 0014

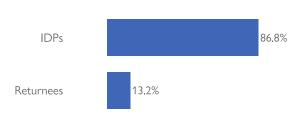
Postcode: SS101007

Accessibility: Accessible by foot

Community Leader: Yes

Registration: No

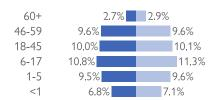
Who is being registered: NA



No. IDPs: 592 Households: 81

Reason for displacement: Conflict

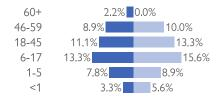
Origin of largest IDP group: Western Equatoria, Yambio Origin of 2<sup>nd</sup> largest IDP group: Western Equatoria, Yambio



Female Male

No. returnees: 90 Households: 18

Reason for displacement: Conflict Origin of largest retunee group: Western Equatoria, Yambio





Mobility (IDPs)

Date of arrival of first IDP group: 2017-07-25

Date of arrival of last IDP group:

2017-07-30

Have the IDPs been displaced previously?

Three main reasons preventing the majority of IDPs from returning:

Accessibility, Lack of safety, No livelihood

Mobility (returnees)

Date of return of first returnee group: 2018-08-17

Date of return of last returnee group: 2018-08-25

Are there people displaced from this village / neighbourhood who have not returned yet? Yes

Special needs

No. pregnant women:

10

No. breastfeeding mothers:

Total number of individuals with special needs:

53

Special needs include pregnant and breastfeeding women, separated, orphaned and unaccompanied children, persons with mental or physical disabilities, persons with chronic diseases or serious medical conditions and old people without caregivers.

**Protection** 

Main security provider in the village / neighbourhood:

Local Authorities

Health

Most common concern:

Malaria

Main provider: Government

Education

Type of facility: Formal Primary Education

Availability of learning supplies:

Yes

Availability of teachers:

No



# Kuzee (ssid\_SS1010\_0014) Western Equatoria, Yambio



Distance from main water source

#### <20 min walking

Water fit for human drinking

Yes

People feel safe collecting water

Yes



% collapsed or in danger of shelters\*

# Unknown Not reported

Average occupants

# Unknown

Not reported

Market access (NFIs)

Yes



Conditions of most latrines

#### Not so good

Evidence of open defecation

Yes

Hygiene promotion campaign

No



Access to food

#### Yes onsite

Frequency of food assistance

#### Unknown

## Not reported

Market access (food)

Yes



Separate male / female latrines

#### No

Toilets / bathrooms lock from inside

#### Yes

Lighting around all toilets / bathrooms

No



Access to health facility

#### Yes

Distance from health facility

## Off-site (>3 km)

Exclusion from health services

None



Security provided at location

#### Yes

Common conflict-related incidents

#### Yes

Areas avoided by women / girls

Yes



Access to primary education

#### Yes

Distance to nearest education facility

6-10 km

% children attending primary education

>75%

\*The share of collapsed and in danger of collapse shelters in the figure above refers to IDP/returnee shelters only.

#### **WASH**

Connections to functioning pipelines: No

Main water purification method: Tablets

Main water source for cooking / washing: Hand Pumps
Main water source for drinking: Hand Pumps

No. functioning boreholes: 9 Non-functioning: 6

Complaints about drinking water quality: No Main problem with water: NA

Type of toilet: Latrines No. garbage disposal points: NA

Main garbage disposal method: Garbage pit Is solid waste a problem? Yes

#### Shelter / NFIs

Main shelter type: Tukul

Shelter materials available in nature: Poles, Grass
Shelter mat. available from local market: Poles, Grass

Three most needed NFIs:

Emergency shelter kits, Hygiene kits, Mosquito nets

#### Food

Groups struggling most with food access:

Host, community

Main source of food:

Bought with cash from market

Reason for lack of market access: NA

270

# Mokongo





Location SSID: ssid SS1010 0017

Postcode: SS101007

Accessibility: Accessible by foot

Community Leader: Yes

Registration: Yes, paper-based

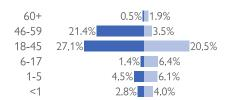
Who is being registered: IDPs only



No. IDPs: 425 Households: 85

Reason for displacement: Conflict

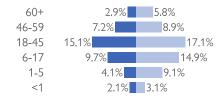
Origin of largest IDP group: Western Equatoria, Yambio Origin of 2<sup>nd</sup> largest IDP group: Western Equatoria, Yambio



Female Male

## No. returnees: 516 Households: 93

Reason for displacement: Conflict Origin of largest retunee group: Western Equatoria, Yambio





## Mobility (IDPs)

Date of arrival of first IDP group: 2015-07-09 Date of arrival of last IDP group:

2018-06-04

Have the IDPs been displaced previously?

Three main reasons preventing the majority of IDPs from returning:

Accessibility, Lack of food, House damaged/destroyed

## Mobility (returnees)

Date of return of first returnee group: 2018-08-12

Date of return of last returnee group: 2018-11-10

Are there people displaced from this village / neighbourhood who have not returned yet? Yes

## Special needs

No. pregnant women:

85

No. breastfeeding mothers:

206

Total number of individuals with special needs: 605

Special needs include pregnant and breastfeeding women, separated, orphaned and unaccompanied children, persons with mental or physical disabilities, persons with chronic diseases or serious medical conditions and old people without caregivers.

#### **Protection**

Main security provider in the village / neighbourhood:

Political Leaders

#### Health

Most common concern:

Malaria

Main provider: Government

### Education

Type of facility:

Formal Primary Education

Availability of learning supplies: No Availability of teachers: Yes



# Mokongo (ssid\_SS1010\_0017) Western Equatoria, Yambio



Distance from main water source

## >20 min walking

Water fit for human drinking

Yes

People feel safe collecting water

No



% collapsed or in danger of shelters\*

0-10%

Average occupants

1-4

Market access (NFIs)

Yes



Conditions of most latrines

### Unknown

### Not reported

Evidence of open defecation

Yes

Hygiene promotion campaign

Yes



Access to food

#### Yes onsite

Frequency of food assistance

## Unknown

## Not reported

Market access (food)

Yes



Separate male / female latrines

#### Unknown

#### Not reported

Toilets / bathrooms lock from inside

#### Unknown

#### Not reported

Lighting around all toilets / bathrooms

Unknown

Not reported



Access to health facility

#### Yes

Distance from health facility

## Off-site (>3 km)

Exclusion from health services

None



Security provided at location

#### Yes

Common conflict-related incidents

#### Yes

Areas avoided by women / girls

Yes



Access to primary education

#### Yes

Distance to nearest education facility

#### >10 km

% children attending primary education

>75%

\*The share of collapsed and in danger of collapse shelters in the figure above refers to IDP/returnee shelters only.

#### **WASH**

Connections to functioning pipelines: Yes

Main water purification method: Boiling

Main water source for cooking / washing: Hand Pumps Main water source for drinking: Hand Pumps

No. functioning boreholes: Non-functioning: 2

Complaints about drinking water quality: Main problem with water: Too far

Type of toilet: Open defecation No. garbage disposal points:

Main garbage disposal method: Garbage pit

Is solid waste a problem? Yes

Shelter / NFIs

Main shelter type: Tukul

Shelter materials available in nature: Poles, Rope, Grass Shelter mat. available from local market: Poles, Rope, Grass

Three most needed NFIs:

Emergency shelter kits, Bedding sets, Hygiene kits

#### Food

Groups struggling most with food access:

IDPs, Returnees, Host, community

Bought with cash from market Main source of food:

Reason for lack of market access: NA

# Nakuri Village





Location SSID: ssid SS1010 0022

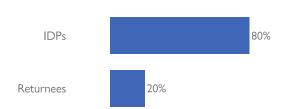
Postcode: SS101007

Accessibility: Accessible by foot

Community Leader: Yes

Registration: Yes, paper-based

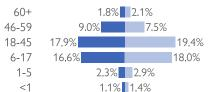
Who is being registered: IDPs only



No. IDPs: 1000 Households: 200

Reason for displacement: Conflict

Origin of largest IDP group: Western Equatoria, Yambio Origin of 2<sup>nd</sup> largest IDP group: Western Equatoria, Maridi

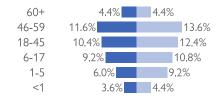




1.1% 1.4%

No. returnees: 250 Households: 50

Reason for displacement: Conflict Origin of largest retunee group: NA





Mobility (IDPs)

Date of arrival of first IDP group: 2017-05-10

Date of arrival of last IDP group:

2018-07-01

Have the IDPs been displaced previously?

Three main reasons preventing the majority of IDPs from returning:

Accessibility, Lack of food, Lack of safety

Mobility (returnees)

Date of return of first returnee group: 2015-02-10

Date of return of last returnee group: 2017-05-20

Are there people displaced from this village / neighbourhood who have not returned yet?

Special needs

No. pregnant women:

10

No. breastfeeding mothers:

841

Total number of individuals with special needs:

Special needs include pregnant and breastfeeding women, separated, orphaned and unaccompanied children, persons with mental or

943

physical disabilities, persons with chronic diseases or serious medical conditions and old people without caregivers.

**Protection** 

Main security provider in the village / neighbourhood:

Community Leaders

Health

Most common concern: Skin disease

Main provider: Government

Education

Type of facility: Formal Primary Education

Availability of learning supplies: Yes Availability of teachers: Yes



# Nakuri Village (ssid\_SS1010\_0022) Western Equatoria, Yambio



Distance from main water source

>20 min walking

Water fit for human drinking

No

People feel safe collecting water

Yes



% collapsed or in danger of shelters\*

Unknown Not reported

Average occupants

Unknown Not reported

Market access (NFIs)

Yes



Conditions of most latrines

Not so good

Evidence of open defecation

Yes

Hygiene promotion campaign

No



Access to food

No

Frequency of food assistance

Once a month

Market access (food)

No



Separate male / female latrines

No

Toilets / bathrooms lock from inside

No

Lighting around all toilets / bathrooms

No



Access to health facility

Yes

Distance from health facility

Off-site (>3 km)

Exclusion from health services

None



Security provided at location

Yes

Common conflict-related incidents

Yes

Areas avoided by women / girls

No



Access to primary education

Yes

Distance to nearest education facility

1-2 km

% children attending primary education

51-75%

\*The share of collapsed and in danger of collapse shelters in the figure above refers to IDP/returnee shelters only.

#### **WASH**

Connections to functioning pipelines: No
Main water purification method: None
Main water source for cooking / washing: Spring
Main water source for drinking: Spring

No. functioning boreholes: 2 Non-functioning: 1

Complaints about drinking water quality: Yes

Main problem with water: Too far

Type of toilet: Latrines No. garbage disposal points:

Main garbage disposal method: No waste disposal Is solid waste a problem? No

#### Shelter / NFIs

Main shelter type: Tukul

Shelter materials available in nature: Poles, Bamboo, Rope, Grass Shelter mat. available from local market: Poles, Bamboo, Rope, Grass

Three most needed NFIs:

Emergency shelter kits, Hygiene kits, Mosquito nets

#### Food

Groups struggling most with food access:

Main source of food: Food assistance

Reason for lack of market access: Far from the village/neighbourhood

NA

# **Napere**





Location SSID: ssid SS1010 0026

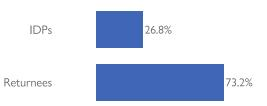
Postcode: SS101007

Accessibility: Accessible by foot

Community Leader: Yes

Registration: Yes, paper-based

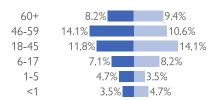
Who is being registered: IDPs, returnees and host community



No. IDPs: 85 Households: 15

Reason for displacement: Conflict

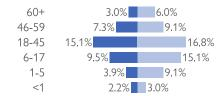
Origin of largest IDP group: Western Equatoria, Yambio Origin of 2<sup>nd</sup> largest IDP group: Western Equatoria, Yambio





No. returnees: 232 Households: 42

Reason for displacement: Conflict Origin of largest retunee group: Western Equatoria, Yambio





Mobility (IDPs)

Date of arrival of first IDP group: 2015-07-18

Date of arrival of last IDP group:

2018-05-01

Have the IDPs been displaced previously?

Three main reasons preventing the majority of IDPs from returning:

Accessibility, Lack of food, House damaged/destroyed

Mobility (returnees)

Date of return of first returnee group: 2018-07-21

Date of return of last returnee group: 2018-11-19

Are there people displaced from this village / neighbourhood who have not returned yet? Yes

Special needs

No. pregnant women:

42

No. breastfeeding mothers:

35

Total number of individuals with special needs: 348

Special needs include pregnant and breastfeeding women, separated, orphaned and unaccompanied children, persons with mental or physical disabilities, persons with chronic diseases or serious medical conditions and old people without caregivers.

**Protection** 

Main security provider in the village / neighbourhood:

Local Authorities

Health

Most common concern:

Malaria

Main provider: Government

Education

Type of facility: Formal Primary Education

Availability of learning supplies: No Availability of teachers: No



# Napere (ssid\_SS1010\_0026) Western Equatoria, Yambio



Distance from main water source

>20 min walking

Water fit for human drinking

No

People feel safe collecting water

No



% collapsed or in danger of shelters\*

0-10%

Average occupants

5-6

Market access (NFIs)

Yes



Conditions of most latrines

Unknown

Not reported

Evidence of open defecation

Yes

Hygiene promotion campaign

Yes



Access to food

Yes onsite

Frequency of food assistance

Unknown

Not reported

Market access (food)

Yes



Separate male / female latrines

Unknown

Not reported

Toilets / bathrooms lock from inside

Unknown

Not reported

Lighting around all toilets / bathrooms

Unknown

Not reported



Access to health facility

Yes

Distance from health facility

Off-site (>3 km)

Exclusion from health services

None



Security provided at location

Yes

Common conflict-related incidents

Yes

Areas avoided by women / girls

No



Access to primary education

Yes

Distance to nearest education facility

>10 km

% children attending primary education

51-75%

\*The share of collapsed and in danger of collapse shelters in the figure above refers to IDP/returnee shelters only.

#### **WASH**

Connections to functioning pipelines: No

Main water purification method: None

Main water source for cooking / washing: Hand Pumps
Main water source for drinking: Hand Pumps

No. functioning boreholes: 2 Non-functioning: 1

Complaints about drinking water quality: Yes

Main problem with water: Long queue

Type of toilet: Open defecation No. garbage disposal points:

Main garbage disposal method: Garbage pit Is solid waste a problem? Yes

#### Shelter / NFIs

Main shelter type: Tukul

Shelter materials available in nature: Poles, Rope, Grass Shelter mat. available from local market: Poles, Rope, Grass

Three most needed NFIs:

Emergency shelter kits, Bedding sets, Mosquito nets

Food

Groups struggling most with food access: IDPs, Returnees, Host, community

Main source of food: Bought with cash from market

Reason for lack of market access: NA

# Saura



2017-01-05



Location SSID: ssid SS1010 0035

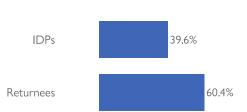
Postcode: SS101007

Accessibility: Accessible by foot

Community Leader: Yes

Registration: Yes, paper-based

Who is being registered: IDPs and returnees



No. IDPs: 265 Households: 53

Reason for displacement: Conflict

Origin of largest IDP group: Western Equatoria, Yambio Origin of 2<sup>nd</sup> largest IDP group: Western Equatoria, Yambio



Female Male

No. returnees: 405 Households: 73

Reason for displacement: Conflict Origin of largest retunee group: Western Equatoria, Yambio



Female Male Mobility (IDPs)

Date of arrival of first IDP group: 2015-03-15

Have the IDPs been displaced previously?

Three main reasons preventing the majority of IDPs from returning:

Lack of food, House damaged/destroyed, Lack of safety

**Mobility (returnees)** 

Date of return of first returnee group: 2018-09-30 Date of return of last returnee group: 2018-10-24

Are there people displaced from this village / neighbourhood who have not returned yet?

Yes

Special needs

No. pregnant women: 45

No. breastfeeding mothers: 19

Date of arrival of last IDP group:

Total number of individuals with special needs: 135

Special needs include pregnant and breastfeeding women, separated, orphaned and unaccompanied children, persons with mental or physical disabilities, persons with chronic diseases or serious medical conditions and old people without caregivers.

**Protection** 

Main security provider in the village / neighbourhood: Political Leaders

Health

Most common concern: Malaria Main provider: NGO/INGO

**Education** 

Type of facility: Formal Primary Education

Availability of learning supplies: No Availability of teachers: No



# Saura (ssid\_SS1010\_0035) Western Equatoria, Yambio



Distance from main water source

## >20 min walking

Water fit for human drinking

No

People feel safe collecting water

No



% collapsed or in danger of shelters\*

0-10%

Average occupants

5-6

Market access (NFIs)

Yes



Conditions of most latrines

## Unknown

Not reported

Evidence of open defecation

Yes

Hygiene promotion campaign

Access to food

No

No

Unknown

Not reported

Yes

Frequency of food assistance

Market access (food)



Access to health facility

Yes

Separate male / female latrines

Unknown

Not reported

Toilets / bathrooms lock from inside

Unknown

Not reported

Unknown

Not reported

Lighting around all toilets / bathrooms

Distance from health facility

On-site (>3 km)

Exclusion from health services

None



Security provided at location

Yes

Common conflict-related incidents

Yes

Areas avoided by women / girls

Yes



Access to primary education

Yes

Distance to nearest education facility

1-2 km

% children attending primary education

51-75%

NA

\*The share of collapsed and in danger of collapse shelters in the figure above refers to IDP/returnee shelters only.

#### **WASH**

Connections to functioning pipelines: No

Main water purification method: None

Main water source for cooking / washing: Hand Pumps
Main water source for drinking: Hand Pumps

No. functioning boreholes: 1 Non-functioning: 3

Complaints about drinking water quality: Yes

Main problem with water: Too far

Type of toilet: Open defecation No. garbage disposal points: (

Main garbage disposal method: No waste disposal Is solid waste a problem? Yes

#### Shelter / NFIs

Main shelter type: Tukul

Shelter materials available in nature: Poles, Bamboo, Rope, Grass Shelter mat. available from local market: Poles, Bamboo, Rope, Grass

Three most needed NFIs:

Emergency shelter kits, Bedding sets, Mosquito nets

#### Food

Groups struggling most with food access:

Main source of food: Bought with cash from market

Reason for lack of market access: NA

# Yambio Town





Location SSID: ssid\_SS1010\_0036

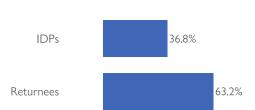
Postcode: SS101007

Accessibility: Accessible by foot

Community Leader: Yes

Registration: Yes, paper-based

Who is being registered: IDPs and returnees



No. IDPs: 276 Households: 55

Reason for displacement: Conflict

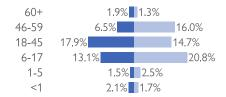
Origin of largest IDP group: Western Equatoria, Yambio Origin of 2<sup>nd</sup> largest IDP group: Western Equatoria, Yambio



Female Male

No. returnees: 475 Households: 86

Reason for displacement: Conflict Origin of largest retunee group: Western Equatoria, Yambio



Female Male

Mobility (IDPs)

Date of arrival of first IDP group: 2015-06-17

Date of arrival of last IDP group:

2018-06-06

Have the IDPs been displaced previously?

Three main reasons preventing the majority of IDPs from returning:

Accessibility, Lack of food, House damaged/destroyed

Mobility (returnees)

Date of return of first returnee group: 2018-08-10

Date of return of last returnee group: 2018-11-21

Are there people displaced from this village / neighbourhood who have not returned yet? Yes

Special needs

No. pregnant women:

No. breastfeeding mothers: 12

Total number of individuals with special needs: 124

Special needs include pregnant and breastfeeding women, separated, orphaned and unaccompanied children, persons with mental or physical disabilities, persons with chronic diseases or serious medical conditions and old people without caregivers.

**Protection** 

Main security provider in the village / neighbourhood: Self Organized

Health

Most common concern: Malaria Main provider: Government

Education

Type of facility: Formal Primary Education

Availability of learning supplies: No Availability of teachers: No



# Yambio Town (ssid SS1010 0036) Western Equatoria, Yambio



Distance from main water source

## <20 min walking

Water fit for human drinking

No

People feel safe collecting water

No



% collapsed or in danger of shelters\*

## Unknown Not reported

Average occupants

## Unknown Not reported

Market access (NFIs)

Yes



Conditions of most latrines

## Unknown

## Not reported

Evidence of open defecation

Yes

Hygiene promotion campaign

Yes



Access to food

#### Yes onsite

Frequency of food assistance

#### Unknown

## Not reported

Market access (food)

Yes



Separate male / female latrines

#### Unknown

#### Not reported

Toilets / bathrooms lock from inside

#### Unknown

#### Not reported

Lighting around all toilets / bathrooms

## Unknown

Not reported



Access to health facility

#### Yes

Distance from health facility

## Off-site (<3 km)

Exclusion from health services

None

Shelter / NFIs

Main shelter type:

Three most needed NFIs:



Security provided at location

#### Yes

Common conflict-related incidents

#### Yes

Areas avoided by women / girls

Yes



Access to primary education

#### Yes

Distance to nearest education facility

3-5 km

% children attending primary education

51-75%

Poles, Rope, Grass

Poles, Rope, Grass

\*The share of collapsed and in danger of collapse shelters in the figure above refers to IDP/returnee shelters only.

#### **WASH**

Connections to functioning pipelines: No

Main water purification method: **Tablets** 

Main water source for cooking / washing: Hand Pumps Main water source for drinking: Hand Pumps

No. functioning boreholes:

Complaints about drinking water quality:

Main problem with water: Odor/smell

Type of toilet: Open defecation No. garbage disposal points: 13

Main garbage disposal method: Burning

Non-functioning: 1

Is solid waste a problem? Yes

Food

Groups struggling most with food access:

Shelter materials available in nature:

Shelter mat. available from local market:

IDPs, Returnees, Host, community

Bought with cash from market Main source of food:

Emergency shelter kits, Bedding sets, Mosquito nets

Tukul

Reason for lack of market access: NA

280