

# Mobility Tracking Round 4

Village / Neighbourhood Assessment Catalogue

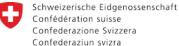
Central Equatoria

November-December 2018









# Table of Contents

Juba	1	Kangapo II		Muni	
-		Kinyiba	55	Bosodang	115
Bungu	4	Logili	57	Gigiging	117
Belle	1	Logu	59	Relier	119
Bungu Center	3	Merwa	61	Yebisak	121
Dolo		Wudo	63	Nyori	
Kuda	5	Lire		Dary	123
Sirimun	7	Likamerok	65	Gila	125
Ganji		Longira	67	Rego	. 23
Ganji Center	9	Mekir	69	Bori	127
Kuli Papa	11	Mere	71		127
Lirya		Romgi	73	Rejong	129
Lirya	13	Liwolo		Terekeka	
Lobonok	13	Gogorsua	75	Koka-Along	131
	4 5	Goloko	73 77	Terekeka	133
Lobonok	15	Мари	77 79	Tombek	
Morsak	17	·	77	Jolongo	135
Lokiliri		Nyepo	0.4	Tombek	137
Aru Junction	19	Kansuk	81	Wudu	139
Mangalla		Lovi Boma	83	Yei	141
Mangalla	21	Lainya	85		
Muniki		Kenyi		Yei Town	4.44
Munuki Block A, B, C	23	Kenyi	85	AIC Area	141
Northern Bari		Limbe	87	Christ the King	143
Gurei	2.5	Loka	89	Jigomoni	145
Hai Vetary centre	25 27		07	Luzira	147
Lemon Gaba	29	<i>Lainya</i> Bereka	91	Merkule S.P.C Lomuku	149 151
	31		91	Sobe	153
Luri Joppa	31	Lainya Logwili	93 95	St Peter Area	155
Rokon		Logwiii Loka round	95 97	St Peter Area	133
Rokon Center	33	Lukurubang	99		
Wonduruba					
Katigiri	35	Morobo	101		
Moje	37	Gulumbi			
Wonduruba	39	Igerima	101		
Kajo-Keji	41	Okaba	103		
Kangapo I		Kimba			
	41	Kanya	105		
Kigwo Boma	43	Kaya Two	107		
Leikor Boma Limi Boma		,			
Limi Boma Litoba Boma	45 47	Terekeka	109		
	47 49	Gemeiza			
Moiyo Boma	<del>4</del> 9 51	Ajut	109		
Pomoju Boma	53	Bambaari	111		
Saregoro Boma	33	Yabisk	113		

## Central Equatoria, Juba, Bungu

# Central Equatoria

# Belle



Location SSID: ssid SS0101 0002

Postcode: SS010101 **IDPs** 0%

Accessibility: Accessible by car

Community Leader: Yes 100% Returnees

Registration: No

Who is being registered: NA

No. IDPs: 0 Households: 0

Reason for displacement: NA

Origin of largest IDP group: NA. NA

Origin of 2<sup>nd</sup> largest IDP group:

NA. NA

#### Mobility (IDPs)

Date of arrival of first IDP group: Date of arrival of last IDP group: NA

Have the IDPs been displaced previously?

No

Three main reasons preventing the majority of IDPs from returning:

Lack of food, House damaged/destroyed, Lack of safety

#### Mobility (returnees)

Date of return of first returnee group: 2017-09-22 Date of return of last returnee group: 2018-12-10

Are there people displaced from this village / neighbourhood who have not returned yet?

Special needs

No. pregnant women: 15 No. breastfeeding mothers: 33

Total number of individuals with special needs: 201

Special needs include pregnant and breastfeeding women, separated, orphaned and unaccompanied children, persons with mental or physical disabilities, persons with chronic diseases or serious medical conditions and old people without caregivers.

**Protection** 

Main security provider in the village / neighbourhood: Community Leaders

Health

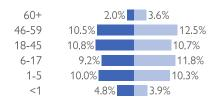
Most common concern: Malaria Main provider: Unknown

Education

Type of facility: Formal Primary Education

Availability of learning supplies: Yes Availability of teachers: No

## No. returnees: 610 Households: 122







# Belle (ssid\_SS0101\_0002) Central Equatoria, Juba



Distance from main water source

#### >20 min walking

Water fit for human drinking

Yes

People feel safe collecting water

Yes



% collapsed or in danger of shelters\*

#### Unknown Not reported

Average occupants

Unknown Not reported

Market access (NFIs)

No



Conditions of most latrines

#### Unknown Not reported

Evidence of open defecation

No

Hygiene promotion campaign

Yes



Access to food

#### Yes onsite

Frequency of food assistance

Once a month

Market access (food)

No



Separate male / female latrines

### Unknown

Not reported
Toilets / bathrooms lock from inside

Unknown

Not reported

Lighting around all toilets / bathrooms

Unknown

Not reported



Access to health facility

#### Yes

Distance from health facility

On-site (>3 km)

Exclusion from health services

None



Security provided at location

#### Yes

Common conflict-related incidents

#### Yes

Areas avoided by women / girls

No



Access to primary education

#### Yes

Distance to nearest education facility

1-2 km

% children attending primary education

<25%

\*The share of collapsed and in danger of collapse shelters in the figure above refers to IDP/returnee shelters only.

#### **WASH**

Connections to functioning pipelines: No
Main water purification method: None
Main water source for cooking / washing: Spring
Main water source for drinking: Spring

No. functioning boreholes: 0 Non-functioning: 0

Complaints about drinking water quality: Ye

Main problem with water: Odor/smell

Type of toilet: Open defecation No. garbage disposal points:

Main garbage disposal method: Compost Is solid waste a problem? Yes

#### Shelter / NFIs

Main shelter type: Tukul

Shelter materials available in nature: Poles, Bamboo, Rope, Grass

Shelter mat. available from local market: Grass

Three most needed NFIs:

Kitchen sets, Bedding sets, Mosquito nets

#### Food

Groups struggling most with food access:

Host, community

Main source of food: Food assistance

Reason for lack of market access: Far from the village/neighbourhood

# Central Equatoria, Juba, Bungu

# Central Equatoria

# **Bungu Center**



Location SSID: ssid\_SS0101\_0003

Postcode: SS010101 IDPs 0%

Accessibility: Accessible by foot

Community Leader: Yes Returnees 100%

Registration: No

Who is being registered: NA

No. IDPs: 0 Households: 0

Reason for displacement: NA

Origin of largest IDP group:

NA, NA

Origin of 2<sup>nd</sup> largest IDP group:

NA, NA

Mobility (IDPs)

Date of arrival of first IDP group: NA Date of arrival of last IDP group: NA

Have the IDPs been displaced previously?

Three main reasons preventing the majority of IDPs from returning:

Lack of food

**Mobility (returnees)** 

Date of return of first returnee group: 2017-07-17 Date of return of last returnee group: 2018-09-24

Are there people displaced from this village / neighbourhood who have not returned yet?

Yes

Special needs

No. pregnant women: 14 No. breastfeeding mothers: 16

Total number of individuals with special needs: 84

Special needs include pregnant and breastfeeding women, separated, orphaned and unaccompanied children, persons with mental or physical disabilities, persons with chronic diseases or serious medical conditions and old people without caregivers.

**Protection** 

Main security provider in the village / neighbourhood: NA

Health

Most common concern: Malaria Main provider: NA

Education

Type of facility: NA

Availability of learning supplies: NA Availability of teachers: NA

# No. returnees: 1750 Households: 370







# Bungu Center (ssid\_SS0101\_0003) Central Equatoria, Juba



Distance from main water source

#### >20 min walking

Water fit for human drinking

Yes

People feel safe collecting water

Yes



% collapsed or in danger of shelters\*

0-10%

Average occupants

5-6

Market access (NFIs)

Yes



Conditions of most latrines

#### Unknown

Not reported

Evidence of open defecation

Yes

Hygiene promotion campaign

Yes



Access to food

#### Yes onsite

Frequency of food assistance

Unknown

Not reported

Market access (food)

No



Separate male / female latrines

#### Unknown

Not reported

Toilets / bathrooms lock from inside

#### Unknown

Not reported

Lighting around all toilets / bathrooms

Unknown

Not reported



Access to health facility

#### No

Distance from health facility

#### Unknown Not reported

Exclusion from health services

Unknown

Not reported



Security provided at location

#### No

Common conflict-related incidents

#### Unknown

#### Not reported

Areas avoided by women / girls

Yes



Access to primary education

#### No

Distance to nearest education facility

#### Unknown

Not reported

% children attending primary education

Unknown

Not reported

\*The share of collapsed and in danger of collapse shelters in the figure above refers to IDP/returnee shelters only.

#### **WASH**

Connections to functioning pipelines: Yes
Main water purification method: None
Main water source for cooking / washing: Spring
Main water source for drinking: Spring

No. functioning boreholes: 2

Type of toilet: Open defecation

Non-functioning: 2

Complaints about drinking water quality: Yes

Main problem with water: Odor/smell

No. garbage disposal points:

Main garbage disposal method: No waste disposal

Is solid waste a problem? Yes

#### Shelter / NFIs

Main shelter type: Temporary shelter (Rakooba)

Shelter materials available in nature: Grass
Shelter mat. available from local market: Rope

Three most needed NFIs:

Emergency shelter kits, Bedding sets, Mosquito nets

#### Food

Groups struggling most with food access:

IDPs, Returnees, Host, community

Main source of food: Host Community Donation

Reason for lack of market access: Far from the village/neighbourhood

# Central Equatoria, Juba, Dolo

# Central Equatoria

# Kuda



Location SSID: ssid\_SS0101\_0013

Postcode: SS010102

Accessibility: Accessible by other means of transport

Community Leader: Yes

Registration: Yes, paper-based

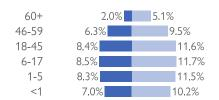
Who is being registered: Returnees only

IDPs 88.3%
Returnees 11.7%

No. IDPs: 5396 Households: 1079

Reason for displacement: Conflict

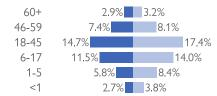
Origin of largest IDP group: Central Equatoria, Juba Origin of 2<sup>nd</sup> largest IDP group: Central Equatoria, Juba



Female Male

# No. returnees: 713 Households: 123

Reason for displacement: Conflict Origin of largest retunee group: Central Equatoria, Juba



Female Male

#### Mobility (IDPs)

Date of arrival of first IDP group: 2015-06-04 Date of arrival of last IDP group: 2016-01-03

Have the IDPs been displaced previously?

Three main reasons preventing the majority of IDPs from returning:

Accessibility, House damaged/destroyed, Lack of safety

#### Mobility (returnees)

Date of return of first returnee group: 2018-10-30 Date of return of last returnee group: 2018-11-09

Are there people displaced from this village / neighbourhood who have not returned yet? Yes

#### Special needs

No. pregnant women: 40 No. breastfeeding mothers: 6

Total number of individuals with special needs: 57

Special needs include pregnant and breastfeeding women, separated, orphaned and unaccompanied children, persons with mental or physical disabilities, persons with chronic diseases or serious medical conditions and old people without caregivers.

#### **Protection**

Main security provider in the village / neighbourhood: Community Leaders

#### Health

Most common concern: Malaria Main provider: Government

#### **Education**

Type of facility: Formal Primary Education

Availability of learning supplies: No Availability of teachers: Yes



# Kuda (ssid\_SS0101\_0013) Central Equatoria, Juba



Distance from main water source

#### >20 min walking

Water fit for human drinking

Yes

People feel safe collecting water

Yes



% collapsed or in danger of shelters\*

0-10%

Average occupants

1-4

Market access (NFIs)

Yes



Conditions of most latrines

#### Unknown

Not reported

Evidence of open defecation

No

Hygiene promotion campaign

No



Access to food

No

Frequency of food assistance

Unknown

Not reported

Market access (food)

Yes



Separate male / female latrines

#### Unknown

Not reported

Toilets / bathrooms lock from inside

#### Unknown

Not reported

Lighting around all toilets / bathrooms

Unknown

Not reported



Access to health facility

Yes

Distance from health facility

Off-site (>3 km)

Exclusion from health services

**IDPs** 



Security provided at location

Yes

Common conflict-related incidents

Yes

Areas avoided by women / girls

No



Access to primary education

Yes

Distance to nearest education facility

Unknown Not reported

% children attending primary education

25-50%

NA

\*The share of collapsed and in danger of collapse shelters in the figure above refers to IDP/returnee shelters only.

#### **WASH**

Connections to functioning pipelines: No

Main water purification method: None

Main water source for cooking / washing: Hand Pumps
Main water source for drinking: Hand Pumps

No. functioning boreholes: 4 Non-functioning: 0

Complaints about drinking water quality: Yes

Main problem with water: Taste

Type of toilet: Open defecation No. garbage disposal points: 0

Main garbage disposal method: No waste disposal Is solid waste a problem? No

#### Shelter / NFIs

Main shelter type: Tukul

Shelter materials available in nature: Poles, Rope, Grass Shelter mat. available from local market: Poles, Rope, Grass

Three most needed NFIs:

Emergency shelter kits, Kitchen sets, Adult Clothing

#### Food

Groups struggling most with food access:

Main source of food: Cultivation/Sale of livestock

Reason for lack of market access: NA

## Central Equatoria, Juba, Dolo

# Central Equatoria

# Sirimun



Location SSID: ssid\_SS0101\_0035

Postcode: SS010102

Accessibility: Accessible by other means of transport

Community Leader: Yes

Registration: Yes, paper-based

Who is being registered: Returnees only

**IDPs** 88,8% Returnees

No. IDPs: 6245 Households: 1249

Reason for displacement: Conflict

Origin of largest IDP group: Central Equatoria, Juba Origin of 2<sup>nd</sup> largest IDP group: Central Equatoria, Juba

60+	2.8%	5.7%
46-59	5.5%	13.2%
18-45	6.6%	13.5%
6-17	7.0%	13.3%
1-5	6.2%	13.1%
<1	4.8%	8.3%

Female Male

## Mobility (IDPs)

Date of arrival of first IDP group: Date of arrival of last IDP group: 2015-06-20 2016-01-01

Have the IDPs been displaced previously?

Three main reasons preventing the majority of IDPs from returning:

Accessibility, Lack of food

#### Mobility (returnees)

Date of return of first returnee group: 2018-11-05 Date of return of last returnee group: 2018-12-06

Are there people displaced from this village / neighbourhood who have not returned yet?

### Special needs

No. pregnant women: 15 No. breastfeeding mothers: 25

Total number of individuals with special needs: 46

Special needs include pregnant and breastfeeding women, separated, orphaned and unaccompanied children, persons with mental or physical disabilities, persons with chronic diseases or serious medical conditions and old people without caregivers.

#### **Protection**

Main security provider in the village / neighbourhood: Local Authorities

#### Health

Respiratory infections Most common concern: Main provider: Government

#### Education

Type of facility: Formal Primary Education

Availability of learning supplies: Yes Availability of teachers: Yes

## No. returnees: 786 Households: 157

60+	2.4%	7.4%
46-59	8.0%	10.1%
18-45	8.8%	11.3%
6-17	8.5%	11.1%
1-5	7.4%	10.3%
<1	5.2%	9.5%





# Sirimun (ssid\_SS0101\_0035) Central Equatoria, Juba



Distance from main water source

#### >20 min walking

Water fit for human drinking

#### Yes

People feel safe collecting water

No



% collapsed or in danger of shelters\*

# Unknown Not reported

Average occupants

#### Unknown

Not reported

Market access (NFIs)

Yes



Conditions of most latrines

#### Unknown

#### Not reported

Evidence of open defecation

#### Yes

Hygiene promotion campaign

No



Access to food

#### Yes offsite

Frequency of food assistance

#### Never

Market access (food)

Yes



Separate male / female latrines

#### Unknown

# Not reported Toilets / bathrooms lock from inside

No

Lighting around all toilets / bathrooms

Yes



Access to health facility

#### Yes

Distance from health facility

#### On-site (>3 km)

Exclusion from health services

**IDPs** 



Security provided at location

#### Yes

Common conflict-related incidents

#### No

Areas avoided by women / girls

No



Access to primary education

#### Yes

Distance to nearest education facility

#### 1-2 km

% children attending primary education

51-75%

Returnees

\*The share of collapsed and in danger of collapse shelters in the figure above refers to IDP/returnee shelters only.

#### **WASH**

Connections to functioning pipelines: No

Main water purification method: None

Main water source for cooking / washing: Surface water
Main water source for drinking: Hand Pumps

No. functioning boreholes: 2 Non-functioning: 4

Complaints about drinking water quality: No Main problem with water: NA

Type of toilet: Individual toilets No. garbage disposal points: O

Main garbage disposal method: No waste disposal Is solid waste a problem? No

#### Shelter / NFIs

Main shelter type: Tukul

Shelter materials available in nature: Poles, Rope, Grass Shelter mat. available from local market: Poles, Rope, Grass

Three most needed NFIs:

Main source of food:

Emergency shelter kits, Mosquito nets, Adult Clothing

#### Food

Groups struggling most with food access:

Food assistance

Reason for lack of market access:

8

## Central Equatoria, Juba, Ganji



# Ganji Center



Location SSID: ssid\_SS0101\_0006

Postcode: SS010103 IDPs 0%

Accessibility: Accessible by car

Community Leader: Yes Returnees 100%

Registration: No

Who is being registered: NA

No. IDPs: 0 Households: 0

Reason for displacement: NA

Origin of largest IDP group:

NA, NA

Origin of 2<sup>nd</sup> largest IDP group:

NA, NA

### Mobility (IDPs)

Date of arrival of first IDP group: NA Date of arrival of last IDP group: NA

Have the IDPs been displaced previously?

No

Three main reasons preventing the majority of IDPs from returning:

Lack of food, House damaged/destroyed, No livelihood

#### Mobility (returnees)

Date of return of first returnee group: NA Date of return of last returnee group: 2018-12-20

Are there people displaced from this village / neighbourhood who have not returned yet?

Yes

Special needs

No. pregnant women: 42 No. breastfeeding mothers: 50

Total number of individuals with special needs: 258

Special needs include pregnant and breastfeeding women, separated, orphaned and unaccompanied children, persons with mental or physical disabilities, persons with chronic diseases or serious medical conditions and old people without caregivers.

**Protection** 

Main security provider in the village / neighbourhood: Local Authorities

Health

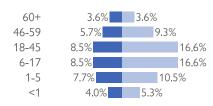
Most common concern: Malaria Main provider: Local Clinic

Education

Type of facility: NA

Availability of learning supplies: NA Availability of teachers: NA

# No. returnees: 247 Households: 47







# Ganji Center (ssid\_SS0101\_0006) Central Equatoria, Juba



Distance from main water source

#### >20 min walking

Water fit for human drinking

Yes

People feel safe collecting water

Yes



% collapsed or in danger of shelters\*

#### Unknown Not reported

Average occupants

Unknown Not reported

Market access (NFIs)

Yes



Conditions of most latrines

#### Unknown

Not reported

Evidence of open defecation

Yes

Hygiene promotion campaign

Access to food

No

Yes onsite

Unknown

Not reported

No

Frequency of food assistance

Market access (food)

Non-functioning: 2



Separate male / female latrines

Unknown

Not reported

Toilets / bathrooms lock from inside

Unknown

Not reported

Lighting around all toilets / bathrooms

Unknown

Not reported

Access to health facility

#### Yes

Distance from health facility

On-site (>3 km)

Exclusion from health services

None



Security provided at location

#### Yes

Common conflict-related incidents

#### Unknown

#### Not reported

Areas avoided by women / girls

Yes



Access to primary education

#### No

Distance to nearest education facility

#### Unknown

Not reported

% children attending primary education

Unknown

Not reported

\*The share of collapsed and in danger of collapse shelters in the figure above refers to IDP/returnee shelters only.

#### **WASH**

Connections to functioning pipelines: Yes
Main water purification method: None
Main water source for cooking / washing: Spring
Main water source for drinking: Spring

No. functioning boreholes: 2

Complaints about drinking water quality: Yes

Main problem with water: Odor/smell

Type of toilet: Open defecation No. garbage disposal points:

Main garbage disposal method: No waste disposal Is solid waste a problem? No

#### Shelter / NFIs

Main shelter type: Tukul

Shelter materials available in nature: Bamboo, Rope, Grass

Shelter mat. available from local market: Grass

Three most needed NFIs:

Emergency shelter kits, Bedding sets, Mosquito nets

#### Food

Groups struggling most with food access:

Returnees, Host, community

Main source of food: Host Community Donation Reason for lack of market access: Due to Conflict

## Central Equatoria, Juba, Ganji



# Kuli Papa



Location SSID: ssid\_SS0101\_0014

Postcode: SS010103 IDPs 0%

Accessibility: Accessible by car

Community Leader: Yes Returnees 100%

Registration: Unknown

Who is being registered: NA

No. IDPs: 0 Households: 0

Reason for displacement: NA Origin of largest IDP group:

NA. NA

Origin of 2<sup>nd</sup> largest IDP group:

NA. NA

Mobility (IDPs)

Date of arrival of first IDP group: NA Date of arrival of last IDP group: NA

Have the IDPs been displaced previously?

No

Three main reasons preventing the majority of IDPs from returning:

Accessibility, Lack of food, House damaged/destroyed

**Mobility (returnees)** 

Date of return of first returnee group: 2017-07-12 Date of return of last returnee group: 2018-10-18

Are there people displaced from this village / neighbourhood who have not returned yet?

Yes

Special needs

No. pregnant women: 10 No. breastfeeding mothers: 1

Total number of individuals with special needs: 97

Special needs include pregnant and breastfeeding women, separated, orphaned and unaccompanied children, persons with mental or physical disabilities, persons with chronic diseases or serious medical conditions and old people without caregivers.

**Protection** 

Main security provider in the village / neighbourhood: NA

Health

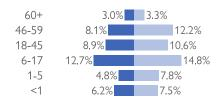
Most common concern: Malaria Main provider: Local Clinic

Education

Type of facility: NA

Availability of learning supplies: NA Availability of teachers: NA

# No. returnees: 640 Households: 128







# Kuli Papa (ssid SS0101 0014) Central Equatoria, Juba



Distance from main water source

#### >20 min walking

Water fit for human drinking

Yes

People feel safe collecting water

Yes



% collapsed or in danger of shelters\*

#### Unknown Not reported

Average occupants

Unknown Not reported

Market access (NFIs)

No



Conditions of most latrines

#### Unknown

#### Not reported

Evidence of open defecation

No

Hygiene promotion campaign

Access to food

No

Yes onsite

Unknown

Not reported

No

Frequency of food assistance

Market access (food)



Separate male / female latrines

Unknown

Not reported

Toilets / bathrooms lock from inside

Unknown

Not reported

Unknown

Not reported

Lighting around all toilets / bathrooms

Access to health facility

#### Yes

Distance from health facility

Off-site (<3 km)

Exclusion from health services

None



Security provided at location

#### No

Common conflict-related incidents

#### Yes

Areas avoided by women / girls

No



Access to primary education

#### No

Distance to nearest education facility

#### Unknown

Not reported

% children attending primary education

Unknown

Not reported

\*The share of collapsed and in danger of collapse shelters in the figure above refers to IDP/returnee shelters only.

#### **WASH**

Connections to functioning pipelines: No Main water purification method: None Main water source for cooking / washing: Spring Main water source for drinking: Spring

No. functioning boreholes:

Complaints about drinking water quality:

Main problem with water: Odor/smell

Type of toilet: Open defecation No. garbage disposal points:

Main garbage disposal method: Unknown Is solid waste a problem? No

Non-functioning: 8

Groups struggling most with food access: Returnees Main source of food: Bought with cash from market

Far from the village/neighbourhood Reason for lack of market access:



Main shelter type: Temporary shelter (Rakooba)

Shelter materials available in nature: Poles, Bamboo, Rope, Grass

Shelter mat, available from local market: None

Three most needed NFIs:

Emergency shelter kits, Bedding sets, Mosquito nets

Food

## Central Equatoria, Juba, Lirya



# Lirya



Location SSID: ssid\_SS0101\_0016

Postcode: SS010107 IDPs 0%

Accessibility: Accessible by car

Community Leader: Yes Returnees 100%

Registration: Yes, paper-based

Who is being registered: Returnees only

No. IDPs: 0 Households: 0

Reason for displacement: NA

Origin of largest IDP group:

NA, NA

Origin of 2<sup>nd</sup> largest IDP group:

NA, NA

### Mobility (IDPs)

Date of arrival of first IDP group: NA Date of arrival of last IDP group: NA

Have the IDPs been displaced previously?

1 10

Three main reasons preventing the majority of IDPs from returning:

Unknown

#### **Mobility (returnees)**

Date of return of first returnee group: 2017-07-10 Date of return of last returnee group: 2018-12-12

Are there people displaced from this village / neighbourhood who have not returned yet? Yes

Special needs

No. pregnant women: 49 No. breastfeeding mothers: 115

Total number of individuals with special needs: 304

Special needs include pregnant and breastfeeding women, separated, orphaned and unaccompanied children, persons with mental or physical disabilities, persons with chronic diseases or serious medical conditions and old people without caregivers.

**Protection** 

Main security provider in the village / neighbourhood: Local Authorities

Health

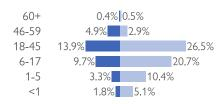
Most common concern: Malaria Main provider: Government

Education

Type of facility: Formal Primary Education

Availability of learning supplies: Yes Availability of teachers: Yes

## No. returnees: 3552 Households: 711







# Lirya (ssid\_SS0101\_0016) Central Equatoria, Juba



Distance from main water source

#### >20 min walking

Water fit for human drinking

Yes

People feel safe collecting water

Yes



% collapsed or in danger of shelters\*

#### Unknown Not reported

Average occupants

Unknown

Not reported

Market access (NFIs)

No



Conditions of most latrines

#### Not so good

Evidence of open defecation

Yes

Hygiene promotion campaign

Yes



Access to food

#### Yes onsite

Frequency of food assistance

Unknown

Not reported

Market access (food)

Yes



Separate male / female latrines

No

Toilets / bathrooms lock from inside

No

Lighting around all toilets / bathrooms

No



Access to health facility

Yes

Distance from health facility

On-site (<3 km)

Exclusion from health services

None



Security provided at location

Yes

Common conflict-related incidents

Yes

Areas avoided by women / girls

Yes



Access to primary education

Yes

Distance to nearest education facility

3-5 km

% children attending primary education

>75%

\*The share of collapsed and in danger of collapse shelters in the figure above refers to IDP/returnee shelters only.

#### **WASH**

Connections to functioning pipelines: No

Main water purification method: Boiling

Main water source for cooking / washing: Hand Pumps Main water source for drinking: Hand Pumps

No. functioning boreholes: 11 Non-functioning: 7

Complaints about drinking water quality: No Main problem with water: NA

Type of toilet: Latrines No. garbage disposal points:

Main garbage disposal method: Compost

Is solid waste a problem? Yes

Shelter / NFIs

Main shelter type: Tukul

Shelter materials available in nature: Poles, Bamboo, Rope, Grass

Shelter mat. available from local market:

Poles, Bamboo, Rope, Grass

Three most needed NFIs:

Kitchen sets, Bedding sets, Hygiene kits

Food

Groups struggling most with food access: Returnees Bought with cash from market Main source of food:

Reason for lack of market access: NA

# Central Equatoria, Juba, Lobonok

# Central Equatoria

# Lobonok



Location SSID: ssid\_SS0101\_0017

Postcode: SS010108 **IDPs** 0%

Accessibility: Accessible by car

Community Leader: Yes 100% Returnees

Registration: Yes, paper-based

Who is being registered: Returnees only

No. IDPs: 0 Households: 0

Reason for displacement: NA Origin of largest IDP group:

NA. NA

Origin of 2<sup>nd</sup> largest IDP group:

NA. NA

### Mobility (IDPs)

Date of arrival of first IDP group: Date of arrival of last IDP group: NA

Have the IDPs been displaced previously? No

Three main reasons preventing the majority of IDPs from returning:

Lack of food, House damaged/destroyed, Lack of safety

#### Mobility (returnees)

Date of return of first returnee group: 2017-07-09 Date of return of last returnee group: 2017-12-15

Are there people displaced from this village / neighbourhood who have not returned yet?

Special needs

No. pregnant women: 30 No. breastfeeding mothers: 50

Total number of individuals with special needs: 248

Special needs include pregnant and breastfeeding women, separated, orphaned and unaccompanied children, persons with mental or physical disabilities, persons with chronic diseases or serious medical conditions and old people without caregivers.

**Protection** 

Main security provider in the village / neighbourhood: Community Leaders

Health

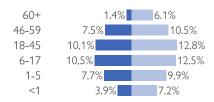
Most common concern: Malaria Main provider: NA

Education

Type of facility: Formal Primary Education

Availability of learning supplies: No

### No. returnees: 3278 Households: 548







# Lobonok (ssid\_SS0101\_0017) Central Equatoria, Juba



Distance from main water source

#### >20 min walking

Water fit for human drinking

Yes

People feel safe collecting water

Yes



% collapsed or in danger of shelters\*

#### Unknown Not reported

Average occupants

#### Unknown Not reported

Market access (NFIs)

No



Conditions of most latrines

#### Unknown

**Not reported**Evidence of open defecation

Yes

Hygiene promotion campaign

Yes



Access to food

#### Yes onsite

Frequency of food assistance

#### Unknown

Not reported

Market access (food)

No



Separate male / female latrines

#### Unknown

Not reported
Toilets / bathrooms lock from inside

#### Unknown

#### Not reported

Lighting around all toilets / bathrooms

Unknown

Not reported



Access to health facility

#### No

Distance from health facility

#### Unknown Not reported

Exclusion from health services

Unknown

Not reported



Security provided at location

#### Yes

Common conflict-related incidents

#### Yes

Areas avoided by women / girls

Yes



Access to primary education

#### Yes

Distance to nearest education facility

3-5 km

% children attending primary education

25-50%

\*The share of collapsed and in danger of collapse shelters in the figure above refers to IDP/returnee shelters only.

#### **WASH**

Connections to functioning pipelines: No
Main water purification method: None
Main water source for cooking / washing: Spring
Main water source for drinking: Spring

No. functioning boreholes: 8 Non-functioning: 2

Complaints about drinking water quality: Ye

Main problem with water: Odor/smell

Type of toilet: Open defecation No. garbage disposal points:

Main garbage disposal method: Garbage pit Is solid waste a problem? No

#### Shelter / NFIs

Main shelter type: Temporary shelter (Rakooba)

Shelter materials available in nature: Grass
Shelter mat. available from local market: Grass

Three most needed NFIs:

Emergency shelter kits, Bedding sets, Mosquito nets

#### Food

Groups struggling most with food access: Returnees, Host, community

Main source of food: Cultivation/Sale of livestock

Reason for lack of market access: Far from the village/neighbourhood

# Central Equatoria, Juba, Lobonok



# Morsak



Location SSID: ssid\_SS0101\_0026

Postcode: SS010108 IDPs 0%

Accessibility: Accessible by car

Community Leader: Yes Returnees 100%

Registration: Yes, paper-based

Who is being registered: Returnees only

No. IDPs: 0 Households: 0

Reason for displacement: NA Origin of largest IDP group:

NA. NA

Origin of 2<sup>nd</sup> largest IDP group:

NA, NA

Mobility (IDPs)

Date of arrival of first IDP group: NA Date of arrival of last IDP group: NA

Have the IDPs been displaced previously?

No

Three main reasons preventing the majority of IDPs from returning:

Accessibility, Lack of food, House damaged/destroyed

**Mobility (returnees)** 

Date of return of first returnee group: NA

Date of return of last returnee group: NA

Are there people displaced from this village / neighbourhood who have not returned yet?

Special needs

No. pregnant women: 21 No. breastfeeding mothers: 30

Total number of individuals with special needs: 166

Special needs include pregnant and breastfeeding women, separated, orphaned and unaccompanied children, persons with mental or physical disabilities, persons with chronic diseases or serious medical conditions and old people without caregivers.

**Protection** 

Main security provider in the village / neighbourhood: Community Leaders

Health

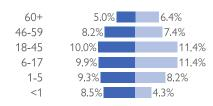
Most common concern: Malaria Main provider: NA

Education

Type of facility: Formal Primary Education

Availability of learning supplies: Yes Availability of teachers: Yes

# No. returnees: 1430 Households: 227







# Morsak (ssid\_SS0101\_0026) Central Equatoria, Juba



Distance from main water source

#### >20 min walking

Water fit for human drinking

Yes

People feel safe collecting water

Yes



% collapsed or in danger of shelters\*

#### Unknown Not reported

Average occupants

Unknown Not reported

Market access (NFIs)

Yes



Conditions of most latrines

#### Unknown

Not reported

Evidence of open defecation

No

Hygiene promotion campaign

Unknown

Not reported



Access to food

#### Yes onsite

Frequency of food assistance

Unknown

Not reported

Market access (food)

No



Separate male / female latrines

#### Unknown

Not reported

Toilets / bathrooms lock from inside

#### Unknown

Not reported

Lighting around all toilets / bathrooms

Unknown

Not reported



Access to health facility

#### No

Distance from health facility

#### Unknown Not reported

Exclusion from health services

Unknown

Not reported



Security provided at location

#### Yes

Common conflict-related incidents

No

Areas avoided by women / girls

Yes



Access to primary education

#### Yes

Distance to nearest education facility

1-2 km

% children attending primary education

25-50%

\*The share of collapsed and in danger of collapse shelters in the figure above refers to IDP/returnee shelters only.

#### **WASH**

Connections to functioning pipelines: Yes

Main water purification method: None

Main water source for cooking / washing: Piped water supply
Main water source for drinking: Piped water supply

No. functioning boreholes: 1 Non-functioning: 2

Complaints about drinking water quality: Ye

Main problem with water: Odor/smell

Type of toilet: Open defecation No. garbage disposal points:

Main garbage disposal method: Burning Is solid waste a problem? No

#### Shelter / NFIs

Main shelter type: Temporary shelter (Rakooba)

Shelter materials available in nature: Grass
Shelter mat. available from local market: Grass

Three most needed NFIs:

Emergency shelter kits, Bedding sets, Mosquito nets

#### Food

Groups struggling most with food access:

Returnees, Host, community

Main source of food: Host Community Donation

Reason for lack of market access: Far from the village/neighbourhood

## Central Equatoria, Juba, Lokiliri

# Central Equatoria

# **Aru Junction**

IOM DISPLACEMENT TRACKING MATRIX SOUTH SUDAN

Location SSID: ssid\_SS0101\_0001

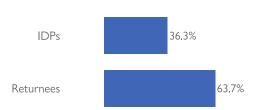
Postcode: SS010109

Accessibility: Accessible by car

Community Leader: Yes

Registration: No

Who is being registered: NA

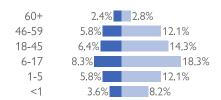


No. IDPs: 503 Households: 67

Reason for displacement: Conflict

Origin of largest IDP group: Central Equatoria, Juba Origin of 2<sup>nd</sup> largest IDP group:

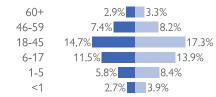
NA. NA



Female Male

No. returnees: 882 Households: 150

Reason for displacement: Conflict Origin of largest retunee group: Central Equatoria, Juba



Female Male Mobility (IDPs)

Date of arrival of first IDP group: NA Date of arrival of last IDP group: NA

Have the IDPs been displaced previously?

Unknown

Three main reasons preventing the majority of IDPs from returning:

NA

**Mobility (returnees)** 

Date of return of first returnee group: 2017-06-06 Date of return of last returnee group: 2018-05-11

Are there people displaced from this village / neighbourhood who have not returned yet?

Yes

Special needs

No. pregnant women: 45 No. breastfeeding mothers: 71

Total number of individuals with special needs: 622

Special needs include pregnant and breastfeeding women, separated, orphaned and unaccompanied children, persons with mental or physical disabilities, persons with chronic diseases or serious medical conditions and old people without caregivers.

**Protection** 

Main security provider in the village / neighbourhood: Police militia

Health

Most common concern: Malaria Main provider: NGO/INGO

Education

Type of facility: NA

Availability of learning supplies: NA Availability of teachers: NA



# Aru Junction (ssid\_SS0101\_0001) Central Equatoria, Juba



Distance from main water source

#### <20 min walking

Water fit for human drinking

Yes

People feel safe collecting water

Yes



% collapsed or in danger of shelters\*

#### Unknown Not reported

Average occupants

#### Unknown Not reported

Market access (NFIs)

Yes



Conditions of most latrines

#### Unknown

#### Not reported

Evidence of open defecation

Yes

Hygiene promotion campaign

No



Access to food

#### No

Frequency of food assistance

#### Unknown

#### Not reported

Market access (food)

Yes



Separate male / female latrines

#### Unknown

#### Not reported

Toilets / bathrooms lock from inside

#### Unknown

#### Not reported

Lighting around all toilets / bathrooms

Unknown

Not reported



Access to health facility

#### Yes

Distance from health facility

#### On-site (<3 km)

Exclusion from health services

None



Security provided at location

#### Yes

Common conflict-related incidents

#### No

Areas avoided by women / girls

Yes



Access to primary education

#### No

Distance to nearest education facility

## Unknown

#### Not reported

% children attending primary education

#### Unknown

NA

Not reported

\*The share of collapsed and in danger of collapse shelters in the figure above refers to IDP/returnee shelters only.

#### **WASH**

Connections to functioning pipelines: No

Main water purification method: Boiling

Main water source for cooking / washing: Hand Pumps
Main water source for drinking: Hand Pumps

No. functioning boreholes: 4 Non-functioning: 15

Complaints about drinking water quality: Ye

Main problem with water: Odor/smell

Type of toilet: Open defecation No. garbage disposal points:

Main garbage disposal method: No waste disposal Is solid waste a problem? Yes

#### Shelter / NFIs

Main shelter type: Tukul

Shelter materials available in nature: Poles, Rope, Grass Shelter mat. available from local market: Poles, Rope, Grass

Three most needed NFIs:

Emergency shelter kits, Kitchen sets, Bedding sets

#### Food

Groups struggling most with food access:

Main source of food: Bought with cash from market

Reason for lack of market access: NA

## Central Equatoria, Juba, Mangalla



# Mangalla



Location SSID: ssid SS0101 0021

Postcode: SS010110 **IDPs** 0%

Accessibility: Accessible by car

Community Leader: Yes 100% Returnees

Registration: Yes, paper-based

Who is being registered: Returnees only

No. IDPs: 0 Households: 0

Reason for displacement: NA

Origin of largest IDP group:

NA. NA

Origin of 2<sup>nd</sup> largest IDP group:

NA. NA

#### Mobility (IDPs)

Date of arrival of first IDP group: Date of arrival of last IDP group: 2017-12-01 2017-12-01

Have the IDPs been displaced previously?

Three main reasons preventing the majority of IDPs from returning:

Lack of food

#### Mobility (returnees)

Date of return of first returnee group: 2017-07-23 Date of return of last returnee group: 2017-12-13

Are there people displaced from this village / neighbourhood who have not returned yet?

Special needs

No. pregnant women: 87 No. breastfeeding mothers: 56

Total number of individuals with special needs: 378

Special needs include pregnant and breastfeeding women, separated, orphaned and unaccompanied children, persons with mental or physical disabilities, persons with chronic diseases or serious medical conditions and old people without caregivers.

**Protection** 

Main security provider in the village / neighbourhood: Local Authorities

Health

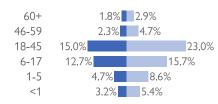
Most common concern: Malaria Main provider: NGO/INGO

Education

Type of facility: Formal Primary Education

Availability of learning supplies: Yes Availability of teachers: Yes

## No. returnees: 2012 Households: 334







# Mangalla (ssid SS0101 0021) Central Equatoria, Juba



Distance from main water source

#### >20 min walking

Water fit for human drinking

Yes

People feel safe collecting water

Yes



% collapsed or in danger of shelters\*

#### Unknown Not reported

Average occupants

Unknown

Not reported

Market access (NFIs)

No



Conditions of most latrines

#### Good / Hygienic

Evidence of open defecation

Yes

Hygiene promotion campaign

Yes



Access to food

#### Yes onsite

Frequency of food assistance

Unknown

Not reported

Market access (food)

Yes



Separate male / female latrines

No

Toilets / bathrooms lock from inside

No

Lighting around all toilets / bathrooms

No



Access to health facility

Yes

Distance from health facility

On-site (<3 km)

Exclusion from health services

**Host Community** 



Security provided at location

Yes

Common conflict-related incidents

Yes

Areas avoided by women / girls

No



Access to primary education

Yes

Distance to nearest education facility

3-5 km

% children attending primary education

51-75%

\*The share of collapsed and in danger of collapse shelters in the figure above refers to IDP/returnee shelters only.

#### **WASH**

Connections to functioning pipelines: No

Main water purification method: Boiling

Main water source for cooking / washing: Ponds/canals Main water source for drinking: Hand Pumps

No. functioning boreholes: Non-functioning: 2

Complaints about drinking water quality: Main problem with water: NA

Type of toilet: Latrines No. garbage disposal points:

Main garbage disposal method: Compost

Is solid waste a problem? Yes

#### Shelter / NFIs

Main shelter type: Temporary shelter (Rakooba)

Shelter materials available in nature: Poles, Bamboo, Rope, Grass Shelter mat. available from local market: Poles, Bamboo, Rope, Grass

Three most needed NFIs:

Kitchen sets, Bedding sets, Hygiene kits

#### Food

Groups struggling most with food access: Returnees Cultivation/Sale of livestock Main source of food:

Reason for lack of market access:

# Central Equatoria

# Munuki Block A, B, C



Location SSID: ssid\_SS0101\_0027

Postcode: SS010111 IDPs 0%

Accessibility: Accessible by car

Community Leader: Yes Returnees 100%

Registration: Yes, paper-based

Who is being registered: Returnees only

No. IDPs: 0 Households: 0

Reason for displacement: NA Origin of largest IDP group:

NA. NA

Origin of 2<sup>nd</sup> largest IDP group:

NA, NA

### Mobility (IDPs)

Date of arrival of first IDP group: NA Date of arrival of last IDP group: NA

Have the IDPs been displaced previously?

Three main reasons preventing the majority of IDPs from returning:

Lack of food, House damaged/destroyed, Lack of safety

#### **Mobility (returnees)**

Date of return of first returnee group: 2015-08-15 Date of return of last returnee group: 2018-09-21

Are there people displaced from this village / neighbourhood who have not returned yet?

Yes

Special needs

No. pregnant women: 18 No. breastfeeding mothers: 33

Total number of individuals with special needs: 227

Special needs include pregnant and breastfeeding women, separated, orphaned and unaccompanied children, persons with mental or physical disabilities, persons with chronic diseases or serious medical conditions and old people without caregivers.

#### **Protection**

Main security provider in the village / neighbourhood: Police militia

Health

Most common concern: Malaria Main provider: Government

Education

Type of facility: Formal Primary Education

Availability of learning supplies: Yes Availability of teachers: Yes

## No. returnees: 10413 Households: 1735







# Munuki Block A, B, C (ssid\_SS0101\_0027) Central Equatoria, Juba



Distance from main water source

#### <20 min walking

Water fit for human drinking

Yes

People feel safe collecting water

Yes



% collapsed or in danger of shelters\*

50-75%

Average occupants

5-6

Market access (NFIs)

Yes



Conditions of most latrines

#### Unknown

#### Not reported

Evidence of open defecation

No

Hygiene promotion campaign

Yes



Access to food

#### Yes onsite

Frequency of food assistance

### Unknown

#### Not reported

Market access (food)

Yes



Separate male / female latrines

No

Toilets / bathrooms lock from inside

No

Lighting around all toilets / bathrooms

No



Access to health facility

Yes

Distance from health facility

On-site (<3 km)

Exclusion from health services

None



Security provided at location

Yes

Common conflict-related incidents

Yes

Areas avoided by women / girls

No



Access to primary education

Yes

Distance to nearest education facility

<1 km

% children attending primary education

>75%

\*The share of collapsed and in danger of collapse shelters in the figure above refers to IDP/returnee shelters only.

#### **WASH**

Connections to functioning pipelines: No

Main water purification method: Tablets

Main water source for cooking / washing: Hand Pumps
Main water source for drinking: Lake/river

No. functioning boreholes: 10 Non-functioning: 4

Complaints about drinking water quality: Yes

Main problem with water: Taste

Type of toilet: Latrines No. garbage disposal points: (

Main garbage disposal method: Burning Is solid waste a problem? Yes

#### Shelter / NFIs

Main shelter type: Tukul

Shelter materials available in nature: Poles, Bamboo, Rope, Grass Shelter mat. available from local market: Poles, Bamboo, Rope, Grass

Three most needed NFIs:

Kitchen sets, Hygiene kits, Mosquito nets

#### Food

Groups struggling most with food access: Returnees

Main source of food: Bought with cash from market

Reason for lack of market access: NA

# Central Equatoria, Juba, Northern Bari

# Central Equatoria

# Gurei



Location SSID: ssid\_SS0101\_0007

Postcode: SS010112 IDPs 0%

Accessibility: Accessible by car

Community Leader: Yes Returnees 100%

Registration: Yes, paper-based

Who is being registered: IDPs and returnees

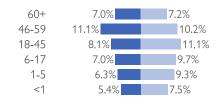
No. IDPs: 0 Households: 0

Reason for displacement: Conflict

Origin of largest IDP group: Central Equatoria, Juba Origin of 2<sup>nd</sup> largest IDP group: NA. NA

No. returnees: 442 Households: 71

Reason for displacement: Conflict Origin of largest retunee group: Central Equatoria, Juba



Female Male

#### Mobility (IDPs)

Date of arrival of first IDP group: NA Date of arrival of last IDP group: NA

Have the IDPs been displaced previously? NA

Three main reasons preventing the majority of IDPs from returning:

Accessibility, Lack of food, House damaged/destroyed

#### Mobility (returnees)

Date of return of first returnee group: 2011-08-01 Date of return of last returnee group: 2013-09-05

Are there people displaced from this village / neighbourhood who have not returned yet?

Yes

#### Special needs

No. pregnant women: 101 No. breastfeeding mothers: 200

Total number of individuals with special needs: 646

Special needs include pregnant and breastfeeding women, separated, orphaned and unaccompanied children, persons with mental or physical disabilities, persons with chronic diseases or serious medical conditions and old people without caregivers.

#### **Protection**

Main security provider in the village / neighbourhood: Military

#### Health

Most common concern: Malaria Main provider: Government

#### Education

Type of facility: Formal Primary Education

Availability of learning supplies: No Availability of teachers: Yes



# Gurei (ssid\_SS0101\_0007) Central Equatoria, Juba



Distance from main water source

#### <20 min walking

Water fit for human drinking

Yes

People feel safe collecting water

Yes



% collapsed or in danger of shelters\*

# Unknown Not reported

Average occupants

# Unknown Not reported

Market access (NFIs)

Yes



Conditions of most latrines

#### Unknown

#### Not reported

Evidence of open defecation

Yes

Hygiene promotion campaign

No



Access to food

#### Yes onsite

Frequency of food assistance

#### Unknown

#### Not reported

Market access (food)

Yes



Separate male / female latrines

### Unknown

Not reported
Toilets / bathrooms lock from inside

No

Lighting around all toilets / bathrooms

No



Access to health facility

#### Yes

Distance from health facility

Off-site (<3 km)

Exclusion from health services

None



Security provided at location

#### Yes

Common conflict-related incidents

No

Areas avoided by women / girls

Yes



Access to primary education

#### Yes

Distance to nearest education facility

1-2 km

% children attending primary education

25-50%

\*The share of collapsed and in danger of collapse shelters in the figure above refers to IDP/returnee shelters only.

#### **WASH**

Connections to functioning pipelines: No

Main water purification method: Tablets

Main water source for cooking / washing: Water truck
Main water source for drinking: Water truck

No. functioning boreholes: 1 Non-functioning: 0

Complaints about drinking water quality: Yes

Main problem with water: Taste

Type of toilet: Individual toilets No. garbage disposal points: (

Main garbage disposal method: No waste disposal Is solid waste a problem? Yes

#### Shelter / NFIs

Main shelter type: Tukul

Shelter materials available in nature: Poles, Bamboo, Rope, Grass Shelter mat. available from local market: Poles, Bamboo, Rope, Grass

Three most needed NFIs:

Emergency shelter kits, Kitchen sets, Bedding sets

#### Food

Groups struggling most with food access:

IDPs, Returnees, Host, community

Main source of food: Bought with cash from market

Reason for lack of market access: NA



# Hai Vetary centre

Location SSID: ssid SS0101 0008

Postcode: SS010112

Accessibility: Accessible by car

Community Leader: Yes Returnees 0%

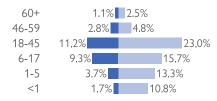
Registration: Yes, paper-based

Who is being registered: IDPs only

No. IDPs: 3659 Households: 732

Reason for displacement: Conflict

Origin of largest IDP group: Central Equatoria, Juba Origin of 2<sup>nd</sup> largest IDP group: Central Equatoria, Juba





## No. returnees: 0 Households: 0

Reason for displacement: NA Origin of largest retunee group: NA

#### Mobility (IDPs)

Date of arrival of first IDP group: Date of arrival of last IDP group: 2017-07-06 2017-12-27

**IDPs** 

Have the IDPs been displaced previously?

Three main reasons preventing the majority of IDPs from returning:

Lack of food, House damaged/destroyed, Lack of safety

#### Mobility (returnees)

Date of return of first returnee group: NA Date of return of last returnee group: NA

Are there people displaced from this village / neighbourhood who have not returned yet?

#### Special needs

No. pregnant women: 51 No. breastfeeding mothers: 206

Total number of individuals with special needs: 430

Special needs include pregnant and breastfeeding women, separated, orphaned and unaccompanied children, persons with mental or physical disabilities, persons with chronic diseases or serious medical conditions and old people without caregivers.

#### **Protection**

Main security provider in the village / neighbourhood: Local Authorities

#### Health

Most common concern: Malaria Main provider: Government

#### Education

Type of facility: Formal Primary Education

Availability of learning supplies: Yes Availability of teachers: Yes SOUTH SUDAN

100%



# Hai Vetary centre (ssid\_SS0101\_0008) Central Equatoria, Juba



Distance from main water source

#### >20 min walking

Water fit for human drinking

#### Yes

People feel safe collecting water

Yes



% collapsed or in danger of shelters\*

# Unknown Not reported

Average occupants

#### Unknown

Not reported

Market access (NFIs)

No



Conditions of most latrines

#### Good / Hygienic

Evidence of open defecation

#### Yes

Hygiene promotion campaign

Yes



Access to food

#### Yes onsite

Frequency of food assistance

#### Once a week

Market access (food)

Yes



Separate male / female latrines

#### No

Toilets / bathrooms lock from inside

#### No

Lighting around all toilets / bathrooms

No



Access to health facility

#### Yes

Distance from health facility

### On-site (<3 km)

Exclusion from health services

**Host Community** 



Security provided at location

#### Yes

Common conflict-related incidents

#### Yes

Areas avoided by women / girls

Yes



Access to primary education

#### Yes

Distance to nearest education facility

3-5 km

% children attending primary education

51-75%

**IDPs** 

\*The share of collapsed and in danger of collapse shelters in the figure above refers to IDP/returnee shelters only.

#### **WASH**

Connections to functioning pipelines: No

Main water purification method: Boiling

Main water source for cooking / washing: Hand Pumps
Main water source for drinking: Hand Pumps

No. functioning boreholes: 5 Non-functioning: 2

Complaints about drinking water quality: Yes

Main problem with water: Insufficient amount

Type of toilet: Latrines No. garbage disposal points:

Main garbage disposal method: Burning Is solid waste a problem? Yes

#### Shelter / NFIs

Main shelter type: Tukul

Shelter materials available in nature: Poles, Bamboo, Rope, Grass

Shelter mat. available from local market:

Poles, Bamboo, Rope, Grass

Three most needed NFIs:

Kitchen sets, Hygiene kits, Mosquito nets

#### Food

Groups struggling most with food access:

Main source of food: Food assistance
Reason for lack of market access: NA

28

## Central Equatoria, Juba, Northern Bari

# Central Equatoria

# Lemon Gaba

IOM DISPLACEMENT TRACKING MATRIX SOUTH SUDAN

100%

Location SSID: ssid\_SS0101\_0015

Postcode: SS010112

Accessibility: Accessible by car

Community Leader: Yes Returnees 0%

Registration: Yes, paper-based

Who is being registered: IDPs only

No. IDPs: 8064 Households: 1152

Reason for displacement: Conflict

Origin of largest IDP group: Central Equatoria, Juba Origin of 2<sup>nd</sup> largest IDP group: Central Equatoria, Juba



Female Male

No. returnees: 0 Households: 0

Reason for displacement: NA Origin of largest retunee group: NA

#### Mobility (IDPs)

Date of arrival of first IDP group: 2017-07-13 Date of arrival of last IDP group: 2017-12-03

**IDPs** 

Have the IDPs been displaced previously?

Three main reasons preventing the majority of IDPs from returning:

Lack of food, House damaged/destroyed, Lack of safety

#### Mobility (returnees)

Date of return of first returnee group: NA Date of return of last returnee group: NA

Are there people displaced from this village / neighbourhood who have not returned yet?

#### Special needs

No. pregnant women: 53 No. breastfeeding mothers: 126

Total number of individuals with special needs: 362

Special needs include pregnant and breastfeeding women, separated, orphaned and unaccompanied children, persons with mental or physical disabilities, persons with chronic diseases or serious medical conditions and old people without caregivers.

#### **Protection**

Main security provider in the village / neighbourhood: Local Authorities

#### Health

Most common concern: Malaria Main provider: Government

#### **Education**

Type of facility: Formal Primary Education

Availability of learning supplies: Yes Availability of teachers: Yes



# Lemon Gaba (ssid SS0101 0015) Central Equatoria, Juba



Distance from main water source

#### >20 min walking

Water fit for human drinking

Yes

People feel safe collecting water

Yes



% collapsed or in danger of shelters\*

#### Unknown Not reported

Average occupants

#### Unknown

Not reported

Market access (NFIs)

No



Conditions of most latrines

#### Good / Hygienic

Evidence of open defecation

Yes

Hygiene promotion campaign

Yes



Access to food

#### Yes onsite

Frequency of food assistance

#### Once a week

Market access (food)

Yes



Separate male / female latrines

No

Toilets / bathrooms lock from inside

No

Lighting around all toilets / bathrooms

No



Access to health facility

#### Yes

Distance from health facility

On-site (<3 km)

Exclusion from health services

**Host Community** 



Security provided at location

#### Yes

Common conflict-related incidents

Yes

Areas avoided by women / girls

Yes



Access to primary education

#### Yes

Distance to nearest education facility

3-5 km

% children attending primary education

51-75%

\*The share of collapsed and in danger of collapse shelters in the figure above refers to IDP/returnee shelters only.

#### **WASH**

Connections to functioning pipelines: No

Main water purification method: Boiling

Main water source for cooking / washing: Hand Pumps Main water source for drinking: Hand Pumps

No. functioning boreholes: Non-functioning: 2

Complaints about drinking water quality: Main problem with water: NA

Type of toilet: Latrines No. garbage disposal points:

Main garbage disposal method: Burning Is solid waste a problem? Yes

# Shelter / NFIs

Main shelter type: Community structure (school, church, public building)

**IDPs** 

Shelter materials available in nature: Poles, Bamboo, Rope Shelter mat. available from local market: Poles, Bamboo, Rope

Three most needed NFIs:

Kitchen sets, Bedding sets, Hygiene kits

#### Food

Groups struggling most with food access:

Main source of food: Food assistance Reason for lack of market access:

# Central Equatoria, Juba, Northern Bari

# Central Equatoria

# Luri Joppa

SOUTH SUDAN

Location SSID: ssid SS0101 0019

Postcode: SS010112 **IDPs** 0%

Accessibility: Accessible by car

Community Leader: Yes 100% Returnees

Registration: Yes, paper-based

Who is being registered: IDPs and returnees

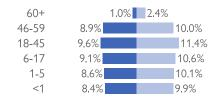
No. IDPs: 0 Households: 0

Reason for displacement: Conflict

Origin of largest IDP group: Central Equatoria, Juba Origin of 2<sup>nd</sup> largest IDP group: NA. NA

No. returnees: 1200 Households: 270

Reason for displacement: Conflict Origin of largest retunee group: Central Equatoria, Juba



Female Male

#### Mobility (IDPs)

Date of arrival of first IDP group: Date of arrival of last IDP group: 2017-03-01 2016-09-09

Have the IDPs been displaced previously?

Three main reasons preventing the majority of IDPs from returning:

Lack of safety

#### Mobility (returnees)

Date of return of first returnee group: 2017-03-01 Date of return of last returnee group: 2018-02-05

Are there people displaced from this village / neighbourhood who have not returned yet? Yes

Special needs

No. pregnant women: 251 No. breastfeeding mothers: 720

Total number of individuals with special needs: 1274

Special needs include pregnant and breastfeeding women, separated, orphaned and unaccompanied children, persons with mental or physical disabilities, persons with chronic diseases or serious medical conditions and old people without caregivers.

#### **Protection**

Main security provider in the village / neighbourhood: Local Authorities

Health

Most common concern: Malaria Main provider: Government

Education

Type of facility: Formal Primary Education

Availability of learning supplies: Yes Availability of teachers: Yes



# Luri Joppa (ssid\_SS0101\_0019) Central Equatoria, Juba



Distance from main water source

#### >20 min walking

Water fit for human drinking

Yes

People feel safe collecting water

Yes



% collapsed or in danger of shelters\*

#### Unknown Not reported

Average occupants

#### Unknown Not reported

Market access (NFIs)

Yes



Conditions of most latrines

#### Good / Hygienic

Evidence of open defecation

Yes

Hygiene promotion campaign

Yes



Access to food

#### Yes offsite

Frequency of food assistance

#### Unknown

#### Not reported

Market access (food)

Yes



Separate male / female latrines

#### No

Toilets / bathrooms lock from inside

#### Yes

Lighting around all toilets / bathrooms

No



Access to health facility

#### Yes

Distance from health facility

#### Off-site (>3 km)

Exclusion from health services

None



Security provided at location

#### Yes

Common conflict-related incidents

#### Yes

Areas avoided by women / girls

No



Access to primary education

#### Yes

Distance to nearest education facility

3-5 km

% children attending primary education

51-75%

\*The share of collapsed and in danger of collapse shelters in the figure above refers to IDP/returnee shelters only.

#### **WASH**

Connections to functioning pipelines: No

Main water purification method: **Tablets** 

Main water source for cooking / washing: Hand Pumps Main water source for drinking: Hand Pumps

No. functioning boreholes: 16 Non-functioning: 2

Complaints about drinking water quality: Main problem with water: NA

Type of toilet: Latrines No. garbage disposal points:

Main garbage disposal method: Compost

Is solid waste a problem? No

Shelter / NFIs

Main shelter type:

Shelter materials available in nature:

Tukul

Poles, Bamboo

Shelter mat. available from local market:

Poles, Bamboo, Rope

Three most needed NFIs:

Mosquito nets

#### Food

Groups struggling most with food access: Returnees Bought with cash from market Main source of food:

Reason for lack of market access: NA

## Central Equatoria, Juba, Rokon

# IOM DISPLACEMENT TRACKING MATRIX SOUTH SUDAN

53,5%

46.5%



# **Rokon Center**

Location SSID: ssid\_SS0101\_0033

Postcode: SS010114

Accessibility: Accessible by other means of transport

Community Leader: Yes

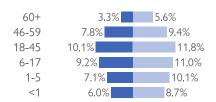
Registration: Yes, paper-based

Who is being registered: IDPs and returnees

No. IDPs: 553 Households: 110

Reason for displacement: Conflict

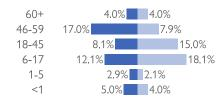
Origin of largest IDP group: Central Equatoria, Juba Origin of 2<sup>nd</sup> largest IDP group: NA. NA



Female Male

No. returnees: 481 Households: 96

Reason for displacement: Conflict Origin of largest retunee group: Central Equatoria, Juba





#### Mobility (IDPs)

Date of arrival of first IDP group: 2018-08-20 Date of arrival of last IDP group: 2018-08-28

**IDPs** 

Returnees

Have the IDPs been displaced previously?

Three main reasons preventing the majority of IDPs from returning:

Accessibility, Lack of food, House damaged/destroyed

#### Mobility (returnees)

Date of return of first returnee group: 2018-02-01 Date of return of last returnee group: 2018-11-21

Are there people displaced from this village / neighbourhood who have not returned yet?

Yes

#### Special needs

No. pregnant women: 15 No. breastfeeding mothers: 13

Total number of individuals with special needs: 80

Special needs include pregnant and breastfeeding women, separated, orphaned and unaccompanied children, persons with mental or physical disabilities, persons with chronic diseases or serious medical conditions and old people without caregivers.

#### **Protection**

Main security provider in the village / neighbourhood: Local Authorities

#### Health

Most common concern: Diarrhea Main provider: Government

#### **Education**

Type of facility: Formal Primary Education

Availability of learning supplies: Yes Availability of teachers: Yes



# Rokon Center (ssid\_SS0101\_0033) Central Equatoria, Juba



Distance from main water source

#### <20 min walking

Water fit for human drinking

Yes

People feel safe collecting water

Yes



% collapsed or in danger of shelters\*

#### Unknown Not reported

Average occupants

#### Unknown Not reported

Market access (NFIs)

No



Conditions of most latrines

#### Unknown

#### Not reported

Evidence of open defecation

No

Hygiene promotion campaign

No



Access to food

#### Yes offsite

Frequency of food assistance

#### Unknown

Not reported

Market access (food)

No



Separate male / female latrines

#### Unknown

#### Not reported

Toilets / bathrooms lock from inside

#### Unknown

#### Not reported

Lighting around all toilets / bathrooms

Unknown

Not reported



Access to health facility

#### Yes

Distance from health facility

On-site (>3 km)

Exclusion from health services

**Host Community** 



Security provided at location

#### Yes

Common conflict-related incidents

No

Areas avoided by women / girls

No



Access to primary education

#### Yes

Distance to nearest education facility

3-5 km

% children attending primary education

**51-75**%

\*The share of collapsed and in danger of collapse shelters in the figure above refers to IDP/returnee shelters only.

#### **WASH**

Connections to functioning pipelines: No

Main water purification method: None

Main water source for cooking / washing: Hand Pumps
Main water source for drinking: Hand Pumps

No. functioning boreholes: 5 Non-functioning: 2

Complaints about drinking water quality: Yes

Main problem with water: Taste

Type of toilet: Open defecation No. garbage disposal points: (

Main garbage disposal method: No waste disposal Is solid waste a problem? Yes

#### Shelter / NFIs

Main shelter type: Tukul

Shelter materials available in nature: Poles, Bamboo, Rope, Grass Shelter mat. available from local market: Poles, Bamboo, Rope, Grass

Three most needed NFIs:

Emergency shelter kits, Kitchen sets, Mosquito nets

#### Food

Groups struggling most with food access:

IDPs, Returnees, Host, community

Main source of food: Cultivation/Sale of livestock

Reason for lack of market access: Far from the village/neighbourhood

# Central Equatoria, Juba, Wonduruba



# Katigiri



Location SSID: ssid SS0101 0011

Postcode: SS010116 **IDPs** 0%

Accessibility: Accessible by other means of transport

Community Leader: Yes 100% Returnees

Registration: Yes, paper-based

Who is being registered: Returnees only

No. IDPs: 0 Households: 0

Reason for displacement: NA

Origin of largest IDP group:

NA. NA

Origin of 2<sup>nd</sup> largest IDP group:

NA. NA

# Mobility (IDPs)

Date of arrival of first IDP group: Date of arrival of last IDP group: NA

Have the IDPs been displaced previously? No

Three main reasons preventing the majority of IDPs from returning:

Lack of food, House damaged/destroyed, Lack of safety

# Mobility (returnees)

Date of return of first returnee group: 2018-08-15 Date of return of last returnee group: 2018-10-20

Are there people displaced from this village / neighbourhood who have not returned yet?

Special needs

No. pregnant women: 10 No. breastfeeding mothers: 15

Total number of individuals with special needs: 33

Special needs include pregnant and breastfeeding women, separated, orphaned and unaccompanied children, persons with mental or physical disabilities, persons with chronic diseases or serious medical conditions and old people without caregivers.

**Protection** 

Main security provider in the village / neighbourhood: Local Authorities

Health

Most common concern: Malaria Main provider: Government

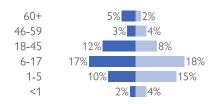
Education

Type of facility: NA

Availability of learning supplies: Availability of teachers: NA

# No. returnees: 6246 Households: 1041

Reason for displacement: Conflict Origin of largest retunee group: Central Equatoria, Juba







# Katigiri (ssid\_SS0101\_0011) Central Equatoria, Juba



Distance from main water source

# <20 min walking

Water fit for human drinking

Yes

People feel safe collecting water

Yes



% collapsed or in danger of shelters\*

0-10%

Average occupants

5-6

Market access (NFIs)

No



Conditions of most latrines

# Unknown

Not reported

Evidence of open defecation

Yes

Hygiene promotion campaign

No



Access to food

No

Frequency of food assistance

Unknown

Not reported

Market access (food)

No



Separate male / female latrines

# Unknown

Not reported

Toilets / bathrooms lock from inside

#### Unknown

Not reported

Lighting around all toilets / bathrooms

Unknown

Not reported



Access to health facility

Yes

Distance from health facility

On-site (<3 km)

Exclusion from health services

None



Security provided at location

Yes

Common conflict-related incidents

Yes

Areas avoided by women / girls

No



Access to primary education

No

Distance to nearest education facility

Unknown

Not reported

% children attending primary education

Unknown

NA

Not reported

\*The share of collapsed and in danger of collapse shelters in the figure above refers to IDP/returnee shelters only.

# **WASH**

Connections to functioning pipelines: No

Main water purification method: None

Main water source for cooking / washing: Hand Pumps
Main water source for drinking: Hand Pumps

No. functioning boreholes: 3 Non-functioning: 2

Complaints about drinking water quality: Yes

Main problem with water: Taste

Type of toilet: Open defecation No. garbage disposal points: O

Main garbage disposal method: No waste disposal Is solid waste a problem? No

# Shelter / NFIs

Main shelter type: Tukul

Shelter materials available in nature: Poles, Bamboo, Rope, Grass Shelter mat. available from local market: Poles, Bamboo, Rope, Grass

Three most needed NFIs:

Emergency shelter kits, Kitchen sets

# Food

Groups struggling most with food access:

Main source of food: Cultivation/Sale of livestock

Reason for lack of market access: Far from the village/neighbourhood

# Central Equatoria, Juba, Wonduruba



# Moje



Location SSID: ssid\_SS0101\_0025

Postcode: SS010116 IDPs 0%

Accessibility: Accessible by other means of transport

Community Leader: Yes Returnees 100%

Registration: Yes, paper-based

Who is being registered: Returnees only

No. IDPs: 0 Households: 0

Reason for displacement: NA Origin of largest IDP group:

NA. NA

Origin of 2<sup>nd</sup> largest IDP group:

NA, NA

# Mobility (IDPs)

Date of arrival of first IDP group: NA Date of arrival of last IDP group: NA

Have the IDPs been displaced previously? No

Three main reasons preventing the majority of IDPs from returning:

Lack of food, House damaged/destroyed, Lack of safety

Mobility (returnees)

Date of return of first returnee group: 2018-08-20 Date of return of last returnee group: 2018-10-25

Are there people displaced from this village / neighbourhood who have not returned yet? Yes

Special needs

No. pregnant women: 20 No. breastfeeding mothers: 50

Total number of individuals with special needs: 90

Special needs include pregnant and breastfeeding women, separated, orphaned and unaccompanied children, persons with mental or physical disabilities, persons with chronic diseases or serious medical conditions and old people without caregivers.

**Protection** 

Main security provider in the village / neighbourhood: Local Authorities

Health

Most common concern: Respiratory infections Main provider: Government

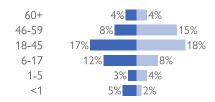
Education

Type of facility: Formal Primary Education

Availability of learning supplies: No Availability of teachers: Yes

# No. returnees: 1149 Households: 192

Reason for displacement: Conflict Origin of largest retunee group: Central Equatoria, Juba







# Moje (ssid\_SS0101\_0025) Central Equatoria, Juba



Distance from main water source

# <20 min walking

Water fit for human drinking

Yes

People feel safe collecting water

Yes



% collapsed or in danger of shelters\*

# Unknown Not reported

Average occupants

# Unknown

Not reported

Market access (NFIs)

No



Conditions of most latrines

# Unknown

# Not reported

Evidence of open defecation

Yes

Hygiene promotion campaign

No



Access to food

# No

Frequency of food assistance

# Unknown

# Not reported

Market access (food)

Yes



Separate male / female latrines

## Unknown

# Not reported

Toilets / bathrooms lock from inside

#### Unknown

# Not reported

Lighting around all toilets / bathrooms

# Unknown

Not reported



Access to health facility

## Yes

Distance from health facility

# On-site (>3 km)

Exclusion from health services

None



Security provided at location

#### Yes

Common conflict-related incidents

#### Yes

Areas avoided by women / girls

Yes



Access to primary education

#### Yes

Distance to nearest education facility

#### 1-2 km

% children attending primary education

51-75%

NA

\*The share of collapsed and in danger of collapse shelters in the figure above refers to IDP/returnee shelters only.

#### **WASH**

Connections to functioning pipelines: No

Main water purification method: None

Main water source for cooking / washing: Hand Pumps
Main water source for drinking: Hand Pumps

No. functioning boreholes: 2 Non-functioning: 3

Complaints about drinking water quality: Yes

Main problem with water: Taste

Type of toilet: Open defecation No. garbage disposal points: 0

Main garbage disposal method: No waste disposal Is solid waste a problem? No

## Shelter / NFIs

Main shelter type: Tukul

Shelter materials available in nature: Poles, Bamboo, Rope, Grass Shelter mat. available from local market: Poles, Bamboo, Rope, Grass

Three most needed NFIs:

Emergency shelter kits, Kitchen sets, Hygiene kits

#### Food

Groups struggling most with food access:

Main source of food: Cultivation/Sale of livestock

Reason for lack of market access: NA

# Central Equatoria, Juba, Wonduruba



# Wonduruba



Location SSID: ssid\_SS0101\_0039

Postcode: SS010116

Accessibility: Accessible by foot

Community Leader: Yes Returnees

Registration: Yes, paper-based

Who is being registered: Returnees only

No. IDPs: 0 Households: 0

Reason for displacement: NA Origin of largest IDP group:

NA, NA

Origin of 2<sup>nd</sup> largest IDP group:

No. returnees: 0

Origin of largest retunee group:

Reason for displacement: Conflict

Households: 0

NA, NA

Mobility (IDPs)

Date of arrival of first IDP group: NA Date of arrival of last IDP group: NA

Have the IDPs been displaced previously? No

Three main reasons preventing the majority of IDPs from returning:

Lack of food, House damaged/destroyed, Lack of safety

**Mobility (returnees)** 

Date of return of first returnee group: 2018-09-09 Date of return of last returnee group: 2018-10-25

Are there people displaced from this village / neighbourhood who have not returned yet?

Yes

Special needs

No. pregnant women: 21 No. breastfeeding mothers: 30

Total number of individuals with special needs: 58

Special needs include pregnant and breastfeeding women, separated, orphaned and unaccompanied children, persons with mental or physical disabilities, persons with chronic diseases or serious medical conditions and old people without caregivers.

**Protection** 

Main security provider in the village / neighbourhood: Local Authorities

Health

Most common concern: Respiratory infections Main provider: Government

**Education** 

Type of facility: Formal Primary Education

Availability of learning supplies: No Availability of teachers: Yes

NA



# Wonduruba (ssid\_SS0101\_0039) Central Equatoria, Juba



Distance from main water source

# >20 min walking

Water fit for human drinking

Yes

People feel safe collecting water

Yes



% collapsed or in danger of shelters\*

# Unknown Not reported

Average occupants

# Unknown Not reported

Market access (NFIs)

No



Conditions of most latrines

# Unknown

Not reported

Evidence of open defecation

Yes

Hygiene promotion campaign

Access to food

No

No

Unknown

Not reported

Yes

Frequency of food assistance

Market access (food)



Separate male / female latrines

Unknown

Not reported

Toilets / bathrooms lock from inside

Unknown

Not reported

Unknown

Not reported

Lighting around all toilets / bathrooms

Access to health facility

## Yes

Distance from health facility

On-site (>3 km)

Exclusion from health services

**Host Community** 



Security provided at location

#### Yes

Common conflict-related incidents

No

Areas avoided by women / girls

No



Access to primary education

#### Yes

Distance to nearest education facility

3-5 km

% children attending primary education

25-50%

\*The share of collapsed and in danger of collapse shelters in the figure above refers to IDP/returnee shelters only.

#### **WASH**

Connections to functioning pipelines: No

Main water purification method: None

Main water source for cooking / washing: Hand Pumps
Main water source for drinking: Hand Pumps

No. functioning boreholes: 4 Non-functioning: 3

Complaints about drinking water quality: No Main problem with water: NA

Type of toilet: Open defecation No. garbage disposal points: 6

Main garbage disposal method: No waste disposal Is solid waste a problem? No

# Shelter / NFIs

Main shelter type: Tukul

Shelter materials available in nature: Poles, Bamboo, Rope, Grass

Shelter mat. available from local market:

Poles, Bamboo, Rope, Grass

NA

Three most needed NFIs:

Emergency shelter kits, Kitchen sets

#### Food

Groups struggling most with food access:

Main source of food: Cultivation/Sale of livestock

Reason for lack of market access: N

# Central Equatoria, Kajo-Keji, Kangapo I

# Central Equatoria

# Kigwo Boma

IOM DISPLACEMENT TRACKING MATRIX SOUTH SUDAN

Location SSID: ssid\_SS0102\_0012

Postcode: SS010201 IDPs 0%

Accessibility: Accessible by foot

Community Leader: Yes Returnees 100%

Registration: Yes, paper-based

Who is being registered: Returnees only

No. IDPs: 0 Households: 0

Reason for displacement: NA

Origin of largest IDP group:

NA, NA

Origin of 2<sup>nd</sup> largest IDP group:

NA. NA

# Mobility (IDPs)

Date of arrival of first IDP group: NA Date of arrival of last IDP group: NA

Have the IDPs been displaced previously?

No

Three main reasons preventing the majority of IDPs from returning:

Lack of food, House damaged/destroyed, Lack of safety

# **Mobility (returnees)**

Date of return of first returnee group: 2018-09-01 Date of return of last returnee group: 2018-12-04

Are there people displaced from this village / neighbourhood who have not returned yet?

Yes

Special needs

No. pregnant women: 0 No. breastfeeding mothers: 0

Total number of individuals with special needs: 0

Special needs include pregnant and breastfeeding women, separated, orphaned and unaccompanied children, persons with mental or physical disabilities, persons with chronic diseases or serious medical conditions and old people without caregivers.

**Protection** 

Main security provider in the village / neighbourhood: NA

Health

Most common concern: Respiratory infections Main provider: NGO/INGO

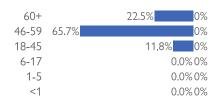
Education

Type of facility: NA

Availability of learning supplies: NA Availability of teachers: NA

# No. returnees: 102 Households: 51

Reason for displacement: Conflict Origin of largest retunee group: Uganda







# Kigwo Boma (ssid\_SS0102\_0012) Central Equatoria, Kajo-Keji



Distance from main water source

# <20 min walking

Water fit for human drinking

Yes

People feel safe collecting water

Yes



% collapsed or in danger of shelters\*

50-75%

Average occupants

1-4

Market access (NFIs)

No



Conditions of most latrines

# Unknown

# Not reported

Evidence of open defecation

Yes

Hygiene promotion campaign

Yes



Access to food

# Yes offsite

Frequency of food assistance

Unknown

Not reported

Market access (food)

No



Separate male / female latrines

# Unknown

# Not reported

Toilets / bathrooms lock from inside

#### Unknown

# Not reported

Lighting around all toilets / bathrooms

Unknown

Not reported



Access to health facility

## Yes

Distance from health facility

Off-site (<3 km)

Exclusion from health services

None



Security provided at location

#### No

Common conflict-related incidents

#### Yes

Areas avoided by women / girls

Yes



Access to primary education

#### No

Distance to nearest education facility

# Unknown

# Not reported

% children attending primary education

# Unknown

Not reported

\*The share of collapsed and in danger of collapse shelters in the figure above refers to IDP/returnee shelters only.

# **WASH**

Connections to functioning pipelines: No

Main water purification method: Filtering

Main water source for cooking / washing: Hand Pumps
Main water source for drinking: Hand Pumps

No. functioning boreholes: 3 Non-functioning: 2

Complaints about drinking water quality: Ye

Main problem with water: Odor/smell

Type of toilet: Open defecation No. garbage disposal points:

Main garbage disposal method: Burning Is solid waste a problem? No

#### Shelter / NFIs

Main shelter type: Tukul

Shelter materials available in nature: Poles, Bamboo, Rope, Grass Shelter mat. available from local market: Poles, Bamboo, Rope, Grass

Three most needed NFIs:

Emergency shelter kits, Kitchen sets, Hygiene kits

#### Food

Groups struggling most with food access:

Returnees, Host, community

# Central Equatoria, Kajo-Keji, Kangapo I

# Central Equatoria

# Leikor Boma



Location SSID: ssid\_SS0102\_0015

Postcode: SS010201 **IDPs** 0%

Accessibility: Accessible by other means of transport

Community Leader: Yes 100% Returnees

Registration: Yes, paper-based

Who is being registered: Returnees only

No. IDPs: 0 Households: 0

Reason for displacement: NA

Origin of largest IDP group:

NA. NA

Origin of 2<sup>nd</sup> largest IDP group:

NA. NA

# Mobility (IDPs)

Date of arrival of first IDP group: Date of arrival of last IDP group: NA

Have the IDPs been displaced previously?

No

Three main reasons preventing the majority of IDPs from returning:

Lack of food, House damaged/destroyed, Lack of safety

# Mobility (returnees)

Date of return of first returnee group: 2018-08-01 Date of return of last returnee group: 2018-11-15

Are there people displaced from this village / neighbourhood who have not returned yet? Yes

Special needs

No. pregnant women: 12 No. breastfeeding mothers: 11

Total number of individuals with special needs: 27

Special needs include pregnant and breastfeeding women, separated, orphaned and unaccompanied children, persons with mental or physical disabilities, persons with chronic diseases or serious medical conditions and old people without caregivers.

**Protection** 

Main security provider in the village / neighbourhood: NA

Health

Most common concern: Cough Main provider: NGO/INGO

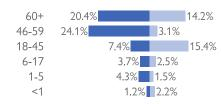
Education

Type of facility: NA

Availability of learning supplies: NA Availability of teachers: NA

# No. returnees: 324 Households: 81

Reason for displacement: Conflict Origin of largest retunee group: Uganda





43



# Leikor Boma (ssid\_SS0102\_0015) Central Equatoria, Kajo-Keji



Distance from main water source

# >20 min walking

Water fit for human drinking

Yes

People feel safe collecting water

Yes



% collapsed or in danger of shelters\*

50-75%

Average occupants

1-4

Market access (NFIs)

No



Conditions of most latrines

# Not so good

Evidence of open defecation

Yes

Hygiene promotion campaign

No



Access to food

# Yes offsite

Frequency of food assistance

# Unknown

Not reported

Market access (food)

No



Separate male / female latrines

No

Toilets / bathrooms lock from inside

No

Lighting around all toilets / bathrooms

No



Access to health facility

#### Yes

Distance from health facility

Off-site (<3 km)

Exclusion from health services

None



Security provided at location

No

Common conflict-related incidents

Yes

Areas avoided by women / girls

Yes



Access to primary education

No

Distance to nearest education facility

Unknown

Not reported

% children attending primary education

Unknown

Not reported

\*The share of collapsed and in danger of collapse shelters in the figure above refers to IDP/returnee shelters only.

#### **WASH**

Connections to functioning pipelines: No

Main water purification method: Filtering

Main water source for cooking / washing: Hand Pumps
Main water source for drinking: Hand Pumps

No. functioning boreholes: 8 Non-functioning: 11

Complaints about drinking water quality: Yes

Main problem with water: Insufficient amount

Type of toilet: Latrines No. garbage disposal points:

Main garbage disposal method: Burning Is solid waste a problem? Yes

# Shelter / NFIs

Main shelter type: Tukul

Shelter materials available in nature: Poles, Bamboo, Rope, Grass Shelter mat. available from local market: Poles, Bamboo, Rope, Grass

Three most needed NFIs:

Emergency shelter kits, Kitchen sets, Hygiene kits

#### Food

Groups struggling most with food access:

Returnees, Host, community

# Central Equatoria, Kajo-Keji, Kangapo I

# Central Equatoria

# Limi Boma



Location SSID: ssid\_SS0102\_0017

Postcode: SS010201 **IDPs** 0%

Accessibility: Accessible by other means of transport

Community Leader: Yes 100% Returnees

Registration: Yes, paper-based

Who is being registered: Returnees only

No. IDPs: 0 Households: 0

Reason for displacement: NA

Origin of largest IDP group:

NA. NA

Origin of 2<sup>nd</sup> largest IDP group:

NA. NA

# Mobility (IDPs)

Date of arrival of first IDP group: Date of arrival of last IDP group: NA

Have the IDPs been displaced previously? No

Three main reasons preventing the majority of IDPs from returning:

Lack of food, House damaged/destroyed, Lack of safety

# Mobility (returnees)

Date of return of first returnee group: 2018-08-01 Date of return of last returnee group: 2018-12-03

Are there people displaced from this village / neighbourhood who have not returned yet?

Special needs

No. breastfeeding mothers: No. pregnant women:

Total number of individuals with special needs:

Special needs include pregnant and breastfeeding women, separated, orphaned and unaccompanied children, persons with mental or physical disabilities, persons with chronic diseases or serious medical conditions and old people without caregivers.

**Protection** 

Main security provider in the village / neighbourhood: Police militia

Health

Most common concern: Cough Main provider: NGO/INGO

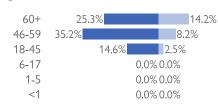
Education

Type of facility: NA

Availability of learning supplies: NA Availability of teachers: NA

# No. returnees: 281 Households: 56

Reason for displacement: Conflict Origin of largest retunee group: Uganda







# Limi Boma (ssid\_SS0102\_0017) Central Equatoria, Kajo-Keji



Distance from main water source

# >20 min walking

Water fit for human drinking

Yes

People feel safe collecting water

Yes



% collapsed or in danger of shelters\*

25-50%

Average occupants

5-6

Market access (NFIs)

Yes



Conditions of most latrines

### Not so good

Evidence of open defecation

Yes

Hygiene promotion campaign

Yes



Access to food

## Yes offsite

Frequency of food assistance

# Unknown

Not reported

Market access (food)

No



Separate male / female latrines

No

Toilets / bathrooms lock from inside

No

Lighting around all toilets / bathrooms

No



Access to health facility

#### Yes

Distance from health facility

Off-site (<3 km)

Exclusion from health services

None



Security provided at location

#### Yes

Common conflict-related incidents

#### Yes

Areas avoided by women / girls

No



Access to primary education

#### No

Distance to nearest education facility

# Unknown

Not reported

% children attending primary education

Unknown

Not reported

\*The share of collapsed and in danger of collapse shelters in the figure above refers to IDP/returnee shelters only.

#### **WASH**

Connections to functioning pipelines: Yes

Main water purification method: Filtering

Main water source for cooking / washing: Hand Pumps
Main water source for drinking: Hand Pumps

No. functioning boreholes: 7 Non-functioning: 10

Complaints about drinking water quality: Yes

Main problem with water: Suspended Solids

Type of toilet: Latrines No. garbage disposal points: (

Main garbage disposal method: Burning Is solid waste a problem? Yes

## Shelter / NFIs

Main shelter type: Tukul

Shelter materials available in nature: Poles, Bamboo, Rope, Grass Shelter mat. available from local market: Poles, Bamboo, Rope, Grass

Three most needed NFIs:

Emergency shelter kits, Kitchen sets, Hygiene kits

#### Food

Groups struggling most with food access:

Returnees, Host, community

# Central Equatoria, Kajo-Keji, Kangapo I

# Central Equatoria

# Litoba Boma



Location SSID: ssid\_SS0102\_0018

Postcode: SS010201 IDPs 0%

Accessibility: Accessible by other means of transport

Community Leader: Yes Returnees 100%

Registration: Yes, paper-based

Who is being registered: Returnees only

No. IDPs: 0 Households: 0

Reason for displacement: NA

Origin of largest IDP group:

NA, NA

Origin of 2<sup>nd</sup> largest IDP group:

NA, NA

# Mobility (IDPs)

Date of arrival of first IDP group: NA Date of arrival of last IDP group: NA

Have the IDPs been displaced previously? Unknown

Three main reasons preventing the majority of IDPs from returning:

Accessibility, Lack of food

# **Mobility (returnees)**

Date of return of first returnee group: 2018-08-01 Date of return of last returnee group: 2018-11-28

Are there people displaced from this village / neighbourhood who have not returned yet?

Yes

Special needs

No. pregnant women: 34 No. breastfeeding mothers: 27

Total number of individuals with special needs: 79

Special needs include pregnant and breastfeeding women, separated, orphaned and unaccompanied children, persons with mental or physical disabilities, persons with chronic diseases or serious medical conditions and old people without caregivers.

**Protection** 

Main security provider in the village / neighbourhood: NA

Health

Most common concern: Malaria Main provider: NGO/INGO

**Education** 

Type of facility: NA

Availability of learning supplies: NA Availability of teachers: NA

# No. returnees: 367 Households: 92

Reason for displacement: Conflict Origin of largest retunee group: Uganda







# Litoba Boma (ssid\_SS0102\_0018) Central Equatoria, Kajo-Keji



Distance from main water source

# <20 min walking

Water fit for human drinking

Yes

People feel safe collecting water

Yes



% collapsed or in danger of shelters\*

25-50%

Average occupants

1-4

Market access (NFIs)

No



Conditions of most latrines

### Not so good

Evidence of open defecation

Yes

Hygiene promotion campaign

Unknown Not reported



Access to food

# Yes offsite

Frequency of food assistance

Unknown

Not reported

Market access (food)

No



Separate male / female latrines

No

Toilets / bathrooms lock from inside

No

Lighting around all toilets / bathrooms

No



Access to health facility

#### Yes

Distance from health facility

Off-site (<3 km)

Exclusion from health services

None



Security provided at location

No

Common conflict-related incidents

Yes

Areas avoided by women / girls

Yes



Access to primary education

No

Distance to nearest education facility

Unknown

Not reported

% children attending primary education

Unknown

Not reported

\*The share of collapsed and in danger of collapse shelters in the figure above refers to IDP/returnee shelters only.

#### **WASH**

Connections to functioning pipelines: No

Main water purification method: Boiling

Main water source for cooking / washing: Hand Pumps
Main water source for drinking: Hand Pumps

No. functioning boreholes: 2 Non-functioning: 9

Complaints about drinking water quality: Yes

Main problem with water: Insufficient amount

Type of toilet: Latrines No. garbage disposal points:

Main garbage disposal method: Burning Is solid waste a problem? Yes

## Shelter / NFIs

Main shelter type: Tukul

Shelter materials available in nature: Poles, Bamboo, Rope, Grass Shelter mat. available from local market: Poles, Bamboo, Rope, Grass

Three most needed NFIs:

Emergency shelter kits, Kitchen sets, Hygiene kits

#### Food

Groups struggling most with food access:

Returnees, Host, community

# Central Equatoria, Kajo-Keji, Kangapo I

# Central Equatoria

# Moiyo Boma



Location SSID: ssid\_SS0102\_0030

Postcode: SS010201 **IDPs** 0%

Accessibility: Accessible by foot

Community Leader: Yes 100% Returnees

Registration: Yes, paper-based

Who is being registered: Returnees only

No. IDPs: 0 Households: 0

Reason for displacement: NA

Origin of largest IDP group:

NA. NA

Origin of 2<sup>nd</sup> largest IDP group:

NA. NA

# Mobility (IDPs)

Date of arrival of first IDP group: Date of arrival of last IDP group: NA

Have the IDPs been displaced previously?

No

Three main reasons preventing the majority of IDPs from returning:

Lack of food, House damaged/destroyed, Lack of safety

Mobility (returnees)

Date of return of first returnee group: 2018-08-01 Date of return of last returnee group: 2018-12-01

Are there people displaced from this village / neighbourhood who have not returned yet? Yes

Special needs

No. pregnant women: No. breastfeeding mothers:

Total number of individuals with special needs: 10

Special needs include pregnant and breastfeeding women, separated, orphaned and unaccompanied children, persons with mental or physical disabilities, persons with chronic diseases or serious medical conditions and old people without caregivers.

**Protection** 

Main security provider in the village / neighbourhood: NA

Health

Most common concern: Malaria Main provider: NA

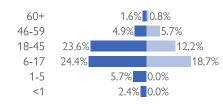
Education

Type of facility: Formal Primary Education

Availability of learning supplies: Yes Availability of teachers: No

# No. returnees: 123 Households: 41

Reason for displacement: Conflict Origin of largest retunee group: Uganda







# Moiyo Boma (ssid\_SS0102\_0030) Central Equatoria, Kajo-Keji



Distance from main water source

# <20 min walking

Water fit for human drinking

Yes

People feel safe collecting water

Yes



% collapsed or in danger of shelters\*

>75%

Average occupants

1-4

Market access (NFIs)

No



Conditions of most latrines

# Unknown

# Not reported

Evidence of open defecation

Yes

Hygiene promotion campaign

Yes



Access to food

# Yes offsite

Frequency of food assistance

# Unknown

# Not reported

Market access (food)

No



Separate male / female latrines

## Unknown

# Not reported

Toilets / bathrooms lock from inside

#### Unknown

# Not reported

Lighting around all toilets / bathrooms

Unknown

Not reported



Access to health facility

# No

Distance from health facility

# Unknown Not reported

Exclusion from health services

Unknown

Not reported



Security provided at location

#### No

Common conflict-related incidents

#### Yes

Areas avoided by women / girls

Yes



Access to primary education

#### Yes

Distance to nearest education facility

# 1-2 km

% children attending primary education

<25%

\*The share of collapsed and in danger of collapse shelters in the figure above refers to IDP/returnee shelters only.

#### **WASH**

Connections to functioning pipelines: Yes

Main water purification method: Filtering

Main water source for cooking / washing: Hand Pumps
Main water source for drinking: Hand Pumps

No. functioning boreholes: 1 Non-functioning: 3

Complaints about drinking water quality: Yes

Main problem with water: Insufficient amount

Type of toilet: Open defecation No. garbage disposal points:

Main garbage disposal method: Burning Is solid waste a problem? No

#### Shelter / NFIs

Main shelter type: Tukul

Shelter materials available in nature: Poles, Bamboo, Rope, Grass Shelter mat. available from local market: Poles, Bamboo, Rope, Grass

Three most needed NFIs:

Emergency shelter kits, Kitchen sets, Hygiene kits

#### Food

Groups struggling most with food access:

Returnees, Host, community

# Central Equatoria, Kajo-Keji, Kangapo I

# Central Equatoria

# Pomoju Boma

IOM DISPLACEMENT TRACKING MATRIX SOUTH SUDAN

Location SSID: ssid\_SS0102\_0031

Postcode: SS010201 IDPs 0%

Accessibility: Accessible by other means of transport

Community Leader: Unknown Returnees 100%

Registration: Yes, paper-based

Who is being registered: Returnees only

No. IDPs: 0 Households: 0

Reason for displacement: NA

Origin of largest IDP group:

NA, NA

Origin of 2<sup>nd</sup> largest IDP group:

NA. NA

# Mobility (IDPs)

Date of arrival of first IDP group: NA Date of arrival of last IDP group: NA

Have the IDPs been displaced previously?

No

Three main reasons preventing the majority of IDPs from returning:

Unknown

# **Mobility (returnees)**

Date of return of first returnee group: 2018-08-01 Date of return of last returnee group: 2018-11-18

Are there people displaced from this village / neighbourhood who have not returned yet?

Yes

Special needs

No. pregnant women: 9 No. breastfeeding mothers: 11

Total number of individuals with special needs: 39

Special needs include pregnant and breastfeeding women, separated, orphaned and unaccompanied children, persons with mental or physical disabilities, persons with chronic diseases or serious medical conditions and old people without caregivers.

#### **Protection**

Main security provider in the village / neighbourhood: NA

Health

Most common concern: Malaria Main provider: NA

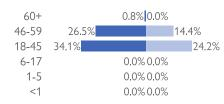
Education

Type of facility: NA

Availability of learning supplies: NA Availability of teachers: NA

# No. returnees: 264 Households: 66

Reason for displacement: Conflict Origin of largest retunee group: Uganda







# Pomoju Boma (ssid\_SS0102\_0031) Central Equatoria, Kajo-Keji



Distance from main water source

# >20 min walking

Water fit for human drinking

Yes

People feel safe collecting water

Yes



% collapsed or in danger of shelters\*

50-75%

Average occupants

1-4

Market access (NFIs)

Yes



Conditions of most latrines

### Not so good

Evidence of open defecation

Yes

Hygiene promotion campaign

Yes



Access to food

# Yes offsite

Frequency of food assistance

Unknown

Not reported

Market access (food)

No



Separate male / female latrines

No

Toilets / bathrooms lock from inside

No

Lighting around all toilets / bathrooms

No



Access to health facility

No

Distance from health facility

Unknown Not reported

Exclusion from health services

Unknown

Not reported



Security provided at location

No

Common conflict-related incidents

Yes

Areas avoided by women / girls

Yes



Access to primary education

No

Distance to nearest education facility

Unknown

Not reported

% children attending primary education

Unknown

Not reported

\*The share of collapsed and in danger of collapse shelters in the figure above refers to IDP/returnee shelters only.

#### **WASH**

Connections to functioning pipelines: Yes

Main water purification method: Filtering

Main water source for cooking / washing: Hand Pumps
Main water source for drinking: Hand Pumps

No. functioning boreholes: 7 Non-functioning: 11

Complaints about drinking water quality: Yes

Main problem with water: Suspended Solids

Type of toilet: Latrines No. garbage disposal points:

Main garbage disposal method: Burning Is solid waste a problem? Yes

#### Shelter / NFIs

Main shelter type: Tukul

Shelter materials available in nature: Poles, Bamboo, Rope, Grass Shelter mat. available from local market: Poles, Bamboo, Rope, Grass

Three most needed NFIs:

Emergency shelter kits, Kitchen sets, Hygiene kits

#### Food

Groups struggling most with food access:

Returnees, Host, community

# Central Equatoria, Kajo-Keji, Kangapo I



# Saregoro Boma



Location SSID: ssid\_SS0102\_0033

Postcode: SS010201 IDPs 0%

Accessibility: Accessible by other means of transport

Community Leader: Yes Returnees 100%

Registration: Yes, paper-based

Who is being registered: Returnees only

No. IDPs: 0 Households: 0

Reason for displacement: NA

Origin of largest IDP group:

NA, NA

Origin of 2<sup>nd</sup> largest IDP group:

NA, NA

# Mobility (IDPs)

Date of arrival of first IDP group: NA Date of arrival of last IDP group: NA

Have the IDPs been displaced previously?

No

Three main reasons preventing the majority of IDPs from returning:

Lack of food, House damaged/destroyed, Lack of safety

# Mobility (returnees)

Date of return of first returnee group: NA Date of return of last returnee group: NA

Are there people displaced from this village / neighbourhood who have not returned yet?

Special needs

No. pregnant women: 0 No. breastfeeding mothers: 0

Total number of individuals with special needs: 0

Special needs include pregnant and breastfeeding women, separated, orphaned and unaccompanied children, persons with mental or physical disabilities, persons with chronic diseases or serious medical conditions and old people without caregivers.

**Protection** 

Main security provider in the village / neighbourhood: NA

Health

Most common concern: Cough Main provider: NGO/INGO

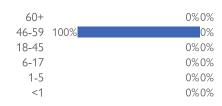
Education

Type of facility: NA

Availability of learning supplies: NA Availability of teachers: NA

# No. returnees: 47 Households: 23

Reason for displacement: Conflict Origin of largest retunee group: Uganda







# Saregoro Boma (ssid\_SS0102\_0033) Central Equatoria, Kajo-Keji



Distance from main water source

# >20 min walking

Water fit for human drinking

## Yes

People feel safe collecting water

Yes



% collapsed or in danger of shelters\*

# Unknown Not reported

Average occupants

# Unknown

Not reported

Market access (NFIs)

No



Conditions of most latrines

### Not so good

Evidence of open defecation

#### No

Hygiene promotion campaign

No



Access to food

# Yes offsite

Frequency of food assistance

#### Unknown

# Not reported

Market access (food)

No



Separate male / female latrines

#### No

Toilets / bathrooms lock from inside

#### No

Lighting around all toilets / bathrooms

No



Access to health facility

# Yes

Distance from health facility

# Off-site (<3 km)

Exclusion from health services

None



Security provided at location

#### No

Common conflict-related incidents

#### Yes

Areas avoided by women / girls

Yes



Access to primary education

#### No

Distance to nearest education facility

# Unknown

# Not reported

% children attending primary education

# Unknown

Not reported

\*The share of collapsed and in danger of collapse shelters in the figure above refers to IDP/returnee shelters only.

#### **WASH**

Connections to functioning pipelines: No

Main water purification method: None

Main water source for cooking / washing: Hand Pumps
Main water source for drinking: Hand Pumps

No. functioning boreholes: 3 Non-functioning: 4

Complaints about drinking water quality: Yes

Main problem with water: Insufficient amount

Type of toilet: Latrines No. garbage disposal points: 0

Main garbage disposal method: Burning Is solid waste a problem? Yes

#### Shelter / NFIs

Main shelter type: Tukul

Shelter materials available in nature: Poles, Bamboo, Rope, Grass Shelter mat. available from local market: Poles, Bamboo, Rope, Grass

Three most needed NFIs:

Emergency shelter kits, Kitchen sets, Hygiene kits

#### Food

Groups struggling most with food access:

Returnees, Host, community

# Central Equatoria, Kajo-Keji, Kangapo II



# Kinyiba



Location SSID: ssid\_SS0102\_0013

Postcode: SS010202 **IDPs** 0%

Accessibility: Accessible by other means of transport

Community Leader: Yes 100% Returnees

Registration: Yes, paper-based

Who is being registered: Returnees only

No. IDPs: 0 Households: 0

Reason for displacement: NA Origin of largest IDP group:

NA. NA

Origin of 2<sup>nd</sup> largest IDP group:

NA. NA

# Mobility (IDPs)

Date of arrival of first IDP group: Date of arrival of last IDP group: NA

Have the IDPs been displaced previously? No

Three main reasons preventing the majority of IDPs from returning:

Lack of food, Lack of safety

# Mobility (returnees)

Date of return of first returnee group: 2018-08-01 Date of return of last returnee group: 2018-12-01

Are there people displaced from this village / neighbourhood who have not returned yet? Yes

Special needs

No. pregnant women: No. breastfeeding mothers: 13 16

Total number of individuals with special needs: 40

Special needs include pregnant and breastfeeding women, separated, orphaned and unaccompanied children, persons with mental or physical disabilities, persons with chronic diseases or serious medical conditions and old people without caregivers.

**Protection** 

Main security provider in the village / neighbourhood: Police militia

Health

Most common concern: Malaria Main provider: NGO/INGO

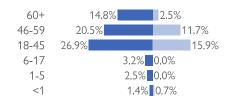
Education

Type of facility: NA

Availability of learning supplies: Availability of teachers: NA

# No. returnees: 283 Households: 71

Reason for displacement: Conflict Origin of largest retunee group: Central Equatoria, Kajo-Keji







# Kinyiba (ssid\_SS0102\_0013) Central Equatoria, Kajo-Keji



Distance from main water source

# >20 min walking

Water fit for human drinking

Yes

People feel safe collecting water

No



% collapsed or in danger of shelters\*

50-75%

Average occupants

1-4

Market access (NFIs)

No



Conditions of most latrines

### Not so good

Evidence of open defecation

Yes

Hygiene promotion campaign

Yes



Access to food

## Yes onsite

Frequency of food assistance

Unknown

Not reported

Market access (food)

No



Separate male / female latrines

No

Toilets / bathrooms lock from inside

No

Lighting around all toilets / bathrooms

No



Access to health facility

#### Yes

Distance from health facility

# Off-site (>3 km)

Exclusion from health services

None



Security provided at location

#### Yes

Common conflict-related incidents

#### Yes

Areas avoided by women / girls

No



Access to primary education

#### No

Distance to nearest education facility

# Unknown

# Not reported

% children attending primary education

# Unknown

Not reported

\*The share of collapsed and in danger of collapse shelters in the figure above refers to IDP/returnee shelters only.

#### **WASH**

Connections to functioning pipelines: No

Main water purification method: Boiling

Main water source for cooking / washing: Hand Pumps
Main water source for drinking: Hand Pumps

No. functioning boreholes: 5 Non-functioning: 7

Complaints about drinking water quality: Ye

Main problem with water: Insufficient amount

Type of toilet: Latrines No. garbage disposal points: (

Main garbage disposal method: Burning Is solid waste a problem? Yes

## Shelter / NFIs

Main shelter type: Tukul

Shelter materials available in nature: Poles, Bamboo, Rope, Grass Shelter mat. available from local market: Poles, Bamboo, Rope, Grass

Three most needed NFIs:

Emergency shelter kits, Kitchen sets, Hygiene kits

#### Food

Groups struggling most with food access:

Returnees, Host, community

# Central Equatoria, Kajo-Keji, Kangapo II



# Logili



Location SSID: ssid\_SS0102\_0019

Postcode: SS010202 IDPs 0%

Accessibility: Accessible by other means of transport

Community Leader: Yes Returnees 100%

Registration: No

Who is being registered: NA

No. IDPs: 0 Households: 0

Reason for displacement: NA

Origin of largest IDP group:

NA, NA

Origin of 2<sup>nd</sup> largest IDP group:

NA. NA

# Mobility (IDPs)

Date of arrival of first IDP group: NA Date of arrival of last IDP group: NA

Have the IDPs been displaced previously?

No

Three main reasons preventing the majority of IDPs from returning:

Lack of food

# **Mobility (returnees)**

Date of return of first returnee group: 2018-08-01 Date of return of last returnee group: 2018-11-22

Are there people displaced from this village / neighbourhood who have not returned yet?

Yes

Special needs

No. pregnant women: 0 No. breastfeeding mothers: 0

Total number of individuals with special needs:

Special needs include pregnant and breastfeeding women, separated, orphaned and unaccompanied children, persons with mental or physical disabilities, persons with chronic diseases or serious medical conditions and old people without caregivers.

#### **Protection**

Main security provider in the village / neighbourhood: NA

Health

Most common concern: Malaria Main provider: NGO/INGO

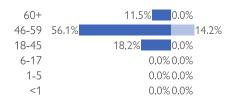
Education

Type of facility: NA

Availability of learning supplies: NA Availability of teachers: NA

# No. returnees: 148 Households: 37

Reason for displacement: Conflict Origin of largest retunee group: Central Equatoria, Kajo-Keji







# Logili (ssid\_SS0102\_0019) Central Equatoria, Kajo-Keji



Distance from main water source

# >20 min walking

Water fit for human drinking

Yes

People feel safe collecting water

Yes



% collapsed or in danger of shelters\*

50-75%

Average occupants

1-4

Market access (NFIs)

No



Conditions of most latrines

# Unknown

Not reported

Evidence of open defecation

No

Hygiene promotion campaign

No



Access to food

### Yes offsite

Frequency of food assistance

Unknown

Not reported

Market access (food)

No



Separate male / female latrines

## Unknown

Not reported

Toilets / bathrooms lock from inside

#### Unknown

Not reported

Lighting around all toilets / bathrooms

Unknown

Not reported



Access to health facility

## Yes

Distance from health facility

Off-site (>3 km)

Exclusion from health services

None



Security provided at location

#### No

Common conflict-related incidents

# Unknown

Not reported

Areas avoided by women / girls

Yes



Access to primary education

#### No

Distance to nearest education facility

# Unknown

Not reported

% children attending primary education

Unknown

Not reported

\*The share of collapsed and in danger of collapse shelters in the figure above refers to IDP/returnee shelters only.

# **WASH**

Connections to functioning pipelines: No

Main water purification method: Filtering

Main water source for cooking / washing: Piped water supply

Main water source for drinking: Hand Pumps

No. functioning boreholes: 7 Non-functioning: 6

Complaints about drinking water quality: Ye

Main problem with water: Odor/smell

Type of toilet: Open defecation No. garbage disposal points:

Main garbage disposal method: Burning Is solid waste a problem? Yes

#### Shelter / NFIs

Main shelter type: Tukul

Shelter materials available in nature: Poles, Bamboo, Rope, Grass Shelter mat. available from local market: Poles, Bamboo, Rope, Grass

Three most needed NFIs:

Emergency shelter kits, Kitchen sets, Hygiene kits

## Food

Groups struggling most with food access:

Returnees, Host, community

# Central Equatoria, Kajo-Keji, Kangapo II



# Logu



Location SSID: ssid\_SS0102\_0022

Postcode: SS010202 **IDPs** 0%

Accessibility: Accessible by foot

Community Leader: Yes 100% Returnees

Registration: Yes, paper-based

Who is being registered: Returnees only

No. IDPs: 0 Households: 0

Reason for displacement: NA

Origin of largest IDP group:

NA. NA

Origin of 2<sup>nd</sup> largest IDP group:

NA. NA

# Mobility (IDPs)

Date of arrival of first IDP group: Date of arrival of last IDP group: NA

Have the IDPs been displaced previously? No

Three main reasons preventing the majority of IDPs from returning:

Accessibility

# Mobility (returnees)

Date of return of first returnee group: 2018-08-01 Date of return of last returnee group: 2018-11-29

Are there people displaced from this village / neighbourhood who have not returned yet? Yes

Special needs

No. breastfeeding mothers: No. pregnant women:

Total number of individuals with special needs: 18

Special needs include pregnant and breastfeeding women, separated, orphaned and unaccompanied children, persons with mental or physical disabilities, persons with chronic diseases or serious medical conditions and old people without caregivers.

**Protection** 

Main security provider in the village / neighbourhood: Police militia

Health

Most common concern: Malaria Main provider: NGO/INGO

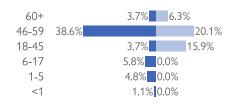
Education

Type of facility: NA

Availability of learning supplies: NA Availability of teachers: NA

# No. returnees: 189 Households: 63

Reason for displacement: Conflict Origin of largest retunee group: Central Equatoria, Kajo-Keji





59



# Logu (ssid\_SS0102\_0022) Central Equatoria, Kajo-Keji



Distance from main water source

# <20 min walking

Water fit for human drinking

Yes

People feel safe collecting water

No



% collapsed or in danger of shelters\*

50-75%

Average occupants

1-4

Market access (NFIs)

No



Conditions of most latrines

### Not so good

Evidence of open defecation

No

Hygiene promotion campaign

Yes



Access to food

## Yes offsite

Frequency of food assistance

# Unknown

Not reported

Market access (food)

No



Separate male / female latrines

No

Toilets / bathrooms lock from inside

No

Lighting around all toilets / bathrooms

Yes



Access to health facility

Yes

Distance from health facility

Off-site (>3 km)

Exclusion from health services

None



Security provided at location

#### Yes

Common conflict-related incidents

#### Yes

Areas avoided by women / girls

No



Access to primary education

#### No

Distance to nearest education facility

# Unknown

Not reported

% children attending primary education

Unknown

Not reported

\*The share of collapsed and in danger of collapse shelters in the figure above refers to IDP/returnee shelters only.

#### **WASH**

Connections to functioning pipelines: No

Main water purification method: Boiling

Main water source for cooking / washing: Hand Pumps
Main water source for drinking: Hand Pumps

No. functioning boreholes: 4 Non-functioning: 5

Complaints about drinking water quality: Ye

Main problem with water: Insufficient amount

Type of toilet: Latrines No. garbage disposal points:

Main garbage disposal method: Burning Is solid waste a problem? Yes

# Shelter / NFIs

Main shelter type: Tukul

Shelter materials available in nature: Poles, Bamboo, Rope, Grass Shelter mat. available from local market: Poles, Bamboo, Rope, Grass

Three most needed NFIs:

Emergency shelter kits, Kitchen sets, Hygiene kits

#### Food

Groups struggling most with food access:

Returnees, Host, community

# Central Equatoria, Kajo-Keji, Kangapo II

# Central Equatoria

# Merwa

SOUTH SUDAN

2018-05-15

Location SSID: ssid\_SS0102\_0029

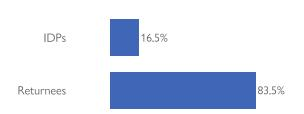
Postcode: SS010202

Accessibility: Accessible by foot

Community Leader: Yes

Registration: Yes, paper-based

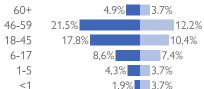
Who is being registered: IDPs and returnees



No. IDPs: 1440 Households: 288

Reason for displacement: Conflict

Origin of largest IDP group: Central Equatoria, Kajo-Keji Origin of 2<sup>nd</sup> largest IDP group: Central Equatoria, Lainya

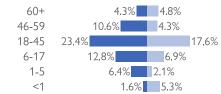


Female Male

<1 1.9% 3.7%

No. returnees: 7308 Households: 1827

Reason for displacement: Conflict Origin of largest retunee group: Central Equatoria, Kajo-Keji



Female Male

Mobility (IDPs)

Date of arrival of first IDP group: 2017-01-08

Have the IDPs been displaced previously?

Three main reasons preventing the majority of IDPs from returning:

Lack of food, House damaged/destroyed, Lack of safety

Mobility (returnees)

Date of return of first returnee group: 2017-12-14

Date of return of last returnee group: 2018-06-20

Are there people displaced from this village / neighbourhood who have not returned yet? Yes

Special needs

No. pregnant women:

No. breastfeeding mothers:

Date of arrival of last IDP group:

718

Total number of individuals with special needs:

830

Special needs include pregnant and breastfeeding women, separated, orphaned and unaccompanied children, persons with mental or physical disabilities, persons with chronic diseases or serious medical conditions and old people without caregivers.

**Protection** 

Main security provider in the village / neighbourhood:

Community Leaders

Health

Most common concern:

Malaria

Main provider: NA

Education

Type of facility: NA

Availability of learning supplies:

NA

Availability of teachers:

NA



# Merwa (ssid SS0102 0029) Central Equatoria, Kajo-Keji



Distance from main water source

# >20 min walking

Water fit for human drinking

No

People feel safe collecting water

No



% collapsed or in danger of shelters\*

0-10%

Average occupants

1-4

Market access (NFIs)

No



Conditions of most latrines

# Unknown

# Not reported

Evidence of open defecation

Yes

Hygiene promotion campaign

No



Access to food

# Yes onsite

Frequency of food assistance

# Unknown

# Not reported

Market access (food)

No



Separate male / female latrines

#### Unknown

# Not reported

Toilets / bathrooms lock from inside

#### Unknown

# Not reported

Lighting around all toilets / bathrooms

Unknown

Not reported



Access to health facility

# No

Distance from health facility

# Unknown

Not reported Exclusion from health services

Unknown

Not reported



Security provided at location

#### Yes

Common conflict-related incidents

#### Unknown

## Not reported

Areas avoided by women / girls

No



Access to primary education

#### No

Distance to nearest education facility

# Unknown

# Not reported

% children attending primary education

#### Unknown

Not reported

\*The share of collapsed and in danger of collapse shelters in the figure above refers to IDP/returnee shelters only.

# **WASH**

Connections to functioning pipelines: No

Main water purification method: Main water source for cooking / washing:

Filtering Lake/river

Main water source for drinking:

Main problem with water:

Hand Pumps

No. functioning boreholes:

Main garbage disposal method:

Non-functioning: 0

Complaints about drinking water quality:

Odor/smell

Type of toilet: Open defecation

No. garbage disposal points:

No waste disposal

Is solid waste a problem? No

#### Shelter / NFIs

Main shelter type:

Shelter materials available in nature:

Poles, Bamboo, Rope

Shelter mat. available from local market:

Poles, Bamboo, Rope

Three most needed NFIs:

Kitchen sets, Bedding sets, Adult Clothing

Tukul

# Food

Groups struggling most with food access:

IDPs, Returnees, Host, community

Main source of food:

Cultivation/Sale of livestock

Far from the village/neighbourhood Reason for lack of market access:

# Central Equatoria, Kajo-Keji, Kangapo II

# Central Equatoria

# Wudo



Location SSID: ssid\_SS0102\_0034

Postcode: SS010202 **IDPs** 0%

Accessibility: Accessible by other means of transport

Community Leader: Yes 100% Returnees

Registration: No

Who is being registered: NA

# No. IDPs: 0 Households: 0

Reason for displacement: NA

Origin of largest IDP group:

NA. NA

Origin of 2<sup>nd</sup> largest IDP group:

NA. NA

# Mobility (IDPs)

Date of arrival of first IDP group: Date of arrival of last IDP group: NA

Have the IDPs been displaced previously? No

Three main reasons preventing the majority of IDPs from returning:

Accessibility

# Mobility (returnees)

Date of return of first returnee group: 2018-08-01 Date of return of last returnee group: 2018-11-25

Are there people displaced from this village / neighbourhood who have not returned yet? Yes

# Special needs

No. breastfeeding mothers: No. pregnant women:

Total number of individuals with special needs:

Special needs include pregnant and breastfeeding women, separated, orphaned and unaccompanied children, persons with mental or physical disabilities, persons with chronic diseases or serious medical conditions and old people without caregivers.

#### **Protection**

Main security provider in the village / neighbourhood: Police militia

#### Health

Most common concern: Cough Main provider: NGO/INGO

#### Education

Type of facility: NA

Availability of learning supplies: NA Availability of teachers: NA

# No. returnees: 2 Households: 2

Reason for displacement: Conflict Origin of largest retunee group: Central Equatoria, Kajo-Keji

60+	100%	0%
46-59		0%0%
18-45		0%0%
6-17		0%0%
1-5		0%0%
<1		0%0%



63



# Wudo (ssid SS0102 0034) Central Equatoria, Kajo-Keji



Distance from main water source

# <20 min walking

Water fit for human drinking

## Yes

People feel safe collecting water

Yes



% collapsed or in danger of shelters\*

# Unknown Not reported

Average occupants

# Unknown

Not reported

Market access (NFIs)

No



Conditions of most latrines

#### Non usable

Evidence of open defecation

#### No

Hygiene promotion campaign

No



Access to food

## Yes onsite

Frequency of food assistance

#### Unknown

# Not reported

Market access (food)

Yes



Separate male / female latrines

#### No

Toilets / bathrooms lock from inside

#### Yes

Lighting around all toilets / bathrooms

No



Access to health facility

# Yes

Distance from health facility

# Off-site (>3 km)

Exclusion from health services

None



Security provided at location

#### Yes

Common conflict-related incidents

#### Yes

Areas avoided by women / girls

# Unknown

Not reported



Access to primary education

# Unknown

Not reported

Distance to nearest education facility

# Unknown

Not reported

% children attending primary education

#### Unknown

Not reported

\*The share of collapsed and in danger of collapse shelters in the figure above refers to IDP/returnee shelters only.

#### **WASH**

Connections to functioning pipelines: No

Main water purification method: Filtering

Main water source for cooking / washing: Hand Pumps Main water source for drinking: Hand Pumps

No. functioning boreholes:

Complaints about drinking water quality:

Main problem with water: Odor/smell

Type of toilet: Latrines No. garbage disposal points:

Main garbage disposal method: Burning Non-functioning: 17

Is solid waste a problem? No

Groups struggling most with food access: Returnees Cultivation/Sale of livestock Main source of food:

Emergency shelter kits, Kitchen sets, Hygiene kits

Reason for lack of market access:

Shelter / NFIs

Main shelter type: Tukul

Three most needed NFIs:

Shelter materials available in nature:

Poles, Bamboo, Rope, Grass

Shelter mat. available from local market:

Poles, Bamboo, Rope, Grass

# Central Equatoria, Kajo-Keji, Lire





Likamerok

Location SSID: ssid\_SS0102\_0016

Postcode: SS010203 **IDPs** 0%

Accessibility: Accessible by other means of transport

Community Leader: Yes 100% Returnees

Registration: Yes, paper-based

Who is being registered: Returnees only

No. IDPs: 0 Households: 0

Reason for displacement: NA

Origin of largest IDP group:

NA. NA

Origin of 2<sup>nd</sup> largest IDP group:

NA. NA

Mobility (IDPs)

Date of arrival of first IDP group: Date of arrival of last IDP group: NA

Have the IDPs been displaced previously?

Three main reasons preventing the majority of IDPs from returning:

Nothing

Mobility (returnees)

Date of return of first returnee group: 2018-04-01 Date of return of last returnee group: 2018-11-25

Are there people displaced from this village / neighbourhood who have not returned yet?

Special needs

No. breastfeeding mothers: No. pregnant women:

Total number of individuals with special needs: 36

Special needs include pregnant and breastfeeding women, separated, orphaned and unaccompanied children, persons with mental or physical disabilities, persons with chronic diseases or serious medical conditions and old people without caregivers.

**Protection** 

Main security provider in the village / neighbourhood: NA

Health

Most common concern: Malaria Main provider: NGO/INGO

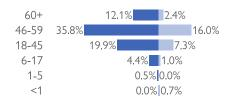
Education

Type of facility: NA

Availability of learning supplies: NA Availability of teachers: NA

# No. returnees: 413 Households: 61

Reason for displacement: Conflict Origin of largest retunee group: Central Equatoria, Kajo-Keji







# Likamerok (ssid\_SS0102\_0016) Central Equatoria, Kajo-Keji



Distance from main water source

# >20 min walking

Water fit for human drinking

Yes

People feel safe collecting water

Yes



% collapsed or in danger of shelters\*

50-75%

Average occupants

5-6

Market access (NFIs)

No



Conditions of most latrines

### Not so good

Evidence of open defecation

Yes

Hygiene promotion campaign

Yes



Access to food

# Yes offsite

Frequency of food assistance

# Unknown

Not reported

Market access (food)

No



Separate male / female latrines

No

Toilets / bathrooms lock from inside

No

Lighting around all toilets / bathrooms

No



Access to health facility

## Yes

Distance from health facility

Off-site (>3 km)

Exclusion from health services

Returnees



Security provided at location

No

Common conflict-related incidents

Yes

Areas avoided by women / girls

Yes



Access to primary education

No

Distance to nearest education facility

Unknown

Not reported

% children attending primary education

Unknown

Not reported

\*The share of collapsed and in danger of collapse shelters in the figure above refers to IDP/returnee shelters only.

#### **WASH**

Connections to functioning pipelines: No

Main water purification method: Boiling

Main water source for cooking / washing: Hand Pumps
Main water source for drinking: Hand Pumps

No. functioning boreholes: 12 Non-functioning: 2

Complaints about drinking water quality: Yes

Main problem with water: Odor/smell

Type of toilet: Latrines No. garbage disposal points:

Main garbage disposal method: Burning Is solid waste a problem? Yes

# **Shelter / NFIs**

Main shelter type: Tukul

Shelter materials available in nature: Poles, Bamboo, Rope, Grass Shelter mat. available from local market: Poles, Bamboo, Rope, Grass

Three most needed NFIs:

Emergency shelter kits, Kitchen sets, Hygiene kits

#### Food

Groups struggling most with food access: Returnees

Main source of food: Cultivation/Sale of livestock

Reason for lack of market access: Due to Conflict

# Central Equatoria, Kajo-Keji, Lire





# Longira

Location SSID: ssid\_SS0102\_0023

Postcode: SS010203 **IDPs** 0%

Accessibility: Accessible by other means of transport

Community Leader: Yes 100% Returnees

Registration: Yes, paper-based

Who is being registered: Returnees only

No. IDPs: 0 Households: 0

Reason for displacement: NA

Origin of largest IDP group:

NA. NA

Origin of 2<sup>nd</sup> largest IDP group:

NA. NA

Mobility (IDPs)

Date of arrival of first IDP group: Date of arrival of last IDP group: NA

Have the IDPs been displaced previously?

Three main reasons preventing the majority of IDPs from returning:

Nothing

Mobility (returnees)

Date of return of first returnee group: 2018-04-01 Date of return of last returnee group: 2018-11-25

Are there people displaced from this village / neighbourhood who have not returned yet? Yes

Special needs

No. pregnant women: 10 No. breastfeeding mothers: 23

Total number of individuals with special needs: 33

Special needs include pregnant and breastfeeding women, separated, orphaned and unaccompanied children, persons with mental or physical disabilities, persons with chronic diseases or serious medical conditions and old people without caregivers.

**Protection** 

Main security provider in the village / neighbourhood: NA

Health

Most common concern: Malaria Main provider: NGO/INGO

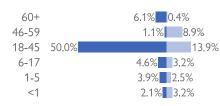
Education

Type of facility: NA

Availability of learning supplies: NA Availability of teachers: NA

# No. returnees: 280 Households: 66

Reason for displacement: Conflict Origin of largest retunee group: Central Equatoria, Kajo-Keji







# Longira (ssid\_SS0102\_0023) Central Equatoria, Kajo-Keji



Distance from main water source

# >20 min walking

Water fit for human drinking

#### Yes

People feel safe collecting water

Yes



% collapsed or in danger of shelters\*

>75%

Average occupants

1-4

Market access (NFIs)

No



Conditions of most latrines

# Not so good

Evidence of open defecation

## No

Hygiene promotion campaign

No



Access to food

## Yes offsite

Frequency of food assistance

# Unknown

Not reported

Market access (food)

No



Separate male / female latrines

#### No

Toilets / bathrooms lock from inside

#### No

Lighting around all toilets / bathrooms

No



Access to health facility

## Yes

Distance from health facility

# Off-site (>3 km)

Exclusion from health services

None



Security provided at location

#### No

Common conflict-related incidents

#### Yes

Areas avoided by women / girls

Yes



Access to primary education

#### No

Distance to nearest education facility

# Unknown

# Not reported

% children attending primary education

#### Unknown

Not reported

\*The share of collapsed and in danger of collapse shelters in the figure above refers to IDP/returnee shelters only.

#### **WASH**

Connections to functioning pipelines: No

Main water purification method: Boiling

Main water source for cooking / washing: Hand Pumps
Main water source for drinking: Hand Pumps

No. functioning boreholes: 4 Non-functioning: 5

Complaints about drinking water quality: Ye

Main problem with water: Insufficient amount

Type of toilet: Latrines No. garbage disposal points:

Main garbage disposal method: Burning Is solid waste a problem? Yes

# Shelter / NFIs

Main shelter type: Tukul

Shelter materials available in nature: Poles, Bamboo, Rope, Grass Shelter mat. available from local market: Poles, Bamboo, Rope, Grass

Three most needed NFIs:

Emergency shelter kits, Kitchen sets, Hygiene kits

#### Food

Groups struggling most with food access: Returnees

Main source of food: Cultivation/Sale of livestock

Reason for lack of market access: Due to Conflict

# Central Equatoria, Kajo-Keji, Lire

# Mekir





Location SSID: ssid\_SS0102\_0026

Postcode: SS010203 IDPs 0%

Accessibility: Accessible by other means of transport

Community Leader: Yes Returnees 100%

Registration: Yes, paper-based

Who is being registered: Returnees only

No. IDPs: 0 Households: 0

Reason for displacement: NA

Origin of largest IDP group:

NA, NA

Origin of 2<sup>nd</sup> largest IDP group:

NA. NA

# Mobility (IDPs)

Date of arrival of first IDP group: NA Date of arrival of last IDP group: NA

Have the IDPs been displaced previously?

Three main reasons preventing the majority of IDPs from returning:

Nothing

# **Mobility (returnees)**

Date of return of first returnee group: 2018-04-01 Date of return of last returnee group: 2018-11-25

Are there people displaced from this village / neighbourhood who have not returned yet?

Yes

Special needs

No. pregnant women: 0 No. breastfeeding mothers: 0

Total number of individuals with special needs:

Special needs include pregnant and breastfeeding women, separated, orphaned and unaccompanied children, persons with mental or physical disabilities, persons with chronic diseases or serious medical conditions and old people without caregivers.

**Protection** 

Main security provider in the village / neighbourhood: NA

Health

Most common concern: Cough Main provider: NGO/INGO

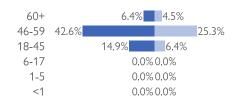
Education

Type of facility: NA

Availability of learning supplies: NA Availability of teachers: NA

# No. returnees: 470 Households: 74

Reason for displacement: Conflict Origin of largest retunee group: Central Equatoria, Kajo-Keji







# Mekir (ssid\_SS0102\_0026) Central Equatoria, Kajo-Keji



Distance from main water source

# >20 min walking

Water fit for human drinking

Yes

People feel safe collecting water

Yes



% collapsed or in danger of shelters\*

50-75%

Average occupants

5-6

Market access (NFIs)

No



Conditions of most latrines

### Not so good

Evidence of open defecation

Yes

Hygiene promotion campaign

No



Access to food

# Yes offsite

Frequency of food assistance

# Unknown

Not reported

Market access (food)

No



Separate male / female latrines

No

Toilets / bathrooms lock from inside

No

Lighting around all toilets / bathrooms

No



Access to health facility

#### Yes

Distance from health facility

Off-site (<3 km)

Exclusion from health services

None



Security provided at location

No

Common conflict-related incidents

Yes

Areas avoided by women / girls

Yes



Access to primary education

No

Distance to nearest education facility

Unknown Not reported

% children attending primary education

Unknown

Not reported

\*The share of collapsed and in danger of collapse shelters in the figure above refers to IDP/returnee shelters only.

#### **WASH**

Connections to functioning pipelines: No

Main water purification method: Filtering

Main water source for cooking / washing: Hand Pumps
Main water source for drinking: Hand Pumps

No. functioning boreholes: 3 Non-functioning: 8

Complaints about drinking water quality: Yes

Main problem with water: Insufficient amount

Type of toilet: Latrines No. garbage disposal points:

Main garbage disposal method: Burning Is solid waste a problem? Yes

# Shelter / NFIs

Main shelter type: Tukul

Shelter materials available in nature: Poles, Bamboo, Rope, Grass Shelter mat. available from local market: Poles, Bamboo, Rope, Grass

Three most needed NFIs:

Emergency shelter kits, Kitchen sets, Hygiene kits

#### Food

Groups struggling most with food access:

Returnees, Host, community

# Central Equatoria, Kajo-Keji, Lire

# Central Equatoria

# Mere



NA

Location SSID: ssid SS0102 0027

Postcode: SS010203

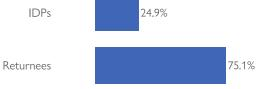
Accessibility: Accessible by other means of transport

Mobility (IDPs)

Registration: Yes, paper-based

Community Leader: Yes

Who is being registered: Returnees only



No. IDPs: 249 Households: 53

Reason for displacement: Conflict

Origin of largest IDP group: Central Equatoria, Kajo-Keji Origin of 2<sup>nd</sup> largest IDP group: NA. NA





Mobility (returnees)

Date of return of first returnee group: 2018-04-01

Date of arrival of first IDP group:

Have the IDPs been displaced previously?

Date of return of last returnee group: 2018-11-21

Yes

Date of arrival of last IDP group:

Are there people displaced from this village / neighbourhood who have not returned yet?

30

Special needs

No. pregnant women:

19

No. breastfeeding mothers: 11

Total number of individuals with special needs:

Special needs include pregnant and breastfeeding women, separated, orphaned and unaccompanied children, persons with mental or physical disabilities, persons with chronic diseases or serious medical conditions and old people without caregivers.

**Protection** 

Main security provider in the village / neighbourhood: Police militia

Three main reasons preventing the majority of IDPs from returning:

House damaged/destroyed, Lack of safety, No livelihood

Health

Most common concern: Malaria Main provider: NGO/INGO

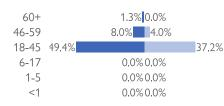
Education

Type of facility: Formal Primary Education

Availability of learning supplies: Yes Availability of teachers: Yes

# No. returnees: 749 Households: 110

Reason for displacement: Conflict Origin of largest retunee group: Central Equatoria, Kajo-Keji







# Mere (ssid\_SS0102\_0027) Central Equatoria, Kajo-Keji



Distance from main water source

# <20 min walking

Water fit for human drinking

Yes

People feel safe collecting water

Yes



% collapsed or in danger of shelters\*

10-25%

Average occupants

5-6

Market access (NFIs)

No



Conditions of most latrines

# Unknown

# Not reported

Evidence of open defecation

Yes

Hygiene promotion campaign

No



Access to food

# Yes offsite

Frequency of food assistance

# Unknown

Not reported

Market access (food)

No



Separate male / female latrines

# Unknown

# Not reported

Toilets / bathrooms lock from inside

No

Lighting around all toilets / bathrooms

No



Access to health facility

# Yes

Distance from health facility

Off-site (<3 km)

Exclusion from health services

**IDPs** 



Security provided at location

### Yes

Common conflict-related incidents

Yes

Areas avoided by women / girls

Yes



Access to primary education

# Yes

Distance to nearest education facility

1-2 km

% children attending primary education

25-50%

\*The share of collapsed and in danger of collapse shelters in the figure above refers to IDP/returnee shelters only.

# **WASH**

Connections to functioning pipelines: No

Main water purification method: Filtering

Main water source for cooking / washing: Hand Pumps
Main water source for drinking: Hand Pumps

No. functioning boreholes: 6 Non-functioning: 16

Complaints about drinking water quality: Yes

Main problem with water: Odor/smell

Type of toilet: Individual toilets No. garbage disposal points:

Main garbage disposal method: Burning Is solid waste a problem? Yes

Shelter / NFIs

Main shelter type: Tukul

Shelter materials available in nature: Poles, Bamboo, Rope, Grass Shelter mat. available from local market: Poles, Bamboo, Rope, Grass

Three most needed NFIs:

Emergency shelter kits, Kitchen sets, Hygiene kits

### Food

Groups struggling most with food access:

Returnees, Host, community

Main source of food: Cultivation/Sale of livestock
Reason for lack of market access: Due to Conflict

# Central Equatoria, Kajo-Keji, Lire







Location SSID: ssid\_SS0102\_0032

Postcode: SS010203 IDPs 0%

Accessibility: Accessible by other means of transport

Community Leader: Yes Returnees 100%

Registration: Yes, paper-based

Who is being registered: Returnees only

No. IDPs: 0 Households: 0

Reason for displacement: NA

Origin of largest IDP group:

NA, NA

Origin of 2<sup>nd</sup> largest IDP group:

NA. NA

# Mobility (IDPs)

Date of arrival of first IDP group: NA Date of arrival of last IDP group: NA

Have the IDPs been displaced previously?

Three main reasons preventing the majority of IDPs from returning:

Nothing

# **Mobility (returnees)**

Date of return of first returnee group: 2018-04-01 Date of return of last returnee group: 2018-11-22

Are there people displaced from this village / neighbourhood who have not returned yet?

Yes

Special needs

No. pregnant women: 0 No. breastfeeding mothers: 0

Total number of individuals with special needs:

Special needs include pregnant and breastfeeding women, separated, orphaned and unaccompanied children, persons with mental or physical disabilities, persons with chronic diseases or serious medical conditions and old people without caregivers.

**Protection** 

Main security provider in the village / neighbourhood: NA

Health

Most common concern: Malaria Main provider: NGO/INGO

Education

Type of facility: NA

Availability of learning supplies: NA Availability of teachers: NA

# No. returnees: 210 Households: 42

Reason for displacement: Conflict Origin of largest retunee group: Central Equatoria, Kajo-Keji







# Romgi (ssid\_SS0102\_0032) Central Equatoria, Kajo-Keji



Distance from main water source

# >20 min walking

Water fit for human drinking

### Yes

People feel safe collecting water

Yes



% collapsed or in danger of shelters\*

# Unknown Not reported

Average occupants

# Unknown Not reported

Market access (NFIs)

No



Conditions of most latrines

# Not so good

Evidence of open defecation

# Yes

Hygiene promotion campaign

No



Access to food

# Yes offsite

Frequency of food assistance

# Unknown

# Not reported

Market access (food)

No



Separate male / female latrines

### No

Toilets / bathrooms lock from inside

# No

Lighting around all toilets / bathrooms

No



Access to health facility

# Yes

Distance from health facility

# Off-site (<3 km)

Exclusion from health services

None



Security provided at location

### No

Common conflict-related incidents

# Yes

Areas avoided by women / girls

Yes



Access to primary education

# No

Distance to nearest education facility

# Unknown

# Not reported

% children attending primary education

# Unknown

Not reported

\*The share of collapsed and in danger of collapse shelters in the figure above refers to IDP/returnee shelters only.

# **WASH**

Connections to functioning pipelines: No
Main water purification method: Filtering

Main water source for cooking / washing: Hand Pumps
Main water source for drinking: Hand Pumps

No. functioning boreholes: 5 Non-functioning: 8

Complaints about drinking water quality: Ye

Main problem with water: Insufficient amount

Type of toilet: Latrines No. garbage disposal points:

Main garbage disposal method: Burning Is solid waste a problem? Yes

# Shelter / NFIs

Main shelter type: Tukul

Shelter materials available in nature: Poles, Bamboo, Rope, Grass Shelter mat. available from local market: Poles, Bamboo, Rope, Grass

Three most needed NFIs:

Emergency shelter kits, Kitchen sets, Hygiene kits

### Food

Groups struggling most with food access:

Returnees, Host, community

Main source of food: Cultivation/Sale of livestock
Reason for lack of market access: Due to Conflict

# Central Equatoria, Kajo-Keji, Liwolo

# Central Equatoria

# Gogorsua

SOUTH SUDAN

Location SSID: ssid SS0102 0005

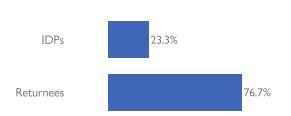
Postcode: SS010204

Accessibility: Accessible by foot

Community Leader: Yes

Registration: No

Who is being registered: NA



No. IDPs: 566 Households: 103

Reason for displacement: Conflict

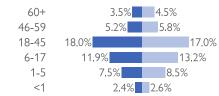
Origin of largest IDP group: Central Equatoria, Kajo-Keji Origin of 2<sup>nd</sup> largest IDP group: Central Equatoria, Lainya



Female Male

# No. returnees: 1863 Households: 414

Reason for displacement: Conflict Origin of largest retunee group: Uganda





# Mobility (IDPs)

Date of arrival of first IDP group: Date of arrival of last IDP group: NA

Have the IDPs been displaced previously?

Yes

Three main reasons preventing the majority of IDPs from returning:

House damaged/destroyed, Lack of safety, No livelihood

# Mobility (returnees)

Date of return of first returnee group: 2017-12-23 Date of return of last returnee group: 2018-12-12

Are there people displaced from this village / neighbourhood who have not returned yet? Yes

# Special needs

No. pregnant women: 13 No. breastfeeding mothers: 193

Total number of individuals with special needs: 341

Special needs include pregnant and breastfeeding women, separated, orphaned and unaccompanied children, persons with mental or physical disabilities, persons with chronic diseases or serious medical conditions and old people without caregivers.

# **Protection**

Main security provider in the village / neighbourhood: Local Authorities

### Health

Most common concern: Malaria Main provider: NA

# Education

Type of facility: NA

Availability of learning supplies: NA Availability of teachers: NA



# Gogorsua (ssid\_SS0102\_0005) Central Equatoria, Kajo-Keji



Distance from main water source

# >20 min walking

Water fit for human drinking

No

People feel safe collecting water

Yes



% collapsed or in danger of shelters\*

0-10%

Average occupants

1-4

Market access (NFIs)

Yes



Conditions of most latrines

# Unknown

# Not reported

Evidence of open defecation

Yes

Hygiene promotion campaign

No



Access to food

# Yes offsite

Frequency of food assistance

# Unknown

Not reported

Market access (food)

No

Is solid waste a problem? No



Separate male / female latrines

# Unknown

# Not reported

Toilets / bathrooms lock from inside

### Unknown

# Not reported

Lighting around all toilets / bathrooms

Unknown

Not reported



Access to health facility

# No

Distance from health facility

# Unknown Not reported

Exclusion from health services

Unknown

Not reported

Shelter / NFIs

Main shelter type:

Three most needed NFIs:



Security provided at location

### Yes

Common conflict-related incidents

# No

Areas avoided by women / girls

Yes



Access to primary education

# No

Distance to nearest education facility

# Unknown

# Not reported

% children attending primary education

Unknown

Temporary shelter (Rakooba)

Not reported

Poles, Rope, Grass

\*The share of collapsed and in danger of collapse shelters in the figure above refers to IDP/returnee shelters only.

# **WASH**

Connections to functioning pipelines: No

Main water purification method: Boiling

Main water source for cooking / washing: Surface water

Main water source for drinking: Lake/river

No. functioning boreholes: Non-functioning: 0

Complaints about drinking water quality: Yes

Main problem with water: Insufficient amount

No. garbage disposal points: Type of toilet: Open defecation

Main garbage disposal method: Burning

Food

Groups struggling most with food access:

Kitchen sets, Bedding sets, Mosquito nets

Shelter materials available in nature:

IDPs. Returnees

Main source of food: Cultivation/Sale of livestock Reason for lack of market access: Other, Specify

Shelter mat. available from local market: Poles, Rope, Grass

# Central Equatoria, Kajo-Keji, Liwolo

# Central Equatoria

# Goloko



2017-10-20

Location SSID: ssid\_SS0102\_0006

Postcode: SS010204

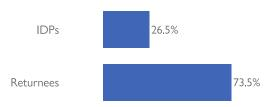
Accessibility: Accessible by foot

Community Leader: Yes

Registration: Yes, biometric

Who is being registered: IDPs and returnees

Mobility (IDPs)

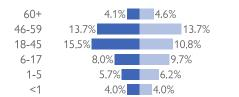


Date of arrival of last IDP group:

No. IDPs: 1331 Households: 239

Reason for displacement: Conflict

Origin of largest IDP group: Central Equatoria, Kajo-Keji Origin of 2<sup>nd</sup> largest IDP group: Central Equatoria, Kajo-Keji



Female Male

# Lack of food, House damaged/destroyed, Lack of safety Mobility (returnees)

Date of arrival of first IDP group:

Have the IDPs been displaced previously?

Date of return of first returnee group: NA Date of return of last returnee group: 2018-11-15

Are there people displaced from this village / neighbourhood who have not returned yet?

Yes

Special needs

No. pregnant women: 1 No. breastfeeding mothers: 319

Yes

Total number of individuals with special needs: 387

Three main reasons preventing the majority of IDPs from returning:

Special needs include pregnant and breastfeeding women, separated, orphaned and unaccompanied children, persons with mental or physical disabilities, persons with chronic diseases or serious medical conditions and old people without caregivers.

**Protection** 

Main security provider in the village / neighbourhood: Local Authorities

Health

Most common concern: Malaria Main provider: Local Clinic

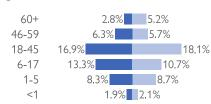
**Education** 

Type of facility: NA

Availability of learning supplies: NA Availability of teachers: NA

# No. returnees: 3695 Households: 821

Reason for displacement: Conflict Origin of largest retunee group: Uganda







# Goloko (ssid\_SS0102\_0006) Central Equatoria, Kajo-Keji



Distance from main water source

>20 min walking

Water fit for human drinking

No

People feel safe collecting water

Yes



% collapsed or in danger of shelters\*

0-10%

Average occupants

1-4

Market access (NFIs)

Yes



Conditions of most latrines

Unknown

Not reported

Evidence of open defecation

Yes

Hygiene promotion campaign

Yes



Access to food

Yes offsite

Frequency of food assistance

Unknown

Not reported

Market access (food)

Yes



Separate male / female latrines

Unknown

Not reported

Toilets / bathrooms lock from inside

Unknown

Not reported

Lighting around all toilets / bathrooms

Unknown

Not reported



Access to health facility

Yes

Distance from health facility

Off-site (>3 km)

Exclusion from health services

None



Security provided at location

Yes

Common conflict-related incidents

Unknown

Not reported

Areas avoided by women / girls

No



Access to primary education

No

Distance to nearest education facility

Unknown

Not reported

% children attending primary education

Unknown

Not reported

\*The share of collapsed and in danger of collapse shelters in the figure above refers to IDP/returnee shelters only.

# **WASH**

Connections to functioning pipelines: No

Main water purification method: Boiling

Main water source for cooking / washing: Surface water

Main water source for drinking: Unprotected well

No. functioning boreholes: 0 Non-functioning: 1

Complaints about drinking water quality: Yes

Main problem with water: Odor/smell

Type of toilet: Open defecation No. garbage disposal points: 10

Main garbage disposal method: No waste disposal Is solid waste a problem? No

# Shelter / NFIs

Main shelter type: Tukul

Shelter materials available in nature: Poles, Rope, Grass Shelter mat. available from local market: Poles, Rope, Grass

Three most needed NFIs:

Kitchen sets, Bedding sets, Hygiene kits

Food

Groups struggling most with food access:

IDPs, Returnees

Main source of food: Cultivation/Sale of livestock

Reason for lack of market access: NA

# Central Equatoria, Kajo-Keji, Liwolo

# Central Equatoria

# Mapu

SOUTH SUDAN

NA

Location SSID: ssid SS0102 0025

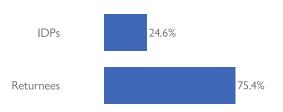
Postcode: SS010204

Accessibility: Accessible by foot

Community Leader: Yes

Registration: Yes, biometric

Who is being registered: IDPs and returnees



No. IDPs: 826 Households: 150

Reason for displacement: Conflict

Origin of largest IDP group: Central Equatoria, Kajo-Keji Origin of 2<sup>nd</sup> largest IDP group: Central Equatoria, Kajo-Keji

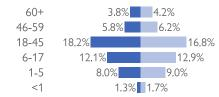


Female Male

<1

No. returnees: 2533 Households: 563

Reason for displacement: Conflict Origin of largest retunee group: Uganda





Mobility (IDPs)

Date of arrival of first IDP group: 2017-02-08

Have the IDPs been displaced previously?

Unknown

Three main reasons preventing the majority of IDPs from returning:

Lack of food, House damaged/destroyed, Lack of safety

Mobility (returnees)

Date of return of first returnee group: 2017-12-23

Date of return of last returnee group: NA

Are there people displaced from this village / neighbourhood who have not returned yet?

Special needs

No. pregnant women:

No. breastfeeding mothers: 50

Date of arrival of last IDP group:

Total number of individuals with special needs: 187

Special needs include pregnant and breastfeeding women, separated, orphaned and unaccompanied children, persons with mental or physical disabilities, persons with chronic diseases or serious medical conditions and old people without caregivers.

**Protection** 

Main security provider in the village / neighbourhood: Community Leaders

Health

Most common concern: Malaria Main provider: NA

Education

Type of facility: NA

Availability of learning supplies: NA Availability of teachers: NA



# Mapu (ssid\_SS0102\_0025) Central Equatoria, Kajo-Keji



Distance from main water source

# >20 min walking

Water fit for human drinking

No

People feel safe collecting water

No



% collapsed or in danger of shelters\*

25-50%

Average occupants

1-4

Market access (NFIs)

Yes



Conditions of most latrines

# Unknown

# Not reported

Evidence of open defecation

Yes

Hygiene promotion campaign

No



Access to food

# Yes offsite

Frequency of food assistance

# Unknown

# Not reported

Market access (food)

No



Separate male / female latrines

# Unknown

# Not reported

Toilets / bathrooms lock from inside

### Unknown

# Not reported

Lighting around all toilets / bathrooms

Unknown

Not reported



Access to health facility

# No

Distance from health facility

# Unknown Not reported

Exclusion from health services

Unknown

Not reported



Security provided at location

### Yes

Common conflict-related incidents

### Unknown

# Not reported

Areas avoided by women / girls

No



Access to primary education

# No

Distance to nearest education facility

# Unknown

# Not reported

% children attending primary education

# Unknown

Not reported

\*The share of collapsed and in danger of collapse shelters in the figure above refers to IDP/returnee shelters only.

# **WASH**

Connections to functioning pipelines: No

Main water purification method: Boiling

Main water source for cooking / washing: Surface water

Main water source for drinking: Unprotected well

No. functioning boreholes: 0 Non-functioning: 0

Complaints about drinking water quality: Ye.

Main problem with water: Odor/smell

Type of toilet: Open defecation No. garbage disposal points:

Main garbage disposal method: No waste disposal Is solid waste a problem? Yes

# Shelter / NFIs

Main shelter type: Tukul

Shelter materials available in nature: Poles, Grass
Shelter mat. available from local market: Poles, Grass

Three most needed NFIs:

Kitchen sets, Bedding sets, Adult Clothing

# Food

Groups struggling most with food access:

IDPs, Returnees

Main source of food: Cult

Cultivation/Sale of livestock

Reason for lack of market access: Far from the village/neighbourhood

# Central Equatoria, Kajo-Keji, Nyepo

# Central Equatoria

# Kansuk



Location SSID: ssid\_SS0102\_0008

Postcode: SS010205 **IDPs** 0%

Accessibility: Accessible by foot

Community Leader: Yes 100% Returnees

Registration: Yes, paper-based

Who is being registered: Returnees only

No. IDPs: 0 Households: 0

Reason for displacement: NA Origin of largest IDP group:

NA. NA

Origin of 2<sup>nd</sup> largest IDP group:

NA. NA

# Mobility (IDPs)

Date of arrival of first IDP group: Date of arrival of last IDP group: NA

Have the IDPs been displaced previously?

No

Three main reasons preventing the majority of IDPs from returning:

House damaged/destroyed, Lack of safety, No livelihood

Mobility (returnees)

Date of return of first returnee group: 2018-06-14 Date of return of last returnee group: 2018-11-24

Are there people displaced from this village / neighbourhood who have not returned yet? Yes

Special needs

No. breastfeeding mothers: No. pregnant women:

Total number of individuals with special needs:

Special needs include pregnant and breastfeeding women, separated, orphaned and unaccompanied children, persons with mental or physical disabilities, persons with chronic diseases or serious medical conditions and old people without caregivers.

**Protection** 

Main security provider in the village / neighbourhood: Police militia

Health

Most common concern: Cough Main provider: NGO/INGO

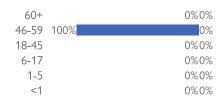
Education

Type of facility: NA

Availability of learning supplies: NA Availability of teachers: NA

# No. returnees: 33 Households: 6

Reason for displacement: Conflict Origin of largest retunee group: Central Equatoria, Kajo-Keji







# Kansuk (ssid\_SS0102\_0008) Central Equatoria, Kajo-Keji



Distance from main water source

# >20 min walking

Water fit for human drinking

### Yes

People feel safe collecting water

Yes



% collapsed or in danger of shelters\*

# Unknown Not reported

Average occupants

# Unknown

Not reported

Market access (NFIs)

No



Conditions of most latrines

# Not so good

Evidence of open defecation

### Yes

Hygiene promotion campaign

Yes



Access to food

# Yes offsite

Frequency of food assistance

# Irregular

Market access (food)

No



Separate male / female latrines

### No

Toilets / bathrooms lock from inside

# No

Lighting around all toilets / bathrooms

No



Access to health facility

# Yes

Distance from health facility

# Off-site (>3 km)

Exclusion from health services

None



Security provided at location

### Yes

Common conflict-related incidents

# Yes

Areas avoided by women / girls

Yes



Access to primary education

# No

Distance to nearest education facility

# Unknown

# Not reported

% children attending primary education

### Unknown

Not reported

\*The share of collapsed and in danger of collapse shelters in the figure above refers to IDP/returnee shelters only.

# **WASH**

Connections to functioning pipelines: No

Main water purification method: Filtering

Main water source for cooking / washing: Protected well
Main water source for drinking: Hand Pumps

No. functioning boreholes: 2 Non-functioning: 6

Complaints about drinking water quality: Yes

Main problem with water: Insufficient amount

Type of toilet: Latrines No. garbage disposal points:

Main garbage disposal method: Burning Is solid waste a problem? Yes

# Shelter / NFIs

Main shelter type: Tukul

Shelter materials available in nature: Poles, Bamboo, Rope, Grass Shelter mat. available from local market: Poles, Bamboo, Rope, Grass

Three most needed NFIs:

Emergency shelter kits, Kitchen sets, Hygiene kits

### Food

Groups struggling most with food access:

Returnees, Host, community

Main source of food: Food assistance

Reason for lack of market access: Due to Conflict

# Central Equatoria, Kajo-Keji, Nyepo



# Lovi Boma



Location SSID: ssid\_SS0102\_0024

Postcode: SS010205 **IDPs** 0%

Accessibility: Accessible by foot

Community Leader: Yes 100% Returnees

Registration: Yes, paper-based

Who is being registered: Returnees only

No. IDPs: 0 Households: 0

Reason for displacement: NA Origin of largest IDP group:

NA. NA

Origin of 2<sup>nd</sup> largest IDP group:

NA. NA

# Mobility (IDPs)

Date of arrival of first IDP group: Date of arrival of last IDP group: NA

Have the IDPs been displaced previously? No

Three main reasons preventing the majority of IDPs from returning:

Accessibility, House damaged/destroyed, Lack of safety

# Mobility (returnees)

Date of return of first returnee group: 2018-08-01 Date of return of last returnee group: NA

Are there people displaced from this village / neighbourhood who have not returned yet?

Special needs

No. breastfeeding mothers: No. pregnant women:

Total number of individuals with special needs:

Special needs include pregnant and breastfeeding women, separated, orphaned and unaccompanied children, persons with mental or physical disabilities, persons with chronic diseases or serious medical conditions and old people without caregivers.

**Protection** 

Main security provider in the village / neighbourhood: NA

Health

Most common concern: Malaria Main provider: NGO/INGO

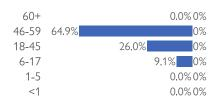
Education

Type of facility: NA

Availability of learning supplies: NA Availability of teachers: NA

# No. returnees: 77 Households: 12

Reason for displacement: Conflict Origin of largest retunee group: Central Equatoria, Kajo-Keji







# Lovi Boma (ssid\_SS0102\_0024) Central Equatoria, Kajo-Keji



Distance from main water source

# >20 min walking

Water fit for human drinking

No

People feel safe collecting water

Yes



% collapsed or in danger of shelters\*

# Unknown Not reported

Average occupants

# Unknown Not reported

Market access (NFIs)

Yes



Conditions of most latrines

# Not so good

Evidence of open defecation

Yes

Hygiene promotion campaign

No



Access to food

# Yes offsite

Frequency of food assistance

# Unknown

# Not reported

Market access (food)

No



Separate male / female latrines

### No

Toilets / bathrooms lock from inside

# No

Lighting around all toilets / bathrooms

No



Access to health facility

# Yes

Distance from health facility

# Off-site (<3 km)

Exclusion from health services

None



Security provided at location

### No

Common conflict-related incidents

### Yes

Areas avoided by women / girls

Yes



Access to primary education

# No

Distance to nearest education facility

# Unknown

# Not reported

% children attending primary education

# Unknown

Not reported

\*The share of collapsed and in danger of collapse shelters in the figure above refers to IDP/returnee shelters only.

# **WASH**

Connections to functioning pipelines: No

Main water purification method: Unknown

Main water source for cooking / washing: Protected well
Main water source for drinking: Hand Pumps

No. functioning boreholes: 1 Non-functioning: 6

Complaints about drinking water quality: Yes

Main problem with water: Insufficient amount

Type of toilet: Latrines No. garbage disposal points:

Main garbage disposal method: Burning Is solid waste a problem? Yes

# Shelter / NFIs

Main shelter type: Tukul

Shelter materials available in nature: Poles, Bamboo, Rope, Grass Shelter mat. available from local market: Poles, Bamboo, Rope, Grass

Three most needed NFIs:

Emergency shelter kits, Kitchen sets, Hygiene kits

### Food

Groups struggling most with food access:

Returnees, Host, community

Main source of food: Cultivation/Sale of livestock Reason for lack of market access: Due to Conflict

# Central Equatoria, Lainya, Kenyi

# Central Equatoria

# Kenyi

IOM DISPLACEMENT TRACKING MATRIX SOUTH SUDAN

2018-10-13

Location SSID: ssid\_SS0103\_0002

Postcode: SS010301

Accessibility: Accessible by car

Community Leader: Yes

Registration: Yes, paper-based

Who is being registered: IDPs, returnees and host community

IDPs 70.5%

Returnees 29.5%

No. IDPs: 1463 Households: 266

Reason for displacement: Conflict

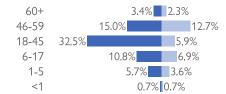
Origin of largest IDP group: Central Equatoria, Lainya Origin of 2<sup>nd</sup> largest IDP group: Central Equatoria, Lainya



Female Male

No. returnees: 613 Households: 112

Reason for displacement: Conflict Origin of largest retunee group: Central Equatoria, Lainya



Female Male

# Mobility (IDPs)

Date of arrival of first IDP group: 2016-08-11 Date of arrival of last IDP group:

Have the IDPs been displaced previously?

Yes

Three main reasons preventing the majority of IDPs from returning:

Lack of food, House damaged/destroyed, Lack of safety

**Mobility (returnees)** 

Date of return of first returnee group: 2017-06-02 Date of return of last returnee group: 2018-09-05

Are there people displaced from this village / neighbourhood who have not returned yet?

Yes

Special needs

No. pregnant women: 36 No. breastfeeding mothers: 4

Total number of individuals with special needs: 398

Special needs include pregnant and breastfeeding women, separated, orphaned and unaccompanied children, persons with mental or physical disabilities, persons with chronic diseases or serious medical conditions and old people without caregivers.

**Protection** 

Main security provider in the village / neighbourhood: Military

Health

Most common concern: Malaria Main provider: NGO/INGO

**Education** 

Type of facility: NA

Availability of learning supplies: NA Availability of teachers: NA



# Kenyi (ssid\_SS0103\_0002) Central Equatoria, Lainya



Distance from main water source

# >20 min walking

Water fit for human drinking

No

People feel safe collecting water

Yes



% collapsed or in danger of shelters\*

# Unknown Not reported

Average occupants

# Unknown

Not reported Market access (NFIs)

No



Conditions of most latrines

# Unknown

Not reported

Evidence of open defecation

Yes

Hygiene promotion campaign

Access to food

No

Yes offsite

Irregular

No

Frequency of food assistance

Market access (food)



Access to health facility

# Yes

Separate male / female latrines

Unknown

Not reported

Toilets / bathrooms lock from inside

Unknown

Not reported

Lighting around all toilets / bathrooms

Unknown

Not reported

Distance from health facility

On-site (<3 km)

Exclusion from health services

None



Security provided at location

### Yes

Common conflict-related incidents

# Unknown

# Not reported

Areas avoided by women / girls

No



Access to primary education

# No

Distance to nearest education facility

# Unknown

Not reported

% children attending primary education

Unknown

Not reported

\*The share of collapsed and in danger of collapse shelters in the figure above refers to IDP/returnee shelters only.

# **WASH**

Connections to functioning pipelines: No

Main water purification method: None

Main water source for cooking / washing: Hand Pumps
Main water source for drinking: Hand Pumps

No. functioning boreholes: 5 Non-functioning: 3

Complaints about drinking water quality: Yes

Main problem with water: Too far

Type of toilet: Open defecation No. garbage disposal points:

Main garbage disposal method: No waste disposal Is solid waste a problem? Yes

# Shelter / NFIs

Main shelter type: Tukul

Shelter materials available in nature: Poles, Rope, Grass

Shelter mat, available from local market: None

Three most needed NFIs:

Kitchen sets, Hygiene kits, Adult Clothing

# Food

Groups struggling most with food access:

IDPs, Returnees, Host, community

Main source of food: Food assistance

Reason for lack of market access: Other, Specify

# Central Equatoria, Lainya, Kenyi

# Central Equatoria

# Limbe



72.9%

27,1%


**IDPs** 

Location SSID: ssid SS0103 0004

Postcode: SS010301

Accessibility: Accessible by car

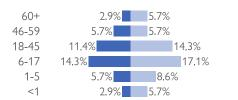
Who is being registered: IDPs, returnees and host community



# No. IDPs: 35 Households: 6

Reason for displacement: Conflict

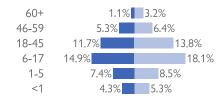
Origin of largest IDP group: Central Equatoria, Lainya Origin of 2<sup>nd</sup> largest IDP group: Central Equatoria, Lainya



# Female Male

# No. returnees: 94 Households: 17

Reason for displacement: Conflict Origin of largest retunee group: Central Equatoria, Lainya





# Mobility (IDPs)

Date of arrival of first IDP group: 2016-08-14 Date of arrival of last IDP group: 2018-09-20

Have the IDPs been displaced previously?

Three main reasons preventing the majority of IDPs from returning:

Lack of food, House damaged/destroyed, Lack of safety

# Mobility (returnees)

Date of return of first returnee group: 2017-06-14 Date of return of last returnee group: 2018-10-07

Are there people displaced from this village / neighbourhood who have not returned yet?

# Special needs

No. pregnant women: 10 No. breastfeeding mothers: 18

Total number of individuals with special needs: 55

Special needs include pregnant and breastfeeding women, separated, orphaned and unaccompanied children, persons with mental or physical disabilities, persons with chronic diseases or serious medical conditions and old people without caregivers.

# **Protection**

Main security provider in the village / neighbourhood: Military

# Health

Main provider: NGO/INGO Most common concern: Malaria

### Education

Type of facility: NA

Availability of learning supplies: NA Availability of teachers: NA



# Limbe (ssid\_SS0103\_0004) Central Equatoria, Lainya



Distance from main water source

# <20 min walking

Water fit for human drinking

No

People feel safe collecting water

Yes



% collapsed or in danger of shelters\*

# Unknown Not reported

Average occupants

# Unknown Not reported

Market access (NFIs)

No



Conditions of most latrines

# Unknown

Not reported

Evidence of open defecation

Yes

Hygiene promotion campaign

Access to food

No

Yes offsite

Irregular

Yes

Frequency of food assistance

Market access (food)



Separate male / female latrines

Unknown

Not reported

Toilets / bathrooms lock from inside

Unknown

Not reported

Lighting around all toilets / bathrooms

Unknown

Access to health facility

# Yes

Distance from health facility

On-site (>3 km)

Exclusion from health services

None



Security provided at location

### Yes

Common conflict-related incidents

No

Areas avoided by women / girls

No



Access to primary education

# No

Distance to nearest education facility

# Unknown Not reported

% children attending primary education

Unknown

Not reported

\*The share of collapsed and in danger of collapse shelters in the figure above refers to IDP/returnee shelters only.

# **WASH**

Connections to functioning pipelines: No

Main water purification method: None

Main water source for cooking / washing: Hand Pumps
Main water source for drinking: Hand Pumps

No. functioning boreholes: 3 Non-functioning: 5

Complaints about drinking water quality: Yes

Main problem with water: Taste

Type of toilet: Open defecation No. garbage disposal points: (

Main garbage disposal method: No waste disposal Is solid waste a problem? Yes

# Shelter / NFIs

Main shelter type: Tukul

Shelter materials available in nature: Poles, Rope, Grass

Shelter mat, available from local market: None

Three most needed NFIs:

Emergency shelter kits, Kitchen sets, Child Clothing

### Food

Groups struggling most with food access:

IDPs, Returnees, Host, community

Main source of food: Food assistance Reason for lack of market access: NA

# Central Equatoria, Lainya, Kenyi

# Central Equatoria

# Loka

SOUTH SUDAN

2018-10-17

94

Location SSID: ssid SS0103 0006

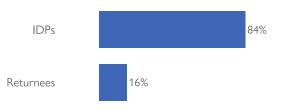
Postcode: SS010301

Accessibility: Accessible by car

Community Leader: Yes

Registration: Yes, paper-based

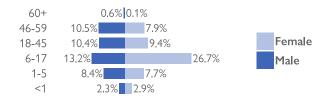
Who is being registered: IDPs, returnees and host community



No. IDPs: 3751 Households: 682

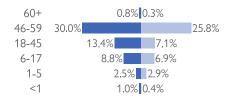
Reason for displacement: Conflict

Origin of largest IDP group: Central Equatoria, Lainya Origin of 2<sup>nd</sup> largest IDP group: Central Equatoria, Lainya



No. returnees: 714 Households: 130

Reason for displacement: Conflict Origin of largest retunee group: Central Equatoria, Lainya





Mobility (IDPs)

Date of arrival of first IDP group: 2016-09-11

Have the IDPs been displaced previously?

Three main reasons preventing the majority of IDPs from returning:

Lack of food, House damaged/destroyed, Lack of safety

Mobility (returnees)

Date of return of first returnee group: 2017-06-06 Date of return of last returnee group: 2018-10-16

Are there people displaced from this village / neighbourhood who have not returned yet?

Special needs

No. pregnant women:

37

No. breastfeeding mothers:

Date of arrival of last IDP group:

Total number of individuals with special needs: 684

Special needs include pregnant and breastfeeding women, separated, orphaned and unaccompanied children, persons with mental or physical disabilities, persons with chronic diseases or serious medical conditions and old people without caregivers.

**Protection** 

Main security provider in the village / neighbourhood: Military

Health

Most common concern: Malaria Main provider: NGO/INGO

Education

Type of facility: NA

Availability of learning supplies: NA Availability of teachers: NA



# Loka (ssid\_SS0103\_0006) Central Equatoria, Lainya



Distance from main water source

# >20 min walking

Water fit for human drinking

No

People feel safe collecting water

Yes



% collapsed or in danger of shelters\*

25-50%

Average occupants

5-6

Market access (NFIs)

No



Conditions of most latrines

# Unknown

# Not reported

Evidence of open defecation

Yes

Hygiene promotion campaign

No



Access to food

# Yes offsite

Frequency of food assistance

# Irregular

Market access (food)

Yes



Separate male / female latrines

# Unknown

# Not reported

Toilets / bathrooms lock from inside

## Unknown

# Not reported

Lighting around all toilets / bathrooms

Unknown

Not reported



Access to health facility

# Yes

Distance from health facility

Off-site (<3 km)

Exclusion from health services

None



Security provided at location

### Yes

Common conflict-related incidents

# Yes

Areas avoided by women / girls

No



Access to primary education

# No

Distance to nearest education facility

# Unknown

# Not reported

% children attending primary education

### Unknown

Not reported

\*The share of collapsed and in danger of collapse shelters in the figure above refers to IDP/returnee shelters only.

# **WASH**

Connections to functioning pipelines: No

Main water purification method: None

Main water source for cooking / washing: Hand Pumps
Main water source for drinking: Hand Pumps

No. functioning boreholes: 2 Non-functioning: 6

Complaints about drinking water quality: Ye

Main problem with water: Odor/smell

Type of toilet: Open defecation No. garbage disposal points:

Main garbage disposal method: No waste disposal Is solid waste a problem? Yes

# Shelter / NFIs

Main shelter type: Tukul

Shelter materials available in nature: Poles, Rope, Grass

Shelter mat. available from local market: Pole

Poles

Three most needed NFIs:

Emergency shelter kits, Kitchen sets, Mosquito nets

### Food

Groups struggling most with food access:

IDPs, Returnees, Host, community

Main source of food: Food assistance

Reason for lack of market access: N

# Central Equatoria, Lainya, Lainya

# Central Equatoria

# Bereka

IOM DISPLACEMENT TRACKING MATRIX SOUTH SUDAN

100%

Location SSID: ssid\_SS0103\_0001

Postcode: SS010303

Accessibility: Accessible by car

Community Leader: Yes Returnees 0%

Registration: Yes, paper-based

Who is being registered: IDPs, returnees and host community

No. IDPs: 4437 Households: 779

Reason for displacement: Conflict

Origin of largest IDP group: Central Equatoria, Lainya Origin of 2<sup>nd</sup> largest IDP group: Central Equatoria, Lainya



Female Male

No. returnees: 0 Households: 0

Reason for displacement: Conflict Origin of largest retunee group: Central Equatoria, Lainya

# Mobility (IDPs)

Date of arrival of first IDP group: 2016-07-10 Date of arrival of last IDP group: 2016-07-30

**IDPs** 

Have the IDPs been displaced previously?

163

Three main reasons preventing the majority of IDPs from returning:

House damaged/destroyed, Lack of safety, No livelihood

# Mobility (returnees)

Date of return of first returnee group: 2017-01-11 Date of return of last returnee group: 2018-06-05

Are there people displaced from this village / neighbourhood who have not returned yet?

Yes

# Special needs

No. pregnant women: 96 No. breastfeeding mothers: 71

Total number of individuals with special needs: 778

Special needs include pregnant and breastfeeding women, separated, orphaned and unaccompanied children, persons with mental or physical disabilities, persons with chronic diseases or serious medical conditions and old people without caregivers.

# **Protection**

Main security provider in the village / neighbourhood: Military

Health

Most common concern: Malaria Main provider: NGO/INGO

Education

Type of facility: NA

Availability of learning supplies: NA Availability of teachers: NA



# Bereka (ssid\_SS0103\_0001) Central Equatoria, Lainya



Distance from main water source

>20 min walking

Water fit for human drinking

No

People feel safe collecting water

Yes



% collapsed or in danger of shelters\*

Unknown Not reported

Average occupants

Unknown

Not reported

Market access (NFIs)

Unknown

Not reported



Conditions of most latrines

Unknown

Not reported

Evidence of open defecation

Yes

Hygiene promotion campaign

Yes



Access to food

Yes offsite

Frequency of food assistance

Irregular

Market access (food)

No



Separate male / female latrines

Unknown

Not reported

Toilets / bathrooms lock from inside

Unknown

Not reported

Lighting around all toilets / bathrooms

Unknown

Not reported



Access to health facility

Yes

Distance from health facility

Off-site (>3 km)

Exclusion from health services

None



Security provided at location

Yes

Common conflict-related incidents

Yes

Areas avoided by women / girls

No



Access to primary education

No

Distance to nearest education facility

Unknown

Not reported

% children attending primary education

Unknown

Not reported

\*The share of collapsed and in danger of collapse shelters in the figure above refers to IDP/returnee shelters only.

# **WASH**

Connections to functioning pipelines: No Main water purification method: None

Main water source for cooking / washing: Unprotected well

Main water source for drinking: Unprotected well

No. functioning boreholes: 3 Non-functioning: 6

Complaints about drinking water quality: Yes

Main problem with water: Too far

Type of toilet: Open defecation No. garbage disposal points:

Main garbage disposal method: No waste disposal Is solid waste a problem? Yes

Shelter / NFIs

Main shelter type: Tukul

Shelter materials available in nature: Poles, Bamboo, Rope, Grass

Shelter mat. available from local market: None

Three most needed NFIs:

Kitchen sets, Bedding sets, Child Clothing

Food

Groups struggling most with food access:

IDPs, Returnees, Host, community

Main source of food: Food assistance

Reason for lack of market access: Far from the village/neighbourhood

# Central Equatoria, Lainya, Lainya

# IOM DISPLACEMENT TRACKING MATRIX SOUTH SUDAN

50,6%

49.4%

2016-07-15

# Central Equatoria

# Lainya

Location SSID: ssid\_SS0103\_0003

Postcode: SS010303

Accessibility: Accessible by car

Community Leader: Yes

Registration: Yes, paper-based

Who is being registered: IDPs, returnees and host community

No. IDPs: 2573 Households: 452

Reason for displacement: Conflict

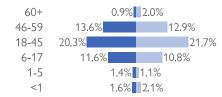
Origin of largest IDP group: Central Equatoria, Lainya Origin of 2<sup>nd</sup> largest IDP group: Central Equatoria, Lainya



Female Male

# No. returnees: 2509 Households: 623

Reason for displacement: Conflict Origin of largest retunee group: Central Equatoria, Lainya



Female Male

# Mobility (IDPs)

Date of arrival of first IDP group: 2016-06-10 Date of arrival of last IDP group:

Have the IDPs been displaced previously?

Three main reasons preventing the majority of IDPs from returning:

Accessibility, House damaged/destroyed, Lack of safety

# Mobility (returnees)

Date of return of first returnee group: 2017-01-03 Date of return of last returnee group: 2018-11-13

**IDPs** 

Returnees

Are there people displaced from this village / neighbourhood who have not returned yet?

Yes

# Special needs

No. pregnant women: 64 No. breastfeeding mothers: 118

Total number of individuals with special needs: 468

Special needs include pregnant and breastfeeding women, separated, orphaned and unaccompanied children, persons with mental or physical disabilities, persons with chronic diseases or serious medical conditions and old people without caregivers.

### **Protection**

Main security provider in the village / neighbourhood: Military

### Health

Most common concern: Malaria Main provider: NGO/INGO

### **Education**

Type of facility: Formal Primary Education

Availability of learning supplies: No Availability of teachers: Other



# Lainya (ssid\_SS0103\_0003) Central Equatoria, Lainya



Distance from main water source

>20 min walking

Water fit for human drinking

No

People feel safe collecting water

Yes



% collapsed or in danger of shelters\*

Unknown Not reported

Average occupants

Unknown

Not reported

Market access (NFIs)

Unknown

Not reported



Conditions of most latrines

Unknown

Not reported

Evidence of open defecation

Yes

Hygiene promotion campaign

Access to food

No

Yes offsite

Unknown

Not reported

Yes

Frequency of food assistance

Market access (food)



Access to health facility

Yes

Separate male / female latrines

Unknown

Not reported

Toilets / bathrooms lock from inside

Unknown

Not reported

Unknown

Not reported

Lighting around all toilets / bathrooms

Distance from health facility

On-site (<3 km)

Exclusion from health services

None



Security provided at location

Yes

Common conflict-related incidents

Unknown

Not reported

Areas avoided by women / girls

Yes



Access to primary education

Yes

Distance to nearest education facility

<1 km

% children attending primary education

**51-75**%

\*The share of collapsed and in danger of collapse shelters in the figure above refers to IDP/returnee shelters only.

# **WASH**

Connections to functioning pipelines: No

Main water purification method: None

Main water source for cooking / washing: Hand Pumps
Main water source for drinking: Hand Pumps

No. functioning boreholes: 11 Non-functioning: 12

Complaints about drinking water quality: Yes

Main problem with water: Odor/smell

Type of toilet: Open defecation No. garbage disposal points:

Main garbage disposal method: No waste disposal Is solid waste a problem? Yes

# Shelter / NFIs

Main shelter type: Tukul

Shelter materials available in nature: Poles, Rope, Grass

Shelter mat. available from local market: None

Three most needed NFIs:

Emergency shelter kits, Kitchen sets, Mosquito nets

Food

Groups struggling most with food access: IDP

bood access: IDPs, Returnees, Host, community

Main source of food: Cultivation/Sale of livestock

Reason for lack of market access: NA

94

# Central Equatoria, Lainya, Lainya



# Logwili



Location SSID: ssid\_SS0103\_0005

Postcode: SS010303 **IDPs** 0%

Accessibility: Accessible by car

Community Leader: Yes 100% Returnees

Registration: Yes, paper-based

Who is being registered: IDPs and returnees

No. IDPs: 0 Households: 0

Reason for displacement: Conflict

Origin of largest IDP group: Central Equatoria, Lainya Origin of 2<sup>nd</sup> largest IDP group: Central Equatoria, Lainya

# Mobility (IDPs)

Date of arrival of first IDP group: 2016-07-10 Date of arrival of last IDP group: 2016-07-15

Have the IDPs been displaced previously?

Three main reasons preventing the majority of IDPs from returning:

Accessibility, House damaged/destroyed, Lack of safety

# Mobility (returnees)

Date of return of first returnee group: 2017-01-03 Date of return of last returnee group: 2018-11-13

Are there people displaced from this village / neighbourhood who have not returned yet? Yes

# Special needs

No. pregnant women: 83 No. breastfeeding mothers:

Total number of individuals with special needs: 549

Special needs include pregnant and breastfeeding women, separated, orphaned and unaccompanied children, persons with mental or physical disabilities, persons with chronic diseases or serious medical conditions and old people without caregivers.

### **Protection**

Main security provider in the village / neighbourhood: Military

### Health

Most common concern: Malaria Main provider: NGO/INGO

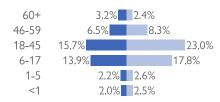
### Education

Type of facility: Formal Primary Education

Availability of learning supplies: No Availability of teachers: Yes

# No. returnees: 1786 Households: 314

Reason for displacement: Conflict Origin of largest retunee group: Central Equatoria, Lainya







# Logwili (ssid SS0103 0005) Central Equatoria, Lainya



Distance from main water source

>20 min walking

Water fit for human drinking

No

People feel safe collecting water

Yes



% collapsed or in danger of shelters\*

25-50%

Average occupants

1-4

Market access (NFIs)

No



Conditions of most latrines

Unknown

Not reported

Evidence of open defecation

Yes

Hygiene promotion campaign

Yes



Access to food

Yes onsite

Frequency of food assistance

Irregular

Market access (food)

Yes



Separate male / female latrines

Unknown

Not reported

Toilets / bathrooms lock from inside

Unknown

Not reported

Lighting around all toilets / bathrooms

Unknown

Not reported



Access to health facility

Yes

Distance from health facility

On-site (<3 km)

Exclusion from health services

None

Shelter / NFIs

Main shelter type:

Three most needed NFIs:

Main source of food:



Security provided at location

Yes

Common conflict-related incidents

Yes

Areas avoided by women / girls

No



Access to primary education

Yes

Distance to nearest education facility

1-2 km

% children attending primary education

25-50%

Poles, Rope, Grass

Poles, Rope, Grass

\*The share of collapsed and in danger of collapse shelters in the figure above refers to IDP/returnee shelters only.

# **WASH**

Connections to functioning pipelines: No

Main water purification method: None

Main water source for cooking / washing: Hand Pumps Main water source for drinking: Hand Pumps

No. functioning boreholes:

Complaints about drinking water quality:

Main problem with water: Odor/smell

Type of toilet: Open defecation No. garbage disposal points:

Main garbage disposal method: Unknown Is solid waste a problem? Yes

Non-functioning: 3

Food

Groups struggling most with food access:

Shelter materials available in nature:

Shelter mat. available from local market:

Kitchen sets, Bedding sets, Child Clothing

Food assistance

Tukul

Reason for lack of market access:

IDPs, Returnees, Host, community

# Central Equatoria, Lainya, Lainya

# SOUTH SUDAN

2016-07-30



# Loka round

Location SSID: ssid\_SS0103\_0007

Postcode: SS010303

Accessibility: Accessible by car

Community Leader: Yes

Registration: Yes, paper-based

Who is being registered: IDPs, returnees and host community

58,6% **IDPs** 41.4% Returnees

No. IDPs: 2964 Households: 520

Reason for displacement: Conflict

Origin of largest IDP group: Central Equatoria, Lainya Origin of 2<sup>nd</sup> largest IDP group: Central Equatoria, Lainya



# Mobility (IDPs)

Date of arrival of first IDP group: 2016-07-18

Have the IDPs been displaced previously?

Three main reasons preventing the majority of IDPs from returning:

Lack of food, House damaged/destroyed, Lack of safety

# Mobility (returnees)

Date of return of first returnee group: 2017-01-06

Date of return of last returnee group: 2018-11-13

Are there people displaced from this village / neighbourhood who have not returned yet?

# Special needs

No. pregnant women:

83

No. breastfeeding mothers: 211

Date of arrival of last IDP group:

Total number of individuals with special needs: 611

Special needs include pregnant and breastfeeding women, separated, orphaned and unaccompanied children, persons with mental or physical disabilities, persons with chronic diseases or serious medical conditions and old people without caregivers.

# **Protection**

Main security provider in the village / neighbourhood: Community Leaders

### Health

Main provider: NGO/INGO Most common concern: Malaria

# Education

Type of facility: Formal Primary Education

Availability of learning supplies: No Availability of teachers: Yes

# No. returnees: 2094 Households: 368

Reason for displacement: Conflict Origin of largest retunee group: Central Equatoria, Lainya







# Loka round (ssid\_SS0103\_0007) Central Equatoria, Lainya



Distance from main water source

# >20 min walking

Water fit for human drinking

No

People feel safe collecting water

Yes



% collapsed or in danger of shelters\*

# Unknown Not reported

Average occupants

# Unknown

Not reported

Market access (NFIs)

No



Conditions of most latrines

# Unknown

Not reported

Evidence of open defecation

Yes

Hygiene promotion campaign

Access to food

No

Yes offsite

Irregular

Yes

Frequency of food assistance

Market access (food)



Separate male / female latrines

Unknown

Not reported

Toilets / bathrooms lock from inside

Unknown

Not reported

Unknown

Not reported

Lighting around all toilets / bathrooms

Access to health facility

# Yes

Distance from health facility

On-site (<3 km)

Exclusion from health services

None



Security provided at location

### Yes

Common conflict-related incidents

# Yes

Areas avoided by women / girls

No



Access to primary education

### Yes

Distance to nearest education facility

<1 km

% children attending primary education

25-50%

\*The share of collapsed and in danger of collapse shelters in the figure above refers to IDP/returnee shelters only.

# **WASH**

Connections to functioning pipelines: No

Main water purification method: None

Main water source for cooking / washing: Hand Pumps
Main water source for drinking: Hand Pumps

No. functioning boreholes: 6 Non-functioning: 1

Complaints about drinking water quality: Yes

Main problem with water: Suspended Solids

Type of toilet: Open defecation No. garbage disposal points:

Main garbage disposal method: No waste disposal Is solid waste a problem? Yes

# Shelter / NFIs

Main shelter type: Tukul

Shelter materials available in nature: Poles, Rope, Grass

Shelter mat, available from local market: Poles

Three most needed NFIs:

Kitchen sets, Hygiene kits, Child Clothing

### Food

Groups struggling most with food access:

Reason for lack of market access:

IDPs, Returnees, Host, community

Main source of food: Food assistance

98

# Central Equatoria, Lainya, Lainya

# IOM DISPLACEMENT TRACKING MATRIX SOUTH SUDAN

2016-07-16



# Lukurubang

Location SSID: ssid\_SS0103\_0008

Postcode: SS010303

Accessibility: Accessible by car

Community Leader: Yes

Registration: Yes, paper-based

Who is being registered: IDPs, returnees and host community

Date of arrival of first IDP group:

Have the IDPs been displaced previously?

Accessibility, Lack of food, Lack of safety

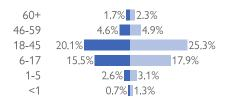


Date of arrival of last IDP group:

No. IDPs: 3824 Households: 671

Reason for displacement: Conflict

Origin of largest IDP group: Central Equatoria, Lainya Origin of 2<sup>nd</sup> largest IDP group: Central Equatoria, Lainya



Female Male Mobility (returnees)

Mobility (IDPs)

Date of return of first returnee group: 2017-01-05 Date of return of last returnee group: 2018-11-11

Three main reasons preventing the majority of IDPs from returning:

Are there people displaced from this village / neighbourhood who have not returned yet?

Yes

2016-07-10

Special needs

No. pregnant women: 79 No. breastfeeding mothers: 116

Total number of individuals with special needs: 548

Special needs include pregnant and breastfeeding women, separated, orphaned and unaccompanied children, persons with mental or physical disabilities, persons with chronic diseases or serious medical conditions and old people without caregivers.

**Protection** 

Main security provider in the village / neighbourhood: Community Leaders

Health

Most common concern: Malaria Main provider: NGO/INGO

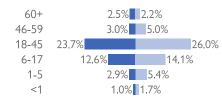
Education

Type of facility: Formal Primary Education

Availability of learning supplies: Other, Specify Availability of teachers: Other

# No. returnees: 3854 Households: 677

Reason for displacement: Conflict Origin of largest retunee group: Central Equatoria, Lainya







# Lukurubang (ssid\_SS0103\_0008) Central Equatoria, Lainya



Distance from main water source

# >20 min walking

Water fit for human drinking

No

People feel safe collecting water

Yes



% collapsed or in danger of shelters\*

10-25%

Average occupants

1-4

Market access (NFIs)

No



Conditions of most latrines

# Unknown

# Not reported

Evidence of open defecation

Yes

Hygiene promotion campaign

No



Access to food

# Yes offsite

Frequency of food assistance

# Irregular

Market access (food)

Yes



Separate male / female latrines

# Unknown

# Not reported

Toilets / bathrooms lock from inside

## Unknown

# Not reported

Lighting around all toilets / bathrooms

# Unknown

Not reported



Access to health facility

# Yes

Distance from health facility

# Off-site (>3 km)

Exclusion from health services

None



Security provided at location

### Yes

Common conflict-related incidents

# No

Areas avoided by women / girls

Yes



Access to primary education

# Yes

Distance to nearest education facility

<1 km

% children attending primary education

25-50%

\*The share of collapsed and in danger of collapse shelters in the figure above refers to IDP/returnee shelters only.

# **WASH**

Connections to functioning pipelines: No

Main water purification method: None

Main water source for cooking / washing: Surface water
Main water source for drinking: Hand Pumps

No. functioning boreholes: 7 Non-functioning: 8

Complaints about drinking water quality: Yes

Main problem with water: Odor/smell

Type of toilet: Open defecation No. garbage disposal points:

Main garbage disposal method: No waste disposal Is solid waste a problem? Yes

# Shelter / NFIs

Main shelter type: Tukul

Shelter materials available in nature: Poles, Rope, Grass

Shelter mat. available from local market: None

Three most needed NFIs:

Emergency shelter kits, Kitchen sets, Bedding sets

### Food

Groups struggling most with food access:

IDPs, Returnees, Host, community

Main source of food: Food assistance

Reason for lack of market access:

# Central Equatoria, Morobo, Gulumbi

# Central Equatoria

# **I**gerima

SOUTH SUDAN

2017-05-03

Location SSID: ssid SS0104 0001

Postcode: SS010401

Accessibility: Accessible by car

Community Leader: Yes

Registration: Yes, biometric

Who is being registered: IDPs, returnees and host community

Date of arrival of first IDP group:

Have the IDPs been displaced previously?

48,2% **IDPs** 51.8% Returnees

Date of arrival of last IDP group:

No. IDPs: 1157 Households: 231

Reason for displacement: Conflict

Origin of largest IDP group: Central Equatoria, Morobo Origin of 2<sup>nd</sup> largest IDP group: NA. NA





Mobility (IDPs)

House damaged/destroyed, Lack of safety, Basic infrastructures damaged/flooded

Three main reasons preventing the majority of IDPs from returning:

2016-09-07

Mobility (returnees)

Date of return of first returnee group: 2017-10-21 Date of return of last returnee group: 2018-11-02

Are there people displaced from this village / neighbourhood who have not returned yet? Yes

Special needs

No. pregnant women: 219 No. breastfeeding mothers: 312

Total number of individuals with special needs: 543

Special needs include pregnant and breastfeeding women, separated, orphaned and unaccompanied children, persons with mental or physical disabilities, persons with chronic diseases or serious medical conditions and old people without caregivers.

**Protection** 

Main security provider in the village / neighbourhood: Military

Health

Most common concern: Malaria Main provider: NA

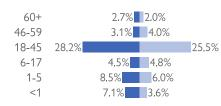
Education

Temporary Learning Spaces Type of facility:

Availability of learning supplies: No Availability of teachers: Yes

# No. returnees: 1241 Households: 248

Reason for displacement: Conflict Origin of largest retunee group: Uganda







# Igerima (ssid\_SS0104\_0001) Central Equatoria, Morobo



Distance from main water source

# <20 min walking

Water fit for human drinking

Yes

People feel safe collecting water

Yes



% collapsed or in danger of shelters\*

25-50%

Average occupants

1-4

Market access (NFIs)

No



Conditions of most latrines

# Good / Hygienic

Evidence of open defecation

No

Hygiene promotion campaign

No



Access to food

# No

Frequency of food assistance

# Unknown Not reported

Market access (food)

t access (100d)

Yes



Separate male / female latrines

# No

Toilets / bathrooms lock from inside

# Yes

Lighting around all toilets / bathrooms

Yes



Access to health facility

# No

Distance from health facility

# Unknown Not reported

Exclusion from health services

Unknown

Not reported



Security provided at location

### Yes

Common conflict-related incidents

# Yes

Areas avoided by women / girls

No



Access to primary education

# Yes

Distance to nearest education facility

<1 km

% children attending primary education

25-50%

\*The share of collapsed and in danger of collapse shelters in the figure above refers to IDP/returnee shelters only.

# **WASH**

Connections to functioning pipelines: No

Main water purification method: None

Main water source for cooking / washing: Hand Pumps
Main water source for drinking: Hand Pumps

No. functioning boreholes: 2 Non-functioning: 3

Complaints about drinking water quality: Yes

Main problem with water: Insufficient amount

Type of toilet: Latrines No. garbage disposal points: NA

Main garbage disposal method: Garbage pit Is solid waste a problem? No

# Shelter / NFIs

Main shelter type: Tukul

Shelter materials available in nature: Poles, Rope, Grass

Shelter mat. available from local market: Poles, Rope

Three most needed NFIs:

Emergency shelter kits, Bedding sets, Mosquito nets

### Food

Groups struggling most with food access: NA

Main source of food: Cultivation/Sale of livestock

Reason for lack of market access: NA

# Central Equatoria, Morobo, Gulumbi

# Central Equatoria

# Okaba



Location SSID: ssid SS0104 0004

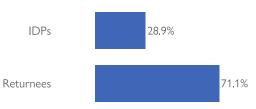
Postcode: SS010401

Accessibility: Accessible by car

Community Leader: Yes

Registration: Yes, biometric

Who is being registered: IDPs, returnees and host community



No. IDPs: 664 Households: 133

Reason for displacement: Conflict

Origin of largest IDP group: Central Equatoria, Morobo Origin of 2<sup>nd</sup> largest IDP group:

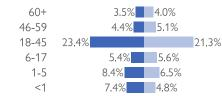
NA. NA



Female Male

# No. returnees: 1635 Households: 327

Reason for displacement: Conflict Origin of largest retunee group: Uganda





# Mobility (IDPs)

Date of arrival of first IDP group: Date of arrival of last IDP group: 2018-09-07 2016-10-18

Have the IDPs been displaced previously?

Three main reasons preventing the majority of IDPs from returning:

Accessibility, House damaged/destroyed, Basic infrastructures damaged/flooded

# Mobility (returnees)

Date of return of first returnee group: 2017-11-17 Date of return of last returnee group: 2018-10-29

Are there people displaced from this village / neighbourhood who have not returned yet? Yes

# Special needs

No. pregnant women: 43 No. breastfeeding mothers: 39

Total number of individuals with special needs: 96

Special needs include pregnant and breastfeeding women, separated, orphaned and unaccompanied children, persons with mental or physical disabilities, persons with chronic diseases or serious medical conditions and old people without caregivers.

### **Protection**

Main security provider in the village / neighbourhood: Military

# Health

Most common concern: Malaria Main provider: NA

### Education

Temporary Learning Spaces Type of facility:

Availability of learning supplies: Yes Availability of teachers: Yes



# Okaba (ssid\_SS0104\_0004) Central Equatoria, Morobo



Distance from main water source

# <20 min walking

Water fit for human drinking

Yes

People feel safe collecting water

Yes



% collapsed or in danger of shelters\*

10-25%

Average occupants

1-4

Market access (NFIs)

No



Conditions of most latrines

# Not so good

Evidence of open defecation

No

Hygiene promotion campaign

Yes



Access to food

# Yes offsite

Frequency of food assistance

# Unknown

# Not reported

Market access (food)

Yes



Separate male / female latrines

### No

Toilets / bathrooms lock from inside

### Yes

Lighting around all toilets / bathrooms

Yes



Access to health facility

# No

Distance from health facility

# Unknown Not reported

Exclusion from health services

Unknown

Not reported



Security provided at location

### Yes

Common conflict-related incidents

# Yes

Areas avoided by women / girls

Yes



Access to primary education

### Yes

Distance to nearest education facility

<1 km

% children attending primary education

IDPs, Returnees

25-50%

\*The share of collapsed and in danger of collapse shelters in the figure above refers to IDP/returnee shelters only.

# **WASH**

Connections to functioning pipelines: No

Main water purification method: Boiling

Main water source for cooking / washing: Hand Pumps
Main water source for drinking: Hand Pumps

No. functioning boreholes: 2 Non-functioning: 5

Complaints about drinking water quality: Yes

Main problem with water: Insufficient amount

Type of toilet: Latrines No. garbage disposal points: NA

Main garbage disposal method: Garbage pit Is solid waste a problem? No

# Shelter / NFIs

Main shelter type: Tukul

Shelter materials available in nature: Poles, Rope, Grass Shelter mat. available from local market: Poles, Rope, Grass

Three most needed NFIs:

Emergency shelter kits, Kitchen sets, Hygiene kits

### Food

Groups struggling most with food access:

Main source of food: Cultivation/Sale of livestock

Reason for lack of market access: NA

# Central Equatoria, Morobo, Kimba

# Central Equatoria

# Kanya

SOUTH SUDAN

Location SSID: ssid SS0104 0002

Postcode: SS010402

Accessibility: Accessible by car

Community Leader: Yes

Registration: Yes, biometric

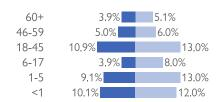
Who is being registered: IDPs, returnees and host community

**IDPs** 24,8% 75.2% Returnees

No. IDPs: 685 Households: 137

Reason for displacement: Conflict

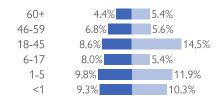
Origin of largest IDP group: Central Equatoria, Morobo Origin of 2<sup>nd</sup> largest IDP group: Central Equatoria, Morobo



Female Male

No. returnees: 2080 Households: 432

Reason for displacement: Conflict Origin of largest retunee group: Central Equatoria, Morobo



Female Male

# Mobility (IDPs)

Date of arrival of first IDP group: Date of arrival of last IDP group: 2018-07-03 2018-11-09

Have the IDPs been displaced previously?

Three main reasons preventing the majority of IDPs from returning: House damaged/destroyed, Basic infrastructures damaged/flooded

# Mobility (returnees)

Date of return of first returnee group: 2017-09-17 Date of return of last returnee group: 2018-11-08

Are there people displaced from this village / neighbourhood who have not returned yet? Yes

# Special needs

No. pregnant women: 267 No. breastfeeding mothers: 1157

Total number of individuals with special needs: 1435

Special needs include pregnant and breastfeeding women, separated, orphaned and unaccompanied children, persons with mental or physical disabilities, persons with chronic diseases or serious medical conditions and old people without caregivers.

# **Protection**

Main security provider in the village / neighbourhood: Military

### Health

Most common concern: Malaria Main provider: Government

# Education

Type of facility: NA

Availability of learning supplies: NA Availability of teachers: NA



# Kanya (ssid\_SS0104\_0002) Central Equatoria, Morobo



Distance from main water source

# <20 min walking

Water fit for human drinking

No

People feel safe collecting water

Yes



% collapsed or in danger of shelters\*

25-50%

Average occupants

1-4

Market access (NFIs)

No



Conditions of most latrines

# Good / Hygienic

Evidence of open defecation

No

Hygiene promotion campaign

Yes



Access to food

# Yes offsite

Frequency of food assistance

# Unknown

Not reported

Market access (food)

Yes



Separate male / female latrines

### No

Toilets / bathrooms lock from inside

# Yes

Lighting around all toilets / bathrooms

Yes



Access to health facility

# Yes

Distance from health facility

# Off-site (<3 km)

Exclusion from health services

None



Security provided at location

### Yes

Common conflict-related incidents

# Yes

Areas avoided by women / girls

Yes



Access to primary education

# No

Distance to nearest education facility

# Unknown

Not reported

% children attending primary education

Unknown

Not reported

\*The share of collapsed and in danger of collapse shelters in the figure above refers to IDP/returnee shelters only.

# **WASH**

Connections to functioning pipelines: No

Main water purification method: Filtering

Main water source for cooking / washing: Hand Pumps
Main water source for drinking: Hand Pumps

No. functioning boreholes: 1 Non-functioning: 6

Complaints about drinking water quality: Ye

Main problem with water: Odor/smell

Type of toilet: Latrines No. garbage disposal points: 492

Main garbage disposal method: Garbage pit Is solid waste a problem? Yes

# Shelter / NFIs

Main shelter type: Tukul

Shelter materials available in nature: Grass, None

Shelter mat. available from local market: None

Three most needed NFIs:

Emergency shelter kits, Kitchen sets, Mosquito nets

### Food

Groups struggling most with food access:

IDPs, Returnees

Main source of food: Bought with cash from market

Reason for lack of market access: NA

## Central Equatoria, Morobo, Kimba



# Kaya Two



Location SSID: ssid\_SS0104\_0003

Postcode: SS010402 IDPs 0%

Accessibility: Accessible by car

Community Leader: Yes Returnees 100%

Registration: Yes, paper-based

Who is being registered: IDPs, returnees and host community

No. IDPs: 0 Households: 0

Reason for displacement: NA

Origin of largest IDP group:

NA, NA

Origin of 2<sup>nd</sup> largest IDP group:

NA. NA

#### Mobility (IDPs)

Date of arrival of first IDP group: NA Date of arrival of last IDP group: NA

Have the IDPs been displaced previously?

Three main reasons preventing the majority of IDPs from returning:

NA

#### **Mobility (returnees)**

Date of return of first returnee group: 2017-10-17 Date of return of last returnee group: 2018-06-13

Are there people displaced from this village / neighbourhood who have not returned yet?

Yes

Special needs

No. pregnant women: 4 No. breastfeeding mothers: 12

Total number of individuals with special needs: 27

Special needs include pregnant and breastfeeding women, separated, orphaned and unaccompanied children, persons with mental or physical disabilities, persons with chronic diseases or serious medical conditions and old people without caregivers.

**Protection** 

Main security provider in the village / neighbourhood: Local Authorities

Health

Most common concern: Malaria Main provider: Government

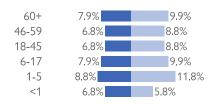
Education

Type of facility: Temporary Learning Spaces

Availability of learning supplies: No Availability of teachers: Yes

# No. returnees: 365 Households: 73

Reason for displacement: Conflict Origin of largest retunee group: Central Equatoria, Morobo







## Kaya Two (ssid\_SS0104\_0003) Central Equatoria, Morobo



Distance from main water source

#### <20 min walking

Water fit for human drinking

No

People feel safe collecting water

No



% collapsed or in danger of shelters\*

#### Unknown Not reported

Average occupants

## Unknown

Not reported

Market access (NFIs)

Yes



Conditions of most latrines

#### Unknown

#### Not reported

Evidence of open defecation

Yes

Hygiene promotion campaign

Yes



Access to food

#### No

Frequency of food assistance

#### Unknown

#### Not reported

Market access (food)

Yes



Separate male / female latrines

#### Unknown

#### Not reported

Toilets / bathrooms lock from inside

#### Unknown

#### Not reported

Lighting around all toilets / bathrooms

Unknown

Not reported



Access to health facility

#### Yes

Distance from health facility

#### On-site (<3 km)

Exclusion from health services

None

Shelter / NFIs

Main shelter type:

Three most needed NFIs:



Security provided at location

#### Yes

Common conflict-related incidents

No

Areas avoided by women / girls

No



Access to primary education

#### Yes

Distance to nearest education facility

<1 km

% children attending primary education

25-50%

Poles, Grass

NA

Poles, Bamboo, Rope

\*The share of collapsed and in danger of collapse shelters in the figure above refers to IDP/returnee shelters only.

#### **WASH**

Connections to functioning pipelines: No

Main water purification method: Boiling

Main water source for cooking / washing: Hand Pumps Main water source for drinking: Hand Pumps

No. functioning boreholes:

Complaints about drinking water quality:

Main problem with water: Odor/smell

Type of toilet: Open defecation No. garbage disposal points:

Main garbage disposal method: Burning Non-functioning: 5

Is solid waste a problem? Yes

Food

Groups struggling most with food access:

Bought with cash from market Main source of food:

Emergency shelter kits, Kitchen sets, Mosquito nets

Tukul

Reason for lack of market access: NA

Shelter materials available in nature:

Shelter mat. available from local market:

## Central Equatoria, Terekeka, Gemeiza



# **Ajut**



Location SSID: ssid\_SS0105\_0001

Postcode: SS010501 IDPs 0%

Accessibility: Accessible by car

Community Leader: Yes Returnees 100%

Registration: Yes, paper-based

Who is being registered: Returnees only

No. IDPs: 0 Households: 0

Reason for displacement: Conflict

Origin of largest IDP group: Central Equatoria, Terekeka Origin of 2<sup>nd</sup> largest IDP group: Central Equatoria, Terekeka

#### Mobility (IDPs)

Date of arrival of first IDP group: NA Date of arrival of last IDP group: NA

Have the IDPs been displaced previously?

No

Three main reasons preventing the majority of IDPs from returning:

Accessibility

#### **Mobility (returnees)**

Date of return of first returnee group: 2017-08-07 Date of return of last returnee group: NA

Are there people displaced from this village / neighbourhood who have not returned yet?

Yes

Special needs

No. pregnant women: 30 No. breastfeeding mothers: 25

Total number of individuals with special needs: 115

Special needs include pregnant and breastfeeding women, separated, orphaned and unaccompanied children, persons with mental or physical disabilities, persons with chronic diseases or serious medical conditions and old people without caregivers.

**Protection** 

Main security provider in the village / neighbourhood: Local Authorities

Health

Most common concern: Malaria Main provider: NGO/INGO

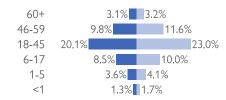
**Education** 

Type of facility: Formal Primary Education

Availability of learning supplies: Yes Availability of teachers: No

# No. returnees: 777 Households: 130

Reason for displacement: Conflict Origin of largest retunee group: Central Equatoria, Terekeka







## Ajut (ssid\_SS0105\_0001) Central Equatoria, Terekeka



Distance from main water source

#### <20 min walking

Water fit for human drinking

Yes

People feel safe collecting water

Yes



% collapsed or in danger of shelters\*

25-50%

Average occupants

5-6

Market access (NFIs)

Yes



Conditions of most latrines

#### Unknown

#### Not reported

Evidence of open defecation

No

Hygiene promotion campaign

No



Access to food

#### Yes offsite

Frequency of food assistance

### Unknown

Not reported

Market access (food)

Yes



Separate male / female latrines

#### Unknown

#### Not reported

Toilets / bathrooms lock from inside

#### Unknown

#### Not reported

Lighting around all toilets / bathrooms

Unknown

Not reported



Access to health facility

#### Yes

Distance from health facility

On-site (<3 km)

Exclusion from health services

None



Security provided at location

#### Yes

Common conflict-related incidents

No

Areas avoided by women / girls

No



Access to primary education

#### Yes

Distance to nearest education facility

3-5 km

% children attending primary education

25-50%

\*The share of collapsed and in danger of collapse shelters in the figure above refers to IDP/returnee shelters only.

#### **WASH**

Connections to functioning pipelines: No

Main water purification method: Boiling

Main water source for cooking / washing: Hand Pumps
Main water source for drinking: Hand Pumps

No. functioning boreholes: 2 Non-functioning: 1

Complaints about drinking water quality: Yes

Main problem with water: Too far

Type of toilet: Open defecation No. garbage disposal points:

Main garbage disposal method: Burning

Is solid waste a problem? No

#### Shelter / NFIs

Main shelter type: Tukul

Shelter materials available in nature: Poles, Bamboo, Rope Shelter mat. available from local market: Poles, Bamboo, Rope

Three most needed NFIs:

Emergency shelter kits, Kitchen sets, Bedding sets

#### Food

Groups struggling most with food access:

Returnees, Host, community

Main source of food: Host Community Donation

## Central Equatoria, Terekeka, Gemeiza

# Central Equatoria

## Bambaari



Location SSID: ssid\_SS0105\_0002

Postcode: SS010501 IDPs 0%

Accessibility: Accessible by car

Community Leader: Yes Returnees 100%

Registration: Yes, paper-based

Who is being registered: Returnees only

No. IDPs: 0 Households: 0

Reason for displacement: NA

Origin of largest IDP group:

NA, NA

Origin of 2<sup>nd</sup> largest IDP group:

NA, NA

#### Mobility (IDPs)

Date of arrival of first IDP group: NA Date of arrival of last IDP group: NA

Have the IDPs been displaced previously?

No

Three main reasons preventing the majority of IDPs from returning:

Accessibility, Lack of food, Lack of safety

#### Mobility (returnees)

Date of return of first returnee group: 2017-07-12 Date of return of last returnee group: 2018-03-22

Are there people displaced from this village / neighbourhood who have not returned yet?

Yes

Special needs

No. pregnant women: 30 No. breastfeeding mothers: 16

Total number of individuals with special needs: 97

Special needs include pregnant and breastfeeding women, separated, orphaned and unaccompanied children, persons with mental or physical disabilities, persons with chronic diseases or serious medical conditions and old people without caregivers.

**Protection** 

Main security provider in the village / neighbourhood: Local Authorities

Health

Most common concern: Malaria Main provider: NGO/INGO

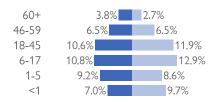
Education

Type of facility: Formal Primary Education

Availability of learning supplies: No Availability of teachers: Yes

# No. returnees: 928 Households: 154

Reason for displacement: Conflict Origin of largest retunee group: Central Equatoria, Terekeka







## Bambaari (ssid\_SS0105\_0002) Central Equatoria, Terekeka



Distance from main water source

#### >20 min walking

Water fit for human drinking

Yes

People feel safe collecting water

Yes



% collapsed or in danger of shelters\*

# Unknown Not reported

Average occupants

Unknown

Not reported

Market access (NFIs)

No



Conditions of most latrines

#### Unknown

Not reported

Evidence of open defecation

Yes

Hygiene promotion campaign

Access to food

No

Yes onsite

Unknown

Not reported

No

Frequency of food assistance

Market access (food)



Access to health facility

#### Yes

Separate male / female latrines

Unknown

Not reported

Toilets / bathrooms lock from inside

Unknown

Not reported

Unknown

Not reported

Lighting around all toilets / bathrooms

Distance from health facility

On-site (>3 km)

Exclusion from health services

None



Security provided at location

#### Yes

Common conflict-related incidents

No

Areas avoided by women / girls

Yes



Access to primary education

#### Yes

Distance to nearest education facility

1-2 km

% children attending primary education

<25%

\*The share of collapsed and in danger of collapse shelters in the figure above refers to IDP/returnee shelters only.

#### **WASH**

Connections to functioning pipelines: No

Main water purification method: Tablets

Main water source for cooking / washing: Hand Pumps
Main water source for drinking: Hand Pumps

No. functioning boreholes: 2 Non-functioning: 0

Complaints about drinking water quality: Yes

Main problem with water: Too far

Type of toilet: Open defecation No. garbage disposal points: (

Main garbage disposal method: Burning Is solid waste a problem? Yes

#### Shelter / NFIs

Main shelter type: Tukul

Shelter materials available in nature: Poles, Bamboo, Rope, Grass Shelter mat. available from local market: Poles, Bamboo, Rope, Grass

Three most needed NFIs:

Emergency shelter kits, Kitchen sets, Mosquito nets

#### Food

Groups struggling most with food access:

Returnees, Host, community

Main source of food: Host Community Donation Reason for lack of market access: Due to Conflict

## Central Equatoria, Terekeka, Gemeiza

# Central Equatoria

## Yabisk



Location SSID: ssid\_SS0105\_0025

Postcode: SS010501 IDPs 0%

Accessibility: Accessible by other means of transport

Community Leader: Yes Returnees 100%

Registration: Yes, paper-based

Who is being registered: Returnees only

## No. IDPs: 0 Households: 0

Reason for displacement: Conflict

Origin of largest IDP group: Central Equatoria, Terekeka Origin of 2<sup>nd</sup> largest IDP group: Central Equatoria, Terekeka

#### Mobility (IDPs)

Date of arrival of first IDP group: NA Date of arrival of last IDP group: NA

Have the IDPs been displaced previously?

No

Three main reasons preventing the majority of IDPs from returning:

Nothing

#### **Mobility (returnees)**

Date of return of first returnee group: 2017-08-09 Date of return of last returnee group: NA

Are there people displaced from this village / neighbourhood who have not returned yet? Yes

#### Special needs

No. pregnant women: 29 No. breastfeeding mothers: 15

Total number of individuals with special needs: 77

Special needs include pregnant and breastfeeding women, separated, orphaned and unaccompanied children, persons with mental or physical disabilities, persons with chronic diseases or serious medical conditions and old people without caregivers.

#### **Protection**

Main security provider in the village / neighbourhood: Local Authorities

#### Health

Most common concern: Malaria Main provider: NGO/INGO

#### **Education**

Type of facility: Formal Primary Education

Availability of learning supplies: Yes Availability of teachers: Yes

# No. returnees: 228 Households: 38

Reason for displacement: Conflict Origin of largest retunee group: Central Equatoria, Terekeka





113



## Yabisk (ssid\_SS0105\_0025) Central Equatoria, Terekeka



Distance from main water source

#### <20 min walking

Water fit for human drinking

Yes

People feel safe collecting water

Yes



% collapsed or in danger of shelters\*

# Unknown Not reported

Average occupants

Unknown Not reported

Market access (NFIs)

No



Conditions of most latrines

#### Unknown

Not reported

Evidence of open defecation

Yes

Hygiene promotion campaign

Yes



Access to food

#### Yes onsite

Frequency of food assistance

Unknown

Not reported

Market access (food)

No



Separate male / female latrines

#### Unknown

Not reported

Toilets / bathrooms lock from inside

#### Unknown

Not reported

Lighting around all toilets / bathrooms

Unknown

Not reported



Access to health facility

#### Yes

Distance from health facility

On-site (>3 km)

Exclusion from health services

None



Security provided at location

#### Yes

Common conflict-related incidents

No

Areas avoided by women / girls

No



Access to primary education

#### Yes

Distance to nearest education facility

1-2 km

% children attending primary education

<25%

\*The share of collapsed and in danger of collapse shelters in the figure above refers to IDP/returnee shelters only.

#### **WASH**

Connections to functioning pipelines: No

Main water purification method: Tablets

Main water source for cooking / washing: Hand Pumps
Main water source for drinking: Hand Pumps

No. functioning boreholes: 2 Non-functioning: 2

Complaints about drinking water quality: Yes

Main problem with water: Too far

Type of toilet: Open defecation No. garbage disposal points:

Main garbage disposal method: No waste disposal Is solid waste a problem? No

#### Shelter / NFIs

Main shelter type: Tukul

Shelter materials available in nature: Poles, Bamboo, Rope, Grass Shelter mat. available from local market: Poles, Bamboo, Rope, Grass

Three most needed NFIs:

Emergency shelter kits, Kitchen sets, Mosquito nets

#### Food

Groups struggling most with food access:

Returnees, Host, community

Main source of food: Cultivation/Sale of livestock Reason for lack of market access: Due to Conflict

## Central Equatoria, Terekeka, Muni



# Bosodang

SOUTH SUDAN

100%

Location SSID: ssid\_SS0105 0005

Postcode: SS010503

Accessibility: Accessible by car

Community Leader: Yes Returnees 0%

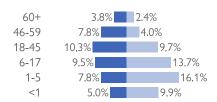
Registration: No

Who is being registered: NA

No. IDPs: 503 Households: 71

Reason for displacement: Conflict

Origin of largest IDP group: Central Equatoria, Terekeka Origin of 2<sup>nd</sup> largest IDP group: NA. NA



Female Male

No. returnees: 0 Households: 0

Reason for displacement: NA Origin of largest retunee group: NA

#### Mobility (IDPs)

Date of arrival of first IDP group: Date of arrival of last IDP group: 2018-08-13 2014-04-27

**IDPs** 

Have the IDPs been displaced previously?

Three main reasons preventing the majority of IDPs from returning:

Lack of food, House damaged/destroyed, Lack of safety

#### Mobility (returnees)

Date of return of first returnee group: NA Date of return of last returnee group: NA

Are there people displaced from this village / neighbourhood who have not returned yet?

#### Special needs

No. breastfeeding mothers: No. pregnant women:

Total number of individuals with special needs: 23

Special needs include pregnant and breastfeeding women, separated, orphaned and unaccompanied children, persons with mental or physical disabilities, persons with chronic diseases or serious medical conditions and old people without caregivers.

#### **Protection**

Main security provider in the village / neighbourhood: Local Authorities

#### Health

Most common concern: Malaria Main provider: Government

#### Education

Temporary Learning Spaces Type of facility:

Availability of learning supplies: Yes Availability of teachers: Yes



## Bosodang (ssid\_SS0105\_0005) Central Equatoria, Terekeka



Distance from main water source

#### >20 min walking

Water fit for human drinking

No

People feel safe collecting water

No



% collapsed or in danger of shelters\*

# Unknown Not reported

Average occupants

#### Unknown

Not reported

Market access (NFIs)

No



Conditions of most latrines

#### Not so good

Evidence of open defecation

Yes

Hygiene promotion campaign

No



Access to food

#### Yes offsite

Frequency of food assistance

#### Unknown

#### Not reported

Market access (food)

Yes



Separate male / female latrines

No

Toilets / bathrooms lock from inside

No

Lighting around all toilets / bathrooms

No



Access to health facility

#### Yes

Distance from health facility

#### On-site (>3 km)

Exclusion from health services

None



Security provided at location

#### Yes

Common conflict-related incidents

#### Yes

Areas avoided by women / girls

No



Access to primary education

#### Yes

Distance to nearest education facility

#### 1-2 km

% children attending primary education

<25%

\*The share of collapsed and in danger of collapse shelters in the figure above refers to IDP/returnee shelters only.

#### **WASH**

Connections to functioning pipelines: No

Main water purification method: Boiling

Main water source for cooking / washing: Hand Pumps
Main water source for drinking: Hand Pumps

No. functioning boreholes: 4 Non-functioning: 0

Complaints about drinking water quality: Yes

Main problem with water: Insufficient amount

Type of toilet: Latrines No. garbage disposal points:

Main garbage disposal method: Burning Is solid waste a problem? No

#### Shelter / NFIs

Main shelter type: Tukul

Shelter materials available in nature: Poles, Bamboo, Rope, Grass Shelter mat. available from local market: Poles, Bamboo, Rope, Grass

Three most needed NFIs:

Kitchen sets, Hygiene kits, Mosquito nets

#### Food

Groups struggling most with food access:

IDPs, Returnees, Host, community

Main source of food: Cultivation/Sale of livestock

## Central Equatoria, Terekeka, Muni



# Gigiging

Location SSID: ssid\_SS0105\_0009

Postcode: SS010503

Accessibility: Accessible by car

Community Leader: Yes Returnees 0%

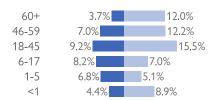
Registration: No

Who is being registered: NA

No. IDPs: 573 Households: 81

Reason for displacement: Conflict

Origin of largest IDP group: Central Equatoria, Terekeka Origin of 2<sup>nd</sup> largest IDP group: Central Equatoria, Terekeka





No. returnees: 0 Households: 0

Reason for displacement: NA Origin of largest retunee group: NA

#### Mobility (IDPs)

Date of arrival of first IDP group: 2014-04-11 Date of arrival of last IDP group: 2018-01-02

**IDPs** 

Have the IDPs been displaced previously?

Yes

Three main reasons preventing the majority of IDPs from returning:

Lack of food, House damaged/destroyed, Lack of safety

#### Mobility (returnees)

Date of return of first returnee group: NA Date of return of last returnee group: NA

Are there people displaced from this village / neighbourhood who have not returned yet?

#### Special needs

No. pregnant women: 6 No. breastfeeding mothers: 2

Total number of individuals with special needs: 17

Special needs include pregnant and breastfeeding women, separated, orphaned and unaccompanied children, persons with mental or physical disabilities, persons with chronic diseases or serious medical conditions and old people without caregivers.

#### **Protection**

Main security provider in the village / neighbourhood: Local Authorities

#### Health

Most common concern: Malaria Main provider: Government

#### Education

Type of facility: Temporary Learning Spaces

Availability of learning supplies: No Availability of teachers: Yes

SOUTH SUDAN

100%



## Gigiging (ssid\_SS0105\_0009) Central Equatoria, Terekeka



Distance from main water source

#### >20 min walking

Water fit for human drinking

No

People feel safe collecting water

No



% collapsed or in danger of shelters\*

25-50%

Average occupants

1-4

Market access (NFIs)

No



Conditions of most latrines

#### Not so good

Evidence of open defecation

Yes

Hygiene promotion campaign

Yes



Access to food

#### Yes offsite

Frequency of food assistance

## Unknown

Not reported

Market access (food)

Yes



Separate male / female latrines

No

Toilets / bathrooms lock from inside

No

Lighting around all toilets / bathrooms

No



Access to health facility

Yes

Distance from health facility

On-site (>3 km)

Exclusion from health services

None



Security provided at location

#### Yes

Common conflict-related incidents

#### Yes

Areas avoided by women / girls

No



Access to primary education

#### Yes

Distance to nearest education facility

1-2 km

% children attending primary education

25-50%

\*The share of collapsed and in danger of collapse shelters in the figure above refers to IDP/returnee shelters only.

#### **WASH**

Connections to functioning pipelines: No

Main water purification method: Boiling

Main water source for cooking / washing: Hand Pumps
Main water source for drinking: Hand Pumps

No. functioning boreholes: 3 Non-functioning: 1

Complaints about drinking water quality: Yes

Main problem with water: Insufficient amount

Type of toilet: Latrines No. garbage disposal points:

Main garbage disposal method: Burning Is solid waste a problem? Yes

#### Shelter / NFIs

Main shelter type: Tukul

Shelter materials available in nature: Poles, Bamboo, Rope, Grass Shelter mat. available from local market: Poles, Bamboo, Rope, Grass

Three most needed NFIs:

Kitchen sets, Hygiene kits, Mosquito nets

#### Food

Groups struggling most with food access:

IDPs, Host, community

Main source of food: Cultivation/Sale of livestock

## Central Equatoria, Terekeka, Muni



## Relier



100%

Location SSID: ssid\_SS0105\_0021

Postcode: SS010503

Accessibility: Accessible by car

Community Leader: Yes Returnees

Registration: No

Who is being registered: NA

No. IDPs: 457 Households: 68

Reason for displacement: Conflict

Origin of largest IDP group: Central Equatoria, Terekeka Origin of 2<sup>nd</sup> largest IDP group: NA. NA



Female Male

No. returnees: 0 Households: 0

Reason for displacement: NA Origin of largest retunee group: NA

### Mobility (IDPs)

Date of arrival of first IDP group: Date of arrival of last IDP group: 2018-07-11 2014-06-17

**IDPs** 

0%

Have the IDPs been displaced previously?

Three main reasons preventing the majority of IDPs from returning:

Lack of food, House damaged/destroyed, Lack of safety

#### Mobility (returnees)

Date of return of first returnee group: NA Date of return of last returnee group: NA

Are there people displaced from this village / neighbourhood who have not returned yet?

#### Special needs

No. pregnant women: No. breastfeeding mothers: 13 14

Total number of individuals with special needs: 48

Special needs include pregnant and breastfeeding women, separated, orphaned and unaccompanied children, persons with mental or physical disabilities, persons with chronic diseases or serious medical conditions and old people without caregivers.

#### **Protection**

Main security provider in the village / neighbourhood: Local Authorities

#### Health

Most common concern: Malaria Main provider: Government

#### Education

Type of facility: Formal Primary Education

Availability of learning supplies: Yes Availability of teachers: Yes



## Relier (ssid\_SS0105\_0021) Central Equatoria, Terekeka



Distance from main water source

#### <20 min walking

Water fit for human drinking

No

People feel safe collecting water

No



% collapsed or in danger of shelters\*

# Unknown Not reported

Average occupants

# Unknown Not reported

Market access (NFIs)

Yes



Conditions of most latrines

#### Not so good

Evidence of open defecation

Yes

Hygiene promotion campaign

No



Access to food

#### Yes offsite

Frequency of food assistance

#### Unknown

Not reported

Market access (food)

Yes



Separate male / female latrines

No

Toilets / bathrooms lock from inside

No

Lighting around all toilets / bathrooms

No



Access to health facility

#### Yes

Distance from health facility

On-site (>3 km)

Exclusion from health services

None



Security provided at location

#### Yes

Common conflict-related incidents

#### Yes

Areas avoided by women / girls

No



Access to primary education

#### Yes

Distance to nearest education facility

1-2 km

% children attending primary education

25-50%

\*The share of collapsed and in danger of collapse shelters in the figure above refers to IDP/returnee shelters only.

#### **WASH**

Connections to functioning pipelines: No

Main water purification method: Boiling

Main water source for cooking / washing: Hand Pumps
Main water source for drinking: Hand Pumps

No. functioning boreholes: 6 Non-functioning: 2

Complaints about drinking water quality: Yes

Main problem with water: Insufficient amount

Type of toilet: Latrines No. garbage disposal points:

Main garbage disposal method: Burning Is solid waste a problem? No

#### Shelter / NFIs

Main shelter type: Tukul

Shelter materials available in nature: Poles, Bamboo, Rope, Grass Shelter mat. available from local market: Poles, Bamboo, Rope, Grass

Three most needed NFIs:

Kitchen sets, Hygiene kits, Mosquito nets

#### Food

Groups struggling most with food access:

IDPs, Host, community

Main source of food: Cultivation/Sale of livestock

## Central Equatoria, Terekeka, Muni

# Central Equatoria

## Yebisak

IOM DISPLACEMENT TRACKING MATRIX SOUTH SUDAN

100%

Location SSID: ssid\_SS0105\_0026

Postcode: SS010503

Accessibility: Accessible by car

Community Leader: Yes Returnees 0%

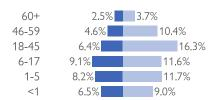
Registration: No

Who is being registered: NA

No. IDPs: 767 Households: 250

Reason for displacement: Conflict

Origin of largest IDP group: Central Equatoria, Terekeka Origin of 2<sup>nd</sup> largest IDP group: NA. NA





No. returnees: 0 Households: 0

Reason for displacement: NA Origin of largest retunee group: NA

#### Mobility (IDPs)

Date of arrival of first IDP group: 2014-03-09 Date of arrival of last IDP group: 2018-10-11

**IDPs** 

Have the IDPs been displaced previously?

Three main reasons preventing the majority of IDPs from returning:

Lack of food, Lack of safety

#### Mobility (returnees)

Date of return of first returnee group: NA Date of return of last returnee group: NA

Are there people displaced from this village / neighbourhood who have not returned yet?

#### Special needs

No. pregnant women: 11 No. breastfeeding mothers: 7

Total number of individuals with special needs: 32

Special needs include pregnant and breastfeeding women, separated, orphaned and unaccompanied children, persons with mental or physical disabilities, persons with chronic diseases or serious medical conditions and old people without caregivers.

#### **Protection**

Main security provider in the village / neighbourhood: Local Authorities

#### Health

Most common concern: Malaria Main provider: Government

#### **Education**

Type of facility: Temporary Learning Spaces

Availability of learning supplies: No Availability of teachers: Yes



## Yebisak (ssid\_SS0105\_0026) Central Equatoria, Terekeka



Distance from main water source

>20 min walking

Water fit for human drinking

No

People feel safe collecting water

No



% collapsed or in danger of shelters\*

Unknown Not reported

Average occupants

Unknown Not reported

Market access (NFIs)

No



Conditions of most latrines

Not so good

Evidence of open defecation

Yes

Hygiene promotion campaign

No



Access to food

Yes offsite

Frequency of food assistance

Unknown

Not reported

Market access (food)

Yes



Separate male / female latrines

No

Toilets / bathrooms lock from inside

No

Lighting around all toilets / bathrooms

No



Access to health facility

Yes

Distance from health facility

On-site (>3 km)

Exclusion from health services

None



Security provided at location

Yes

Common conflict-related incidents

Yes

Areas avoided by women / girls

No



Access to primary education

Yes

Distance to nearest education facility

1-2 km

% children attending primary education

25-50%

\*The share of collapsed and in danger of collapse shelters in the figure above refers to IDP/returnee shelters only.

#### **WASH**

Connections to functioning pipelines: No

Main water purification method: Boiling

Main water source for cooking / washing: Hand Pumps
Main water source for drinking: Hand Pumps

No. functioning boreholes: 7 Non-functioning: 2

Complaints about drinking water quality: Yes

Main problem with water: Insufficient amount

Type of toilet: Latrines No. garbage disposal points:

Main garbage disposal method: Burning Is solid waste a problem? No

#### Shelter / NFIs

Main shelter type: Tukul

Shelter materials available in nature: Poles, Bamboo, Rope, Grass Shelter mat. available from local market: Poles, Bamboo, Rope, Grass

Three most needed NFIs:

Kitchen sets, Hygiene kits, Mosquito nets

Food

Groups struggling most with food access: IDPs, Host, community

Main source of food: Cultivation/Sale of livestock

## Central Equatoria, Terekeka, Nyori



# Dary

IOM DISPLACEMENT TRACKING MATRIX SOUTH SUDAN

100%

Location SSID: ssid\_SS0105\_0007

Postcode: SS010504

Accessibility: Accessible by car

Community Leader: Yes Returnees 0%

Registration: Yes, paper-based

Who is being registered: IDPs only

No. IDPs: 757 Households: 332

Reason for displacement: Conflict

Origin of largest IDP group: Central Equatoria, Juba Origin of 2<sup>nd</sup> largest IDP group: NA. NA





No. returnees: 0 Households: 0

Reason for displacement: NA Origin of largest retunee group: NA

#### Mobility (IDPs)

Date of arrival of first IDP group: NA Date of arrival of last IDP group: NA

**IDPs** 

Have the IDPs been displaced previously?

No

Three main reasons preventing the majority of IDPs from returning:

Lack of food, House damaged/destroyed, Lack of safety

#### Mobility (returnees)

Date of return of first returnee group: NA Date of return of last returnee group: NA

Are there people displaced from this village / neighbourhood who have not returned yet?

#### Special needs

No. pregnant women: 7 No. breastfeeding mothers: 19

Total number of individuals with special needs: 39

Special needs include pregnant and breastfeeding women, separated, orphaned and unaccompanied children, persons with mental or physical disabilities, persons with chronic diseases or serious medical conditions and old people without caregivers.

#### **Protection**

Main security provider in the village / neighbourhood: Local Authorities

#### Health

Most common concern: Malaria Main provider: NGO/INGO

#### **Education**

Type of facility: Temporary Learning Spaces

Availability of learning supplies: Yes Availability of teachers: No



## Dary (ssid\_SS0105\_0007) Central Equatoria, Terekeka



Distance from main water source

#### <20 min walking

Water fit for human drinking

Yes

People feel safe collecting water

No



% collapsed or in danger of shelters\*

# Unknown Not reported

Average occupants

#### Unknown

Not reported

Market access (NFIs)

No



Conditions of most latrines

#### Unknown

Not reported

Evidence of open defecation

Yes

Hygiene promotion campaign

Yes



Access to food

#### Yes offsite

Frequency of food assistance

#### Unknown

Not reported

Market access (food)

Yes



Separate male / female latrines

#### Unknown

#### Not reported

Toilets / bathrooms lock from inside

#### Unknown

#### Not reported

Lighting around all toilets / bathrooms

Unknown

Not reported



Access to health facility

#### Yes

Distance from health facility

On-site (<3 km)

Exclusion from health services

None



Security provided at location

#### Yes

Common conflict-related incidents

#### No

Areas avoided by women / girls

Yes



Access to primary education

#### Yes

Distance to nearest education facility

1-2 km

% children attending primary education

25-50%

\*The share of collapsed and in danger of collapse shelters in the figure above refers to IDP/returnee shelters only.

#### **WASH**

Connections to functioning pipelines: No
Main water purification method: Boiling
Main water source for cooking / washing: Lake/river
Main water source for drinking: Lake/river

No. functioning boreholes: 0 Non-functioning: 0

Complaints about drinking water quality: Yes

Main problem with water: Suspended Solids

Type of toilet: Open defecation No. garbage disposal points:

Main garbage disposal method: Burning Is solid waste a problem? Yes

#### Shelter / NFIs

Main shelter type: Tukul

Shelter materials available in nature: Poles, Rope, Grass Shelter mat. available from local market: Poles, Rope, Grass

Three most needed NFIs:

Kitchen sets, Hygiene kits, Mosquito nets

#### Food

Groups struggling most with food access:

IDPs, Host, community

Main source of food: Bought with cash from market

## Central Equatoria, Terekeka, Nyori



## Gila

SOUTH SUDAN

100%

Location SSID: ssid SS0105 0010

Postcode: SS010504

Accessibility: Accessible by car

Community Leader: Yes Returnees 0%

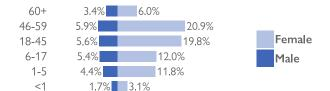
Registration: No

Who is being registered: NA

No. IDPs: 815 Households: 208

Reason for displacement: Communal Clashes

Origin of largest IDP group: Central Equatoria, Terekeka Origin of 2<sup>nd</sup> largest IDP group: NA. NA



### No. returnees: 0 Households: 0

Reason for displacement: NA Origin of largest retunee group: NA

### Mobility (IDPs)

Date of arrival of first IDP group: Date of arrival of last IDP group: 2016-07-07 2014-04-04

**IDPs** 

Have the IDPs been displaced previously?

Three main reasons preventing the majority of IDPs from returning:

Accessibility, House damaged/destroyed, Lack of safety

#### Mobility (returnees)

Date of return of first returnee group: NA Date of return of last returnee group: NA

Are there people displaced from this village / neighbourhood who have not returned yet?

#### Special needs

No. pregnant women: 26 No. breastfeeding mothers: 76

Total number of individuals with special needs: 149

Special needs include pregnant and breastfeeding women, separated, orphaned and unaccompanied children, persons with mental or physical disabilities, persons with chronic diseases or serious medical conditions and old people without caregivers.

#### **Protection**

Main security provider in the village / neighbourhood: Local Authorities

#### Health

Most common concern: Malaria Main provider: NGO/INGO

#### Education

Temporary Learning Spaces Type of facility:

Availability of learning supplies: Yes Availability of teachers: Yes



## Gila (ssid\_SS0105\_0010) Central Equatoria, Terekeka



Distance from main water source

#### <20 min walking

Water fit for human drinking

Yes

People feel safe collecting water

Yes



% collapsed or in danger of shelters\*

#### Unknown Not reported

Average occupants

#### Unknown

Not reported

Market access (NFIs)

Yes



Conditions of most latrines

#### Not so good

Evidence of open defecation

Yes

Hygiene promotion campaign

No



Access to food

#### Yes onsite

Frequency of food assistance

#### Once a month

Market access (food)

Yes



Separate male / female latrines

#### Yes

Toilets / bathrooms lock from inside

#### Yes

Lighting around all toilets / bathrooms

No



Access to health facility

#### Yes

Distance from health facility

#### Off-site (<3 km)

Exclusion from health services

None



Security provided at location

#### Yes

Common conflict-related incidents

#### No

Areas avoided by women / girls

Yes



Access to primary education

#### Yes

Distance to nearest education facility

1-2 km

% children attending primary education

25-50%

\*The share of collapsed and in danger of collapse shelters in the figure above refers to IDP/returnee shelters only.

#### **WASH**

Connections to functioning pipelines: No

Main water purification method: Boiling

Main water source for cooking / washing: Hand Pumps
Main water source for drinking: Hand Pumps

No. functioning boreholes: 7 Non-functioning: 4

Complaints about drinking water quality: Ye

Main problem with water: Long queue

Type of toilet: Latrines No. garbage disposal points:

Main garbage disposal method: Garbage pit Is solid waste a problem? Yes

#### Shelter / NFIs

Main shelter type: Tukul

Shelter materials available in nature: Poles, Bamboo, Rope Shelter mat. available from local market: Poles, Bamboo, Rope

Three most needed NFIs:

Emergency shelter kits, Hygiene kits, Mosquito nets

#### Food

Groups struggling most with food access:

IDPs, Returnees, Host, community

Main source of food: Food assistance

## Central Equatoria, Terekeka, Rego

# Central Equatoria

## Bori



Location SSID: ssid SS0105 0004

Postcode: SS010505 **IDPs** 0%

Accessibility: Accessible by foot

Community Leader: Yes 100% Returnees

Registration: Yes, paper-based

Who is being registered: IDPs, returnees and host community

No. IDPs: 0 Households: 0

Reason for displacement: NA

Origin of largest IDP group:

NA. NA

Origin of 2<sup>nd</sup> largest IDP group:

NA. NA

### Mobility (IDPs)

Date of arrival of first IDP group: Date of arrival of last IDP group: NA

Have the IDPs been displaced previously?

Three main reasons preventing the majority of IDPs from returning:

Nothing

#### Mobility (returnees)

Date of return of first returnee group: 2017-12-11 Date of return of last returnee group: 2017-05-11

Are there people displaced from this village / neighbourhood who have not returned yet?

Special needs

No. pregnant women: 10 No. breastfeeding mothers: 27

Total number of individuals with special needs: 46

Special needs include pregnant and breastfeeding women, separated, orphaned and unaccompanied children, persons with mental or physical disabilities, persons with chronic diseases or serious medical conditions and old people without caregivers.

**Protection** 

Main security provider in the village / neighbourhood: Community Leaders

Health

Most common concern: Malaria Main provider: NGO/INGO

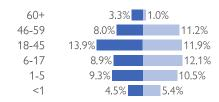
Education

Temporary Learning Spaces Type of facility:

Availability of learning supplies: Yes Availability of teachers: Yes

### No. returnees: 2688 Households: 537

Reason for displacement: Communal Clashes Origin of largest retunee group: Central Equatoria, Terekeka







## Bori (ssid\_SS0105\_0004) Central Equatoria, Terekeka



Distance from main water source

#### <20 min walking

Water fit for human drinking

No

People feel safe collecting water

Yes



% collapsed or in danger of shelters\*

# Unknown Not reported

Average occupants

#### Unknown

Not reported

Market access (NFIs)

Yes



Conditions of most latrines

#### Unknown

Not reported

Evidence of open defecation

Yes

Hygiene promotion campaign

No



Access to food

#### Yes onsite

Frequency of food assistance

#### Once a month

Market access (food)

Yes



Separate male / female latrines

#### Unknown

#### Not reported

Toilets / bathrooms lock from inside

#### Unknown

#### Not reported

Lighting around all toilets / bathrooms

Unknown

Not reported



Access to health facility

#### Yes

Distance from health facility

#### On-site (<3 km)

Exclusion from health services

None



Security provided at location

#### Yes

Common conflict-related incidents

#### Yes

Areas avoided by women / girls

No



Access to primary education

#### Yes

Distance to nearest education facility

1-2 km

% children attending primary education

25-50%

\*The share of collapsed and in danger of collapse shelters in the figure above refers to IDP/returnee shelters only.

#### **WASH**

Connections to functioning pipelines: No

Main water purification method: Tablets

Main water source for cooking / washing: Hand Pumps
Main water source for drinking: Hand Pumps

No. functioning boreholes: 2 Non-functioning: 1

Complaints about drinking water quality: Yes

Main problem with water: Too far

Type of toilet: Open defecation No. garbage disposal points:

Main garbage disposal method: Burning Is solid waste a problem? Yes

#### Shelter / NFIs

Main shelter type: Tukul

Shelter materials available in nature: Poles, Bamboo Shelter mat. available from local market: Poles, Bamboo

Three most needed NFIs:

Emergency shelter kits, Bedding sets, Mosquito nets

#### Food

Groups struggling most with food access:

Returnees, Host, community

Main source of food: Food assistance Reason for lack of market access: NA

## Central Equatoria, Terekeka, Rego



# Rejong

IOM DISPLACEMENT TRACKING MATRIX SOUTH SUDAN

100%

Location SSID: ssid\_SS0105\_0020

Postcode: SS010505

Accessibility: Accessible by car

Community Leader: Yes Returnees 0%

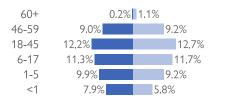
Registration: Yes, biometric

Who is being registered: IDPs only

No. IDPs: 1026 Households: 112

Reason for displacement: Communal Clashes

Origin of largest IDP group: Central Equatoria, Terekeka Origin of 2<sup>nd</sup> largest IDP group: NA. NA





# No. returnees: 0 Households: 0

Reason for displacement: NA Origin of largest retunee group: NA

#### Mobility (IDPs)

Date of arrival of first IDP group: 2018-01-21 Date of arrival of last IDP group: 2018-08-14

**IDPs** 

Have the IDPs been displaced previously?

Three main reasons preventing the majority of IDPs from returning:

Lack of food, Lack of safety

#### Mobility (returnees)

Date of return of first returnee group: NA Date of return of last returnee group: NA

Are there people displaced from this village / neighbourhood who have not returned yet?

#### Special needs

No. pregnant women: 9 No. breastfeeding mothers: 20

Total number of individuals with special needs: 37

Special needs include pregnant and breastfeeding women, separated, orphaned and unaccompanied children, persons with mental or physical disabilities, persons with chronic diseases or serious medical conditions and old people without caregivers.

#### **Protection**

Main security provider in the village / neighbourhood: Community Leaders

#### Health

Most common concern: Malaria Main provider: Government

#### **Education**

Type of facility: Temporary Learning Spaces

Availability of learning supplies: Yes Availability of teachers: Yes



## Rejong (ssid\_SS0105\_0020) Central Equatoria, Terekeka



Distance from main water source

#### <20 min walking

Water fit for human drinking

Yes

People feel safe collecting water

Yes



% collapsed or in danger of shelters\*

#### Unknown Not reported

Average occupants

#### Unknown Not reported

Market access (NFIs)

Yes



Conditions of most latrines

#### Unknown

#### Not reported

Evidence of open defecation

Yes

Hygiene promotion campaign

No



Access to food

#### Yes onsite

Frequency of food assistance

#### Unknown

#### Not reported

Market access (food)

Yes



Separate male / female latrines

#### Unknown

#### Not reported

Toilets / bathrooms lock from inside

#### Unknown

#### Not reported

Lighting around all toilets / bathrooms

Unknown

Not reported



Access to health facility

#### Yes

Distance from health facility

Off-site (<3 km)

Exclusion from health services

**IDPs** 



Security provided at location

#### Yes

Common conflict-related incidents

#### Yes

Areas avoided by women / girls

No



Access to primary education

#### Yes

Distance to nearest education facility

3-5 km

% children attending primary education

25-50%

\*The share of collapsed and in danger of collapse shelters in the figure above refers to IDP/returnee shelters only.

#### **WASH**

Connections to functioning pipelines: Yes

Main water purification method: Boiling

Main water source for cooking / washing: Unprotected well
Main water source for drinking: Unprotected well

No. functioning boreholes: 1 Non-functioning: 1

Complaints about drinking water quality: Yes

Main problem with water: Taste

Type of toilet: Open defecation No. garbage disposal points:

Main garbage disposal method: Burning Is solid waste a problem? Yes

#### Shelter / NFIs

Main shelter type: Tukul

Shelter materials available in nature: Poles, Bamboo, Rope, Grass Shelter mat. available from local market: Poles, Bamboo, Rope, Grass

Three most needed NFIs:

Emergency shelter kits, Bedding sets, Mosquito nets

#### Food

Groups struggling most with food access:

IDPs, Host, community

Main source of food: Host Community Donation

## Central Equatoria, Terekeka, Terekeka



# Koka-Along

IOM DISPLACEMENT TRACKING MATRIX SOUTH SUDAN

Location SSID: ssid\_SS0105\_0012

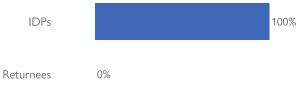
Postcode: SS010508

Accessibility: Accessible by foot

Community Leader: Unknown

Registration: Yes, paper-based

Who is being registered: IDPs only



No. IDPs: 544 Households: 126

Reason for displacement: Conflict

Origin of largest IDP group: Central Equatoria, Juba Origin of 2<sup>nd</sup> largest IDP group: NA. NA



Female Male

No. returnees: 0 Households: 0

Reason for displacement: NA Origin of largest retunee group: NA

#### Mobility (IDPs)

Date of arrival of first IDP group: NA Date of arrival of last IDP group: NA

Have the IDPs been displaced previously?

Three main reasons preventing the majority of IDPs from returning:

NA

#### **Mobility (returnees)**

Date of return of first returnee group: NA Date of return of last returnee group: NA

Are there people displaced from this village / neighbourhood who have not returned yet?

No

#### Special needs

No. pregnant women: 9 No. breastfeeding mothers: 13

Total number of individuals with special needs: 70

Special needs include pregnant and breastfeeding women, separated, orphaned and unaccompanied children, persons with mental or physical disabilities, persons with chronic diseases or serious medical conditions and old people without caregivers.

#### **Protection**

Main security provider in the village / neighbourhood: Local Authorities

#### Health

Most common concern: Complicated Pregnancy Main provider: Government

#### **Education**

Type of facility: Formal Primary Education

Availability of learning supplies: No Availability of teachers: Yes



## Koka-Along (ssid\_SS0105\_0012) Central Equatoria, Terekeka



Distance from main water source

#### <20 min walking

Water fit for human drinking

No

People feel safe collecting water

Yes



% collapsed or in danger of shelters\*

#### Unknown Not reported

Average occupants

#### Unknown

Not reported

Market access (NFIs)

Yes



Conditions of most latrines

#### Unknown

#### Not reported

Evidence of open defecation

Yes

Hygiene promotion campaign

Access to food

No

Yes offsite

Irregular

No

Frequency of food assistance

Market access (food)



Access to health facility

#### Yes

Separate male / female latrines

Unknown

Not reported

Toilets / bathrooms lock from inside

Unknown

Not reported

Unknown

Lighting around all toilets / bathrooms

Distance from health facility

On-site (>3 km)

Exclusion from health services

None



Security provided at location

#### Yes

Common conflict-related incidents

#### Yes

Areas avoided by women / girls

#### Unknown Not reported



Access to primary education

#### Yes

Distance to nearest education facility

<1 km

% children attending primary education

<25%

#### **WASH**

Connections to functioning pipelines: No
Main water purification method: Tablets
Main water source for cooking / washing: Lake/river
Main water source for drinking: Lake/river

No. functioning boreholes: 0 Non-functioning: 0

Complaints about drinking water quality: Yes

Main problem with water: Too far

Type of toilet: Open defecation No. garbage disposal points:

Main garbage disposal method: Unknown

No garbago disposal points:

0

Is solid waste a problem? Unknown

#### Shelter / NFIs

Main shelter type: Temporary shelter (Rakooba)
Shelter materials available in nature: Poles, Grass

Shelter mat. available from local market: None

Three most needed NFIs:

Emergency shelter kits, Kitchen sets, Hygiene kits

#### Food

Groups struggling most with food access:

IDPs, Host, community

Main source of food: Food assistance

Reason for lack of market access: Other, Specify

132

<sup>\*</sup>The share of collapsed and in danger of collapse shelters in the figure above refers to IDP/returnee shelters only.

## Central Equatoria, Terekeka, Terekeka



## **Terekeka**



100%

Location SSID: ssid\_SS0105\_0022

Postcode: SS010508

Accessibility: Accessible by foot

Community Leader: Yes Returnees 0%

Registration: No

Who is being registered: NA

No. IDPs: 739 Households: 168

Reason for displacement: Conflict

Origin of largest IDP group: Central Equatoria, Juba Origin of 2<sup>nd</sup> largest IDP group: Central Equatoria, Terekeka



Female Male

No. returnees: 0 Households: 0

Reason for displacement: NA Origin of largest retunee group: NA

#### Mobility (IDPs)

Date of arrival of first IDP group: Date of arrival of last IDP group: 2018-07-17 2016-12-13

**IDPs** 

Have the IDPs been displaced previously?

Three main reasons preventing the majority of IDPs from returning:

Lack of food, House damaged/destroyed, Lack of safety

#### Mobility (returnees)

Date of return of first returnee group: NA Date of return of last returnee group: NA

Are there people displaced from this village / neighbourhood who have not returned yet?

#### Special needs

No. pregnant women: No. breastfeeding mothers: 11

Total number of individuals with special needs: 29

Special needs include pregnant and breastfeeding women, separated, orphaned and unaccompanied children, persons with mental or physical disabilities, persons with chronic diseases or serious medical conditions and old people without caregivers.

#### **Protection**

Main security provider in the village / neighbourhood: Local Authorities

#### Health

Most common concern: Malaria Main provider: Government

#### Education

Type of facility: Formal Primary Education

Availability of learning supplies: Yes Availability of teachers: Yes



## Terekeka (ssid SS0105 0022) Central Equatoria, Terekeka



Distance from main water source

#### <20 min walking

Water fit for human drinking

Yes

People feel safe collecting water

Yes



% collapsed or in danger of shelters\*

0-10%

Average occupants

1-4

Market access (NFIs)

No



Conditions of most latrines

#### Unknown

Not reported

Evidence of open defecation

Yes

Hygiene promotion campaign

Yes



Access to food

#### Yes offsite

Frequency of food assistance

#### Unknown

Not reported

Market access (food)

Yes



Separate male / female latrines

#### Unknown

Not reported

Toilets / bathrooms lock from inside

#### Unknown

Not reported

Lighting around all toilets / bathrooms

Unknown

Not reported



Access to health facility

#### Yes

Distance from health facility

On-site (<3 km)

Exclusion from health services

None



Security provided at location

#### Yes

Common conflict-related incidents

Yes

Areas avoided by women / girls

Yes



Access to primary education

#### Yes

Distance to nearest education facility

1-2 km

% children attending primary education

25-50%

\*The share of collapsed and in danger of collapse shelters in the figure above refers to IDP/returnee shelters only.

#### **WASH**

Connections to functioning pipelines: No Main water purification method: None

Main water source for cooking / washing: Hand Pumps Main water source for drinking: Hand Pumps

No. functioning boreholes: Non-functioning: 2

Complaints about drinking water quality: Main problem with water: NA

Type of toilet: Open defecation No. garbage disposal points:

Main garbage disposal method: Burning

Is solid waste a problem? Yes

#### Shelter / NFIs

Main shelter type: Temporary shelter (Rakooba)

Shelter materials available in nature: Poles, Rope, Grass Shelter mat. available from local market: Poles, Rope, Grass

Three most needed NFIs:

Kitchen sets, Hygiene kits, Mosquito nets

#### Food

Groups struggling most with food access:

IDPs, Host, community

Cultivation/Sale of livestock Main source of food:

## Central Equatoria, Terekeka, Tombek



# Jolongo



Location SSID: ssid\_SS0105\_0011

Postcode: SS010510 IDPs 0%

Accessibility: Accessible by car

Community Leader: Yes Returnees 100%

Registration: Yes, paper-based

Who is being registered: IDPs, returnees and host community

No. IDPs: 0 Households: 0

Reason for displacement: NA

Origin of largest IDP group:

NA, NA

Origin of 2<sup>nd</sup> largest IDP group:

NA. NA

#### Mobility (IDPs)

Date of arrival of first IDP group: NA Date of arrival of last IDP group: NA

Have the IDPs been displaced previously?

Three main reasons preventing the majority of IDPs from returning:

Lack of food, House damaged/destroyed, Lack of safety

#### Mobility (returnees)

Date of return of first returnee group: 2015-03-08 Date of return of last returnee group: 2015-12-21

Are there people displaced from this village / neighbourhood who have not returned yet?

Yes

Special needs

No. pregnant women: 50 No. breastfeeding mothers: 61

Total number of individuals with special needs: 297

Special needs include pregnant and breastfeeding women, separated, orphaned and unaccompanied children, persons with mental or physical disabilities, persons with chronic diseases or serious medical conditions and old people without caregivers.

**Protection** 

Main security provider in the village / neighbourhood: Police militia

Health

Most common concern: Malaria Main provider: NGO/INGO

**Education** 

Type of facility: Temporary Learning Spaces

Availability of learning supplies: No Availability of teachers: Yes

No. returnees: 21232 Households: 3033

Reason for displacement: Communal Clashes Origin of largest retunee group: Central Equatoria, Juba







## Jolongo (ssid\_SS0105\_0011) Central Equatoria, Terekeka



Distance from main water source

#### <20 min walking

Water fit for human drinking

No

People feel safe collecting water

No



% collapsed or in danger of shelters\*

10-25%

Average occupants

5-6

Market access (NFIs)

No



Conditions of most latrines

#### Unknown

#### Not reported

Evidence of open defecation

Yes

Hygiene promotion campaign

Access to food

No

Yes offsite

Unknown

Not reported

Yes

Frequency of food assistance

Market access (food)



Separate male / female latrines

Unknown

Not reported

Toilets / bathrooms lock from inside

Unknown

Not reported

Unknown

Not reported

Lighting around all toilets / bathrooms

Access to health facility

#### Yes

Distance from health facility

On-site (>3 km)

Exclusion from health services

None



Security provided at location

#### Yes

Common conflict-related incidents

Yes

Areas avoided by women / girls

Yes



Access to primary education

#### Yes

Distance to nearest education facility

3-5 km

% children attending primary education

51-75%

\*The share of collapsed and in danger of collapse shelters in the figure above refers to IDP/returnee shelters only.

#### **WASH**

Connections to functioning pipelines: Yes

Main water purification method: Tablets

Main water source for cooking / washing: Hand Pumps
Main water source for drinking: Hand Pumps

No. functioning boreholes: 18 Non-functioning: 4

Complaints about drinking water quality: Ye

Main problem with water: Long queue

Type of toilet: Open defecation No. garbage disposal points:

Main garbage disposal method: Burning Is solid waste a problem? Yes

#### Shelter / NFIs

Main shelter type: Tukul

Shelter materials available in nature: Poles, Bamboo, Rope, Grass Shelter mat. available from local market: Poles, Bamboo, Rope, Grass

Three most needed NFIs:

Emergency shelter kits, Kitchen sets, Adult Clothing

#### Food

Groups struggling most with food access:

Returnees, Host, community

Main source of food: Cultivation/Sale of livestock

## Central Equatoria, Terekeka, Tombek



## **Tombek**

IOM DISPLACEMENT TRACKING MATRIX SOUTH SUDAN

100%

Location SSID: ssid\_SS0105\_0023

Postcode: SS010510

Accessibility: Accessible by car

Community Leader: Yes Returnees 0%

Registration: Yes, paper-based

Who is being registered: IDPs, returnees and host community

No. IDPs: 1086 Households: 502

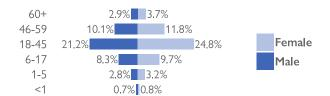
Reason for displacement: Communal Clashes

Origin of largest IDP group:

Jonglei, Bor South

Origin of 2<sup>nd</sup> largest IDP group:

NA, NA



# No. returnees: 0 Households: 0

Reason for displacement: NA Origin of largest retunee group: NA

#### Mobility (IDPs)

Date of arrival of first IDP group: 2017-08-17 Date of arrival of last IDP group: 2018-11-08

**IDPs** 

Have the IDPs been displaced previously?

Three main reasons preventing the majority of IDPs from returning:

Lack of food, House damaged/destroyed, No livelihood

#### Mobility (returnees)

Date of return of first returnee group: NA Date of return of last returnee group: NA

Are there people displaced from this village / neighbourhood who have not returned yet?

#### Special needs

No. pregnant women: 80 No. breastfeeding mothers: 141

Total number of individuals with special needs: 287

Special needs include pregnant and breastfeeding women, separated, orphaned and unaccompanied children, persons with mental or physical disabilities, persons with chronic diseases or serious medical conditions and old people without caregivers.

#### **Protection**

Main security provider in the village / neighbourhood: Local Authorities

#### Health

Most common concern: Malaria Main provider: NGO/INGO

#### **Education**

Type of facility: Formal Primary Education

Availability of learning supplies: Yes Availability of teachers: Yes



## Tombek (ssid SS0105 0023) Central Equatoria, Terekeka



Distance from main water source

#### <20 min walking

Water fit for human drinking

Yes

People feel safe collecting water

Yes



% collapsed or in danger of shelters\*

25-50%

Average occupants

1-4

Market access (NFIs)

Yes



Conditions of most latrines

#### Unknown

Not reported

Evidence of open defecation

Yes

Hygiene promotion campaign

No



Access to food

No

Frequency of food assistance

Irregular

Market access (food)

Yes



Separate male / female latrines

#### Unknown

#### Not reported

Toilets / bathrooms lock from inside

#### Unknown

#### Not reported

Lighting around all toilets / bathrooms

Unknown

Not reported



Access to health facility

#### Yes

Distance from health facility

Off-site (<3 km)

Exclusion from health services

None



Security provided at location

#### Yes

Common conflict-related incidents

#### Yes

Areas avoided by women / girls

Yes



Access to primary education

#### Yes

Distance to nearest education facility

6-10 km

% children attending primary education

51-75%

NA

\*The share of collapsed and in danger of collapse shelters in the figure above refers to IDP/returnee shelters only.

#### **WASH**

Connections to functioning pipelines: No

Main water purification method: Unknown

Main water source for cooking / washing: Protected well Main water source for drinking: Protected well

No. functioning boreholes: Non-functioning: 1

Complaints about drinking water quality: Main problem with water: NA

Type of toilet: Open defecation No. garbage disposal points:

Main garbage disposal method: Burning

Is solid waste a problem? Yes

Shelter / NFIs

Main shelter type: Tukul

Shelter materials available in nature: Poles, Bamboo, Rope, Grass

Shelter mat. available from local market:

Poles, Bamboo, Rope, Grass

Three most needed NFIs:

Emergency shelter kits, Kitchen sets, Bedding sets

#### Food

Groups struggling most with food access:

Main source of food: Food assistance Reason for lack of market access:

## Central Equatoria, Terekeka, Tombek

# Central Equatoria

## Wudu



Location SSID: ssid\_SS0105\_0024

Postcode: SS010510 IDPs 0%

Accessibility: Accessible by foot

Community Leader: Yes Returnees 100%

Registration: Yes, paper-based

Who is being registered: IDPs, returnees and host community

No. IDPs: 0 Households: 0

Reason for displacement: NA

Origin of largest IDP group:

NA, NA

Origin of 2<sup>nd</sup> largest IDP group:

NA, NA

### Mobility (IDPs)

Date of arrival of first IDP group: NA Date of arrival of last IDP group: NA

Have the IDPs been displaced previously?

Three main reasons preventing the majority of IDPs from returning:

Lack of food, House damaged/destroyed, Lack of safety

Mobility (returnees)

Date of return of first returnee group: 2016-02-15 Date of return of last returnee group: 2016-08-26

Are there people displaced from this village / neighbourhood who have not returned yet?

Yes

Special needs

No. pregnant women: 320 No. breastfeeding mothers: 502

Total number of individuals with special needs: 1073

Special needs include pregnant and breastfeeding women, separated, orphaned and unaccompanied children, persons with mental or physical disabilities, persons with chronic diseases or serious medical conditions and old people without caregivers.

**Protection** 

Main security provider in the village / neighbourhood: Local Authorities

Health

Most common concern: Diarrhea Main provider: Government

Education

Type of facility: Formal Primary Education

Availability of learning supplies: No Availability of teachers: Yes

### No. returnees: 1321 Households: 188

Reason for displacement: Conflict Origin of largest retunee group: Central Equatoria, Juba







## Wudu (ssid SS0105 0024) Central Equatoria, Terekeka



Distance from main water source

#### >20 min walking

Water fit for human drinking

Yes

People feel safe collecting water

Yes



% collapsed or in danger of shelters\*

50-75%

Average occupants

1-4

Market access (NFIs)

No



Conditions of most latrines

#### Unknown

Not reported

Evidence of open defecation

Yes

Hygiene promotion campaign

Yes



Access to food

No

Frequency of food assistance

Unknown

Not reported

Market access (food)

No



Separate male / female latrines

#### Unknown

Not reported

Toilets / bathrooms lock from inside

#### Unknown

Not reported

Lighting around all toilets / bathrooms

Unknown

Not reported



Access to health facility

Yes

Distance from health facility

Off-site (>3 km)

Exclusion from health services

None



Security provided at location

Yes

Common conflict-related incidents

Yes

Areas avoided by women / girls

No



Access to primary education

Yes

Distance to nearest education facility

6-10 km

% children attending primary education

51-75%

\*The share of collapsed and in danger of collapse shelters in the figure above refers to IDP/returnee shelters only.

#### **WASH**

Connections to functioning pipelines: No

Main water purification method: Boiling

Main water source for cooking / washing: Hand Pumps Main water source for drinking: Hand Pumps

No. functioning boreholes: Non-functioning: 2

Complaints about drinking water quality: Main problem with water: NA

Type of toilet: Open defecation No. garbage disposal points:

Main garbage disposal method: Garbage pit

Is solid waste a problem? Yes

Shelter / NFIs

Main shelter type: Tukul

Shelter materials available in nature: Poles, Bamboo, Rope, Grass Shelter mat. available from local market: Poles, Bamboo, Rope, Grass

Three most needed NFIs:

Emergency shelter kits, Kitchen sets, Hygiene kits

Food

Groups struggling most with food access:

Main source of food: Bought with cash from market

Far from the village/neighbourhood Reason for lack of market access:

NA

## Central Equatoria, Yei, Yei Town

# Central Equatoria

## **AIC** Area

SOUTH SUDAN

2018-11-30

Location SSID: ssid\_SS0106\_0001

Postcode: SS010605

Accessibility: Accessible by car

Community Leader: Yes

Registration: Yes, paper-based

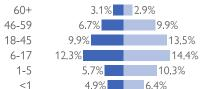
Who is being registered: IDPs, returnees and host community

85,7% **IDPs** 14.3% Returnees

No. IDPs: 2171 Households: 532

Reason for displacement: Conflict

Origin of largest IDP group: Central Equatoria, Yei Origin of 2<sup>nd</sup> largest IDP group: Central Equatoria, Yei

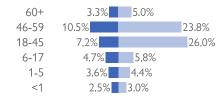


Female Male

<1

No. returnees: 361 Households: 103

Reason for displacement: Conflict Origin of largest retunee group: Central Equatoria, Yei



Female Male

#### Mobility (IDPs)

Date of arrival of first IDP group: Date of arrival of last IDP group: 2016-07-16

Have the IDPs been displaced previously?

Three main reasons preventing the majority of IDPs from returning:

Lack of food, House damaged/destroyed, Lack of safety

#### Mobility (returnees)

Date of return of first returnee group: 2017-12-18 Date of return of last returnee group: 2018-11-30

Are there people displaced from this village / neighbourhood who have not returned yet?

#### Special needs

No. pregnant women: 417 No. breastfeeding mothers: 501

Total number of individuals with special needs: 1386

Special needs include pregnant and breastfeeding women, separated, orphaned and unaccompanied children, persons with mental or physical disabilities, persons with chronic diseases or serious medical conditions and old people without caregivers.

#### **Protection**

Main security provider in the village / neighbourhood: Military

#### Health

Main provider: NGO/INGO Most common concern: Malaria

#### Education

Type of facility: Formal Primary Education

Availability of learning supplies: Yes Availability of teachers: Yes



## AIC Area (ssid\_SS0106\_0001) Central Equatoria, Yei



Distance from main water source

#### >20 min walking

Water fit for human drinking

Yes

People feel safe collecting water

Yes



% collapsed or in danger of shelters\*

25-50%

Average occupants

1-4

Market access (NFIs)

No



Conditions of most latrines

#### Not so good

Evidence of open defecation

No

Hygiene promotion campaign

Yes



Access to food

#### Yes offsite

Frequency of food assistance

### Unknown

Not reported

Market access (food)

Yes



Separate male / female latrines

No

Toilets / bathrooms lock from inside

No

Lighting around all toilets / bathrooms

No



Access to health facility

Yes

Distance from health facility

Off-site (<3 km)

Exclusion from health services

None



Security provided at location

Yes

Common conflict-related incidents

Yes

Areas avoided by women / girls

Yes



Access to primary education

Yes

Distance to nearest education facility

1-2 km

% children attending primary education

51-75%

\*The share of collapsed and in danger of collapse shelters in the figure above refers to IDP/returnee shelters only.

#### **WASH**

Connections to functioning pipelines: No

Main water purification method: Tablets

Main water source for cooking / washing: Hand Pumps
Main water source for drinking: Hand Pumps

No. functioning boreholes: 13 Non-functioning: 3

Complaints about drinking water quality: Yes

Main problem with water: Odor/smell

Type of toilet: Latrines No. garbage disposal points: NA

Main garbage disposal method: Burning Is solid waste a problem? No

#### Shelter / NFIs

Main shelter type: Tukul

Shelter materials available in nature: Poles, Rope, Grass Shelter mat. available from local market: Poles, Rope, Grass

Three most needed NFIs:

Emergency shelter kits, Kitchen sets, Bedding sets

#### Food

Groups struggling most with food access:

IDPs, Returnees, Host, community

Main source of food: Bought with cash from market



## Christ the King

SOUTH SUDAN

2018-11-23

Location SSID: ssid SS0106 0002

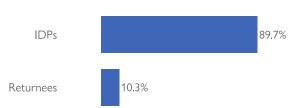
Postcode: SS010605

Accessibility: Accessible by car

Community Leader: Yes

Registration: Yes, paper-based

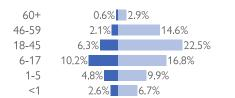
Who is being registered: IDPs, returnees and host community



No. IDPs: 2028 Households: 568

Reason for displacement: Conflict

Origin of largest IDP group: Central Equatoria, Yei Origin of 2<sup>nd</sup> largest IDP group: Central Equatoria, Yei



Female Male

No. returnees: 234 Households: 59

Reason for displacement: Conflict Origin of largest retunee group: Central Equatoria, Yei





Mobility (IDPs)

Date of arrival of first IDP group: 2016-08-30

Have the IDPs been displaced previously?

Three main reasons preventing the majority of IDPs from returning:

Lack of food, House damaged/destroyed, Lack of safety

Mobility (returnees)

Date of return of first returnee group: 2017-12-22

Date of return of last returnee group: 2018-11-23

Are there people displaced from this village / neighbourhood who have not returned yet?

Special needs

No. pregnant women:

270

No. breastfeeding mothers:

Date of arrival of last IDP group:

133

Total number of individuals with special needs:

1422

Special needs include pregnant and breastfeeding women, separated, orphaned and unaccompanied children, persons with mental or physical disabilities, persons with chronic diseases or serious medical conditions and old people without caregivers.

**Protection** 

Main security provider in the village / neighbourhood: Military

Health

Most common concern: Malaria Main provider: NGO/INGO

Education

Type of facility: Formal Primary Education



#### Christ the King (ssid\_SS0106\_0002) Central Equatoria, Yei



Distance from main water source

#### >20 min walking

Water fit for human drinking

Yes

People feel safe collecting water

Yes



% collapsed or in danger of shelters\*

#### Unknown Not reported

Average occupants

Unknown Not reported

Market access (NFIs)

No



Conditions of most latrines

#### Not so good

Evidence of open defecation

No

Hygiene promotion campaign

Yes



Access to food

#### Yes offsite

Frequency of food assistance

#### Unknown

Not reported

Market access (food)

Yes



Separate male / female latrines

No

Toilets / bathrooms lock from inside

No

Lighting around all toilets / bathrooms

No



Access to health facility

#### Yes

Distance from health facility

#### Mobile clinic / HEW

Exclusion from health services

None



Security provided at location

#### Yes

Common conflict-related incidents

#### Yes

Areas avoided by women / girls

Yes



Access to primary education

#### Yes

Distance to nearest education facility

3-5 km

% children attending primary education

51-75%

\*The share of collapsed and in danger of collapse shelters in the figure above refers to IDP/returnee shelters only.

#### **WASH**

Connections to functioning pipelines: No

Main water purification method: **Tablets** 

Main water source for cooking / washing: Hand Pumps Main water source for drinking: Hand Pumps

No. functioning boreholes: Non-functioning: 5

Complaints about drinking water quality: Main problem with water: Taste

Type of toilet: Latrines No. garbage disposal points: NA

Main garbage disposal method: Burning

Is solid waste a problem? No

Food

Groups struggling most with food access: IDPs, Returnees, Host, community

Bought with cash from market Main source of food:

NA

#### Shelter / NFIs

Main shelter type: Tukul

Shelter materials available in nature: Poles, Rope, Grass Shelter mat. available from local market: Poles, Rope, Grass

Three most needed NFIs:

Emergency shelter kits, Kitchen sets, Bedding sets



## Jigomoni

SOUTH SUDAN

2018-11-16

Location SSID: ssid\_SS0106\_0005

Postcode: SS010605

Accessibility: Accessible by car

Community Leader: Yes

Registration: Yes, paper-based

Who is being registered: IDPs, returnees and host community

Date of arrival of first IDP group:

Have the IDPs been displaced previously?

76% **IDPs** 24% Returnees

Date of arrival of last IDP group:

No. IDPs: 2113 Households: 1301

Reason for displacement: Conflict

Origin of largest IDP group: Central Equatoria, Yei Origin of 2<sup>nd</sup> largest IDP group: Central Equatoria, Yei



Female Male

Mobility (IDPs)

Three main reasons preventing the majority of IDPs from returning:

Lack of food, House damaged/destroyed, No livelihood

#### Mobility (returnees)

Date of return of first returnee group: 2017-12-14 Date of return of last returnee group: 2018-11-16

Are there people displaced from this village / neighbourhood who have not returned yet?

2016-07-03

#### Special needs

No. pregnant women: 76 No. breastfeeding mothers: 119

Total number of individuals with special needs: 689

Special needs include pregnant and breastfeeding women, separated, orphaned and unaccompanied children, persons with mental or physical disabilities, persons with chronic diseases or serious medical conditions and old people without caregivers.

#### **Protection**

Main security provider in the village / neighbourhood: Community Leaders

#### Health

Main provider: NGO/INGO Most common concern: Malaria

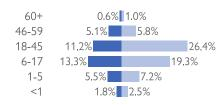
#### Education

Type of facility: Formal Primary Education

Availability of learning supplies: Yes Availability of teachers: Yes

#### No. returnees: 667 Households: 193

Reason for displacement: Conflict Origin of largest retunee group: Central Equatoria, Yei







#### Jigomoni (ssid\_SS0106\_0005) Central Equatoria, Yei



Distance from main water source

#### >20 min walking

Water fit for human drinking

Yes

People feel safe collecting water

Yes



% collapsed or in danger of shelters\*

## Unknown Not reported

Average occupants

#### Unknown Not reported

Market access (NFIs)

No



Conditions of most latrines

#### Not so good

Evidence of open defecation

No

Hygiene promotion campaign

Yes



Access to food

#### Yes offsite

Frequency of food assistance

#### Unknown

Not reported

Market access (food)

Yes



Separate male / female latrines

No

Toilets / bathrooms lock from inside

No

Lighting around all toilets / bathrooms

No



Access to health facility

#### Yes

Distance from health facility

#### Mobile clinic / HEW

Exclusion from health services

None



Security provided at location

#### Yes

Common conflict-related incidents

Yes

Areas avoided by women / girls

Yes



Access to primary education

#### Yes

Distance to nearest education facility

3-5 km

% children attending primary education

>75%

\*The share of collapsed and in danger of collapse shelters in the figure above refers to IDP/returnee shelters only.

#### **WASH**

Connections to functioning pipelines: No

Main water purification method: Tablets

Main water source for cooking / washing: Hand Pumps
Main water source for drinking: Hand Pumps

No. functioning boreholes: 8 Non-functioning: 4

Complaints about drinking water quality: Yes

Main problem with water: Insufficient amount

Type of toilet: Latrines No. garbage disposal points: NA

Main garbage disposal method: Burning Is solid waste a problem? Yes

#### Shelter / NFIs

Main shelter type: Tukul

Shelter materials available in nature: Poles, Rope, Grass Shelter mat. available from local market: Poles, Rope, Grass

Three most needed NFIs:

Emergency shelter kits, Kitchen sets, Bedding sets

#### Food

Groups struggling most with food access:

IDPs, Returnees, Host, community

Main source of food: Cultivation/Sale of livestock

## SOUTH SUDAN

# Central Equatoria

### Luzira

Location SSID: ssid SS0106 0011

Postcode: SS010605

Accessibility: Accessible by car

Community Leader: Yes

Registration: Yes, paper-based

Who is being registered: IDPs and returnees

71,5% **IDPs** 28.5% Returnees

No. IDPs: 1816 Households: 719

Reason for displacement: Conflict

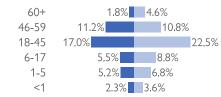
Origin of largest IDP group: Central Equatoria, Lainya Origin of 2<sup>nd</sup> largest IDP group: Central Equatoria, Yei



Female Male

#### No. returnees: 725 Households: 213

Reason for displacement: Conflict Origin of largest retunee group: Central Equatoria, Yei



Female Male

#### Mobility (IDPs)

Date of arrival of first IDP group: Date of arrival of last IDP group: 2017-08-18 2018-11-14

Have the IDPs been displaced previously?

Three main reasons preventing the majority of IDPs from returning:

Lack of food, House damaged/destroyed, Lack of safety

#### Mobility (returnees)

Date of return of first returnee group: 2017-12-21 Date of return of last returnee group: 2018-11-14

Are there people displaced from this village / neighbourhood who have not returned yet? Yes

#### Special needs

No. pregnant women: 204 No. breastfeeding mothers: 393

Total number of individuals with special needs: 2150

Special needs include pregnant and breastfeeding women, separated, orphaned and unaccompanied children, persons with mental or physical disabilities, persons with chronic diseases or serious medical conditions and old people without caregivers.

#### **Protection**

Main security provider in the village / neighbourhood: Community Leaders

#### Health

Most common concern: Cough Main provider: Government

#### Education

Type of facility: Formal Primary Education



#### Luzira (ssid\_SS0106\_0011) Central Equatoria, Yei



Distance from main water source

#### >20 min walking

Water fit for human drinking

## Unknown Not reported

People feel safe collecting water

Yes



% collapsed or in danger of shelters\*

## Unknown Not reported

Average occupants

#### Unknown

Not reported

Market access (NFIs)

No



Conditions of most latrines

#### Not so good

Evidence of open defecation

#### No

Hygiene promotion campaign

Yes



Access to food

#### Yes offsite

Frequency of food assistance

#### Unknown

Not reported

Market access (food)

Yes



Separate male / female latrines

#### No

Toilets / bathrooms lock from inside

#### No

Lighting around all toilets / bathrooms

No



Access to health facility

#### Yes

Distance from health facility

#### Off-site (>3 km)

Exclusion from health services

None



Security provided at location

#### Yes

Common conflict-related incidents

#### Yes

Areas avoided by women / girls

Yes



Access to primary education

#### Yes

Distance to nearest education facility

3-5 km

% children attending primary education

**51-75**%

\*The share of collapsed and in danger of collapse shelters in the figure above refers to IDP/returnee shelters only.

#### **WASH**

Connections to functioning pipelines: No

Main water purification method: Tablets

Main water source for cooking / washing: Hand Pumps
Main water source for drinking: Hand Pumps

No. functioning boreholes: 4 Non-functioning: 3

Complaints about drinking water quality: Yes

Main problem with water: Insufficient amount

Type of toilet: Latrines No. garbage disposal points: NA

Main garbage disposal method: Burning Is solid waste a problem? No

#### Shelter / NFIs

Main shelter type: Tukul

Shelter materials available in nature: Poles, Rope, Grass Shelter mat. available from local market: Poles, Rope, Grass

Three most needed NFIs:

Emergency shelter kits, Hygiene kits, Adult Clothing

#### Food

Groups struggling most with food access:

IDPs, Returnees, Host, community

Main source of food: Cultivation/Sale of livestock

## Central Equatoria

### Merkule

IOM DISPLACEMENT TRACKING MATRIX SOUTH SUDAN

Location SSID: ssid\_SS0106\_0012

Postcode: SS010605

Accessibility: Accessible by car

Community Leader: Yes

Registration: Yes, paper-based

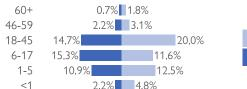
Who is being registered: IDPs, returnees and host community



No. IDPs: 1078 Households: 726

Reason for displacement: Conflict

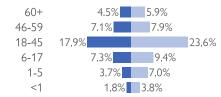
Origin of largest IDP group: Central Equatoria, Yei Origin of 2<sup>nd</sup> largest IDP group: Central Equatoria, Yei



Female Male

No. returnees: 758 Households: 257

Reason for displacement: Conflict Origin of largest retunee group: Central Equatoria, Yei



Female Male

#### Mobility (IDPs)

Date of arrival of first IDP group: 2016-07-23 Date of arrival of last IDP group: 2018-11-17

Have the IDPs been displaced previously?

Three main reasons preventing the majority of IDPs from returning:

Accessibility, Lack of food, No livelihood

#### Mobility (returnees)

Date of return of first returnee group: 2017-12-20 Date of return of last returnee group: 2018-11-17

Are there people displaced from this village / neighbourhood who have not returned yet? Yes

#### Special needs

No. pregnant women: 103 No. breastfeeding mothers: 159

Total number of individuals with special needs: 722

Special needs include pregnant and breastfeeding women, separated, orphaned and unaccompanied children, persons with mental or physical disabilities, persons with chronic diseases or serious medical conditions and old people without caregivers.

#### **Protection**

Main security provider in the village / neighbourhood: Local Authorities

#### Health

Most common concern: Respiratory infections Main provider: Government

#### **Education**

Type of facility: Formal Primary Education



#### Merkule (ssid\_SS0106\_0012) Central Equatoria, Yei



Distance from main water source

#### <20 min walking

Water fit for human drinking

Yes

People feel safe collecting water

Yes



% collapsed or in danger of shelters\*

## Unknown Not reported

Average occupants

#### Unknown

Not reported

Market access (NFIs)

No



Conditions of most latrines

#### Not so good

Evidence of open defecation

No

Hygiene promotion campaign

Yes



Access to food

#### Yes offsite

Frequency of food assistance

#### Unknown

Not reported

Market access (food)

Yes



Separate male / female latrines

No

Toilets / bathrooms lock from inside

No

Lighting around all toilets / bathrooms

No



Access to health facility

#### Yes

Distance from health facility

Off-site (>3 km)

Exclusion from health services

None



Security provided at location

#### Yes

Common conflict-related incidents

No

Areas avoided by women / girls

Yes



Access to primary education

#### Yes

Distance to nearest education facility

3-5 km

% children attending primary education

**51-75**%

\*The share of collapsed and in danger of collapse shelters in the figure above refers to IDP/returnee shelters only.

#### **WASH**

Connections to functioning pipelines: No

Main water purification method: Tablets

Main water source for cooking / washing: Hand Pumps
Main water source for drinking: Hand Pumps

No. functioning boreholes: 5 Non-functioning: 7

Complaints about drinking water quality: Ye

Main problem with water: Long queue

Type of toilet: Latrines No. garbage disposal points: NA

Main garbage disposal method: Burning Is solid waste a problem? Yes

#### Shelter / NFIs

Main shelter type: Tukul

Shelter materials available in nature: Poles, Rope, Grass Shelter mat. available from local market: Poles, Rope, Grass

Three most needed NFIs:

Emergency shelter kits, Kitchen sets, Child Clothing

#### Food

Groups struggling most with food access:

IDPs, Returnees, Host, community

Main source of food: Bought with cash from market

## Central Equatoria

### S.P.C Lomuku

SOUTH SUDAN

Location SSID: ssid\_SS0106\_0014

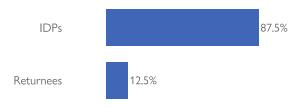
Postcode: SS010605

Accessibility: Accessible by car

Community Leader: Yes

Registration: Yes, paper-based

Who is being registered: IDPs, returnees and host community



No. IDPs: 1586 Households: 347

Reason for displacement: Conflict

Origin of largest IDP group: Central Equatoria, Yei Origin of 2<sup>nd</sup> largest IDP group: Central Equatoria, Yei

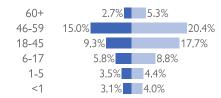
60+ 0.8% 1.7% 46-59



Female Male

No. returnees: 226 Households: 138

Reason for displacement: Conflict Origin of largest retunee group: Central Equatoria, Yei





Mobility (IDPs)

Date of arrival of first IDP group: 2016-07-25

Date of arrival of last IDP group:

2018-11-20

Have the IDPs been displaced previously?

Three main reasons preventing the majority of IDPs from returning:

Lack of food, House damaged/destroyed, Lack of safety

Mobility (returnees)

Date of return of first returnee group: 2017-12-18

Date of return of last returnee group: 2018-11-20

Are there people displaced from this village / neighbourhood who have not returned yet?

Special needs

No. pregnant women:

53

No. breastfeeding mothers:

120

Total number of individuals with special needs:

297

Special needs include pregnant and breastfeeding women, separated, orphaned and unaccompanied children, persons with mental or physical disabilities, persons with chronic diseases or serious medical conditions and old people without caregivers.

**Protection** 

Main security provider in the village / neighbourhood: Military

Health

Most common concern: Malaria Main provider: NGO/INGO

Education

Type of facility: Formal Primary Education



#### S.P.C Lomuku (ssid\_SS0106\_0014) Central Equatoria, Yei



Distance from main water source

#### >20 min walking

Water fit for human drinking

#### Yes

People feel safe collecting water

Yes



% collapsed or in danger of shelters\*

## Unknown Not reported

Average occupants

#### Unknown

Not reported

Market access (NFIs)

No



Conditions of most latrines

#### Not so good

Evidence of open defecation

#### Yes

Hygiene promotion campaign

Yes



Access to food

#### Yes offsite

Frequency of food assistance

#### Unknown

#### Not reported

Market access (food)

Yes



Separate male / female latrines

#### Yes

Toilets / bathrooms lock from inside

#### No

Lighting around all toilets / bathrooms

No



Access to health facility

#### Yes

Distance from health facility

#### Off-site (<3 km)

Exclusion from health services

None



Security provided at location

#### Yes

Common conflict-related incidents

#### Yes

Areas avoided by women / girls

Yes



Access to primary education

#### Yes

Distance to nearest education facility

#### 1-2 km

% children attending primary education

51-75%

\*The share of collapsed and in danger of collapse shelters in the figure above refers to IDP/returnee shelters only.

#### **WASH**

Connections to functioning pipelines: No

Main water purification method: Tablets

Main water source for cooking / washing: Hand Pumps
Main water source for drinking: Hand Pumps

No. functioning boreholes: 14 Non-functioning: 2

Complaints about drinking water quality: Yes

Main problem with water: Odor/smell

Type of toilet: Latrines No. garbage disposal points: NA

Main garbage disposal method: Burning Is solid waste a problem? No

#### Shelter / NFIs

Main shelter type: Tukul

Shelter materials available in nature: Poles, Rope, Grass Shelter mat. available from local market: Poles, Rope, Grass

Three most needed NFIs:

Emergency shelter kits, Kitchen sets, Bedding sets

#### Food

Groups struggling most with food access:

IDPs, Returnees, Host, community

Main source of food: Bought with cash from market

## Central Equatoria

## Sobe



2018-11-19

Location SSID: ssid SS0106 0015

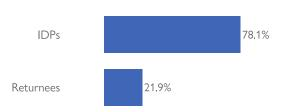
Postcode: SS010605

Accessibility: Accessible by car

Community Leader: Yes

Registration: Yes, paper-based

Who is being registered: IDPs and returnees

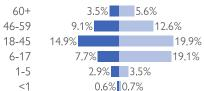


Date of arrival of last IDP group:

No. IDPs: 1011 Households: 289

Reason for displacement: Conflict

Origin of largest IDP group: Central Equatoria, Yei Origin of 2<sup>nd</sup> largest IDP group: Central Equatoria, Yei

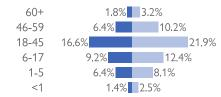


Female Male

0.6% 0.7%

No. returnees: 283 Households: 81

Reason for displacement: Conflict Origin of largest retunee group: Central Equatoria, Yei



Female Male

Mobility (IDPs)

Date of arrival of first IDP group: 2018-07-26

Have the IDPs been displaced previously?

Three main reasons preventing the majority of IDPs from returning:

Lack of food, Lack of safety, No livelihood

Mobility (returnees)

Date of return of first returnee group: 2017-12-20 Date of return of last returnee group: 2018-11-19

Are there people displaced from this village / neighbourhood who have not returned yet? Yes

Special needs

No. pregnant women: 63 No. breastfeeding mothers: 489

Total number of individuals with special needs: 1302

Special needs include pregnant and breastfeeding women, separated, orphaned and unaccompanied children, persons with mental or physical disabilities, persons with chronic diseases or serious medical conditions and old people without caregivers.

**Protection** 

Main security provider in the village / neighbourhood: Community Leaders

Health

Most common concern: Malaria Main provider: NGO/INGO

Education

Type of facility: Formal Primary Education



#### Sobe (ssid\_SS0106\_0015) Central Equatoria, Yei



Distance from main water source

#### >20 min walking

Water fit for human drinking

## Unknown Not reported

People feel safe collecting water

Yes



% collapsed or in danger of shelters\*

## Unknown Not reported

Average occupants

#### Unknown Not reported

Market access (NFIs)

Yes



Conditions of most latrines

#### Not so good

Evidence of open defecation

#### No

Hygiene promotion campaign

No



Access to food

#### Yes offsite

Frequency of food assistance

#### Unknown

#### Not reported

Market access (food)

Yes



Separate male / female latrines

#### No

Toilets / bathrooms lock from inside

#### No

Lighting around all toilets / bathrooms

No



Access to health facility

#### Yes

Distance from health facility

#### Off-site (>3 km)

Exclusion from health services

None



Security provided at location

#### Yes

Common conflict-related incidents

#### No

Areas avoided by women / girls

No



Access to primary education

#### Yes

Distance to nearest education facility

#### 1-2 km

% children attending primary education

>75%

\*The share of collapsed and in danger of collapse shelters in the figure above refers to IDP/returnee shelters only.

#### **WASH**

Connections to functioning pipelines: Yes

Main water purification method: Tablets

Main water source for cooking / washing: Hand Pumps
Main water source for drinking: Hand Pumps

No. functioning boreholes: 6 Non-functioning: 1

Complaints about drinking water quality: Yes

Main problem with water: Insufficient amount

Type of toilet: Latrines No. garbage disposal points: NA

Main garbage disposal method: Burning Is solid waste a problem? Yes

#### Shelter / NFIs

Main shelter type: Tukul

Shelter materials available in nature: Poles, Rope, Grass Shelter mat. available from local market: Poles, Rope, Grass

Three most needed NFIs:

Kitchen sets, Bedding sets, Hygiene kits

#### Food

Groups struggling most with food access:

IDPs, Returnees, Host, community

Main source of food: Cultivation/Sale of livestock



## St Peter Area

IOM DISPLACEMENT TRACKING MATRIX SOUTH SUDAN

Location SSID: ssid\_SS0106\_0016

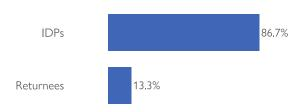
Postcode: SS010605

Accessibility: Accessible by car

Community Leader: Yes

Registration: Yes, paper-based

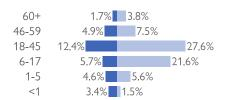
Who is being registered: IDPs and returnees



No. IDPs: 1512 Households: 432

Reason for displacement: Conflict

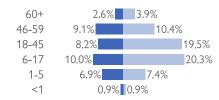
Origin of largest IDP group: Central Equatoria, Yei Origin of 2<sup>nd</sup> largest IDP group: Central Equatoria, Yei



Female Male

## No. returnees: 231 Households: 66

Reason for displacement: Conflict Origin of largest retunee group: Central Equatoria, Yei



Female Male

#### Mobility (IDPs)

Date of arrival of first IDP group: 2016-07-29 Date of arrival of last IDP group: 2018-11-17

Have the IDPs been displaced previously?

Three main reasons preventing the majority of IDPs from returning:

Lack of food, House damaged/destroyed, Lack of safety

#### Mobility (returnees)

Date of return of first returnee group: 2017-12-18 Date of return of last returnee group: 2018-11-17

Are there people displaced from this village / neighbourhood who have not returned yet? Yes

#### Special needs

No. pregnant women: 339 No. breastfeeding mothers: 421

Total number of individuals with special needs: 2964

Special needs include pregnant and breastfeeding women, separated, orphaned and unaccompanied children, persons with mental or physical disabilities, persons with chronic diseases or serious medical conditions and old people without caregivers.

#### **Protection**

Main security provider in the village / neighbourhood: Local Authorities

#### Health

Most common concern: Malaria Main provider: NGO/INGO

#### **Education**

Type of facility: Formal Primary Education



#### St Peter Area (ssid\_SS0106\_0016) Central Equatoria, Yei



Distance from main water source

#### >20 min walking

Water fit for human drinking

Yes

People feel safe collecting water

Yes



% collapsed or in danger of shelters\*

## Unknown Not reported

Average occupants

Unknown

Not reported

Market access (NFIs)

No



Conditions of most latrines

#### Not so good

Evidence of open defecation

No

Hygiene promotion campaign

Yes



Access to food

#### Yes offsite

Frequency of food assistance

#### Unknown

Not reported

Market access (food)

Yes



Separate male / female latrines

No

Toilets / bathrooms lock from inside

No

Lighting around all toilets / bathrooms

No



Access to health facility

#### Yes

Distance from health facility

Off-site (<3 km)

Exclusion from health services

None



Security provided at location

#### Yes

Common conflict-related incidents

Yes

Areas avoided by women / girls

Yes



Access to primary education

#### Yes

Distance to nearest education facility

3-5 km

% children attending primary education

51-75%

\*The share of collapsed and in danger of collapse shelters in the figure above refers to IDP/returnee shelters only.

#### **WASH**

Connections to functioning pipelines: No

Main water purification method: Tablets

Main water source for cooking / washing: Hand Pumps
Main water source for drinking: Hand Pumps

No. functioning boreholes: 8 Non-functioning: 2

Complaints about drinking water quality: Yes

Main problem with water: Insufficient amount

Type of toilet: Latrines No. garbage disposal points: NA

Main garbage disposal method: Burning Is solid waste a problem? No

#### Shelter / NFIs

Main shelter type: Tukul

Shelter materials available in nature: Poles, Rope, Grass Shelter mat. available from local market: Poles, Rope, Grass

Three most needed NFIs:

Emergency shelter kits, Kitchen sets, Adult Clothing

#### Food

Groups struggling most with food access:

IDPs, Returnees, Host, community

Main source of food: Cultivation/Sale of livestock