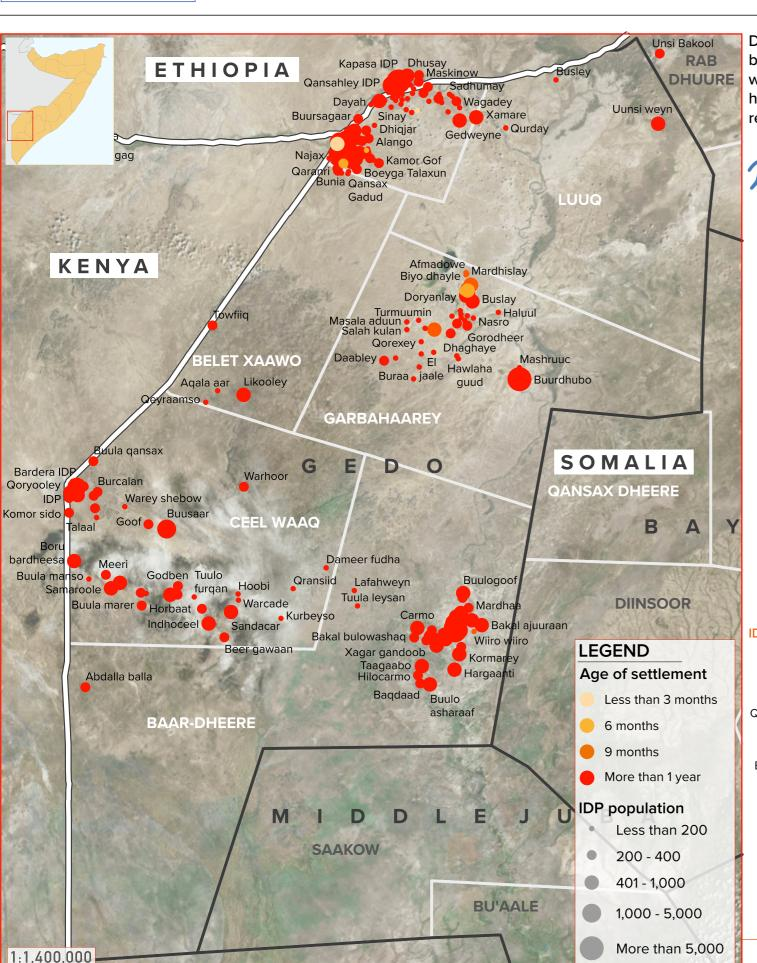


DISPLACEMENT SITUATION REPORT **GEDO REGION**



SOMALIA



Districts in the region remain as a new home to many persons affected by prolonged drought and road restrictions by extremist groups around Garbahaarey and Baardheere districts, which are key areas for pastoral communities who have since migrated to more urban locations in search of food, water and other necessity of livelihoods. There has been a reported increase, with Baardheere, Doolow and Belet Xaawo receiving the highest numbers, there are reports of movement into riverine villages due to availability of water, pasture and fodder.

168,000 Number of IDPs (rounded estimates)





Previous rounds of data collection were updated and verified between September and October 2017 through key informant interviews.

AGE DISAGGREGATION OF IDPS

Children (0-5 years)	31,101
Children (6 - 18 Years)	38,825
Adults (18 - 59 Years)	87,877
Elders (60+ years)	9,871

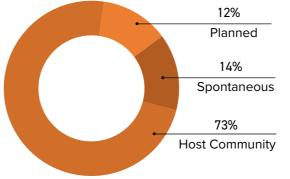
PRIORITY NEEDS

Drinking water	19%
Food	25%
NFIs /Shelter	20%
Medical services	21%
WASH	18%

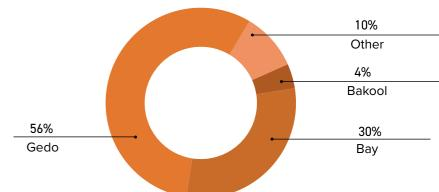
AGE OF SITE

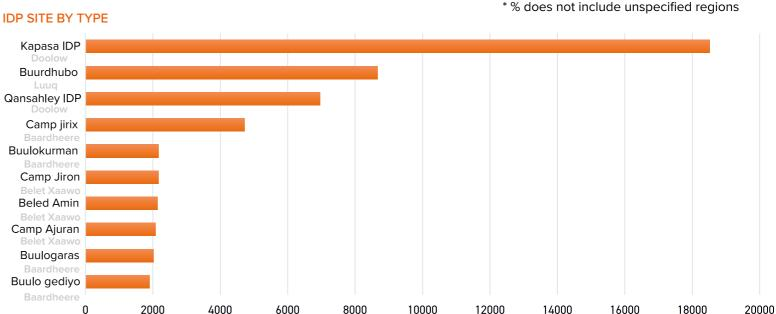
Less than 3 months	1%
6 Months	3%
9 Months	5%
More the 1 year	91%

IDP SITE BY TYPE



ORIGIN OF IDPS BY REGION*











Key Terms and Definitions available here

FOR MORE INFORMATION iomsomaliadtm@iom.int



Disclaimer: The boundaries and the names shown and the designations used on this dashboard do not imply official endorsement or acceptance by IOM

Data Source: IOM, ESRI, GADM & Digital Globe