

# **IOM BURUNDI** INTERNAL DISPLACEMENT DASHBOARD

August 2020

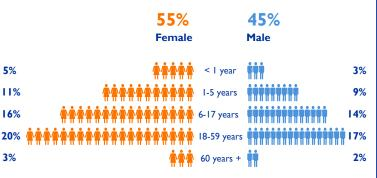


.31,336 IDPs\* 28.333 Displaced Households \*Internally Displaced Persons PRESENCE OF IDPs BY PROVINCE Kirundo Cibitoke Muvinga Kavanza Karusi Ruyigi Mwaro Gitega 5,803 Bujumbura Mairie Rutana Bujumbura Rural

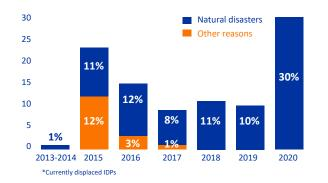
Makamba

8,001 - 15,000 3,001 - 8,000 169 - 3,000

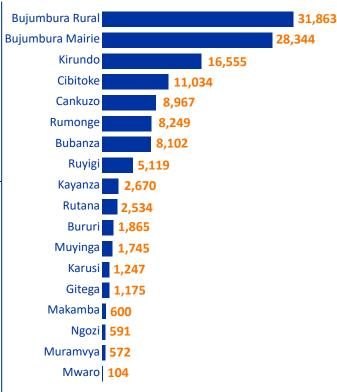




### YEAR OF DISPLACEMENT BY DISPLACEMENT **REASON\***



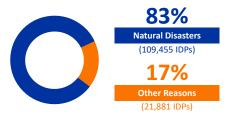
#### **PROVINCES OF ORIGIN**



#### **DISPLACEMENT REASONS**

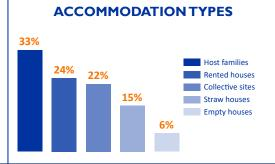
© IOM Burundi - Reference Map (August 2020)

acceptance by IOM, Source: IOM, IGEBU



## CHANGE IN NUMBER OF IDPS BY REASONS OF MOVEMENT AS COMPARED **TO PREVIOUS MONTH**





METHODOLOGY: The IOM Displacement Tracking Matrix is a comprehensive system to analyze and disseminate information to better understand the movements and needs of Internally Displaced Persons (IDPs) in Burundi. The Sub Area assessment is conducted monthly at commune level with key Informants. This assessment provide information on number of Internally Displaced Persons (IDP), their provenance, the cause and period of displacement and a list of all the collines that are hosting IDPs. This data collection is conducted by trained Burundian Red Cross volunteers.



#### INTERNATIONAL ORGANIZATION FOR MIGRATION DTMBurundi@iom.int - www.displacement.iom.int/burundi

For any information extracted from this document, whether quoted, paraphrased or used in any way, the source must be mentioned as follows: "Source: International Organization for Migration [August 2020], Displacement Tracking Matrix(DTM)". The data were collected in the period between 9 and 26 August 2020.







Swiss Agency for Development and Cooperation SDC