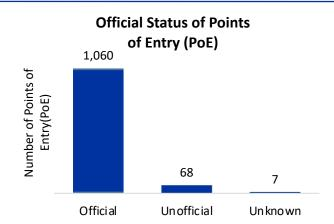
# DTM (COVID-19) Points of Entry Baseline Assessment 22 March, 2020 | Online Dashboard • dtmcovid19@iom.int



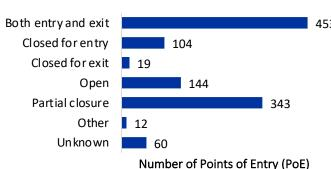
Overview: As of 22nd March 2020 (17:00 CET) data for the initial baseline assessment of Points of Entry (PoE) has been collected and processed for 73 countries/areas as follows RO Bangkok: Afghanistan, Bangladesh, Mongolia, Pakistan, Philippines; RO Brussels: Belgium, Croatia, Cyprus, Czech Republic, Denmark, France, Germany, Ireland, Italy, Lithuania, Malta, Netherlands, Norway, Portugal, San Marino, Slovak Republic, Slovenia, Spain, Switzerland, United Kingdom; RO Buenos Aires: Brazil, Peru, Bolivarian Republic of Venezuela; RO Cairo: Algeria, Egypt, Iraq, Jordan, Lebanon, Libya, Morocco, Sudan, Syrian Arab Republic, Tunisia; RO Dakar: Burkina Faso, Cameroon, Chad, Guinea, Mali, Mauritania, Nigeria, Senegal; RO Nairobi: Djibouti, Ethiopia, Rwanda, Somalia, South Sudan, Uganda; RO Pretoria: Botswana, Democratic Republic of the Congo, Madagascar, Mauritius, Namibia, South Africa; RO San José: Dominican Republic, El Salvador, Guatemala, Guyana, Honduras, Mexico; RO Vienna: Albania, Bosnia and Herzegovina, Georgia, Montenegro, North Macedonia, Serbia, Turkey, Ukraine and Kosovo (UN SCR 1244).

The PoE Baseline database contains information on **1,135** points of entry. These consist of **214** airports, **76** internal transit points, **682** land border points and **163** sea border points. Of the **1,135** PoEs assessed, **991** (87%) have some form of restriction placed upon them, **453** were being fully closed for entry and exit and **343** partially closed. Of the assessed PoE's, **93%** were reported to be official points of entry. The most commonly imposed restriction period spanned between **14 days to one month** (53% of all PoEs). Of the **467** PoE's imposing some form of health restriction, **40%** are reportedly conducting routine health screenings, and a further **25%** have COVID-19 specific screening activities ongoing.

This information is collected through IOM offices and networks and all information presented is from the PoE Baseline database and is subject to change with time. For most up to date updates, visit: <a href="https://migration.iom.int/">https://migration.iom.int/</a> Maps Available at: <a href="https://migration.iom.int/">Africa, Americas, Europe, Middle East & Asia</a>



## Operational Status of Points of Entry (PoE)



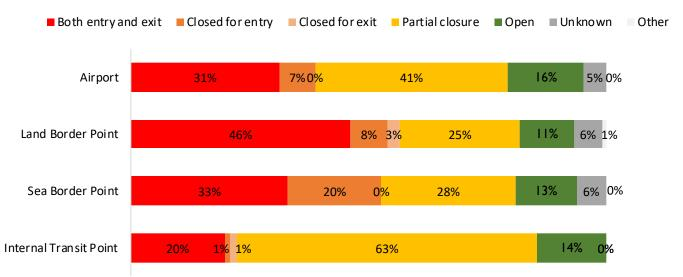
Number of PoE	1135			
PoE that have some kind of restriction	991			
Closed for entry	104			
Closed for exit	19			
Closed for both	453			
Partially closed	343			
Most common restriction type	Movement Restriction to this location			
Most common medical measures	Routine Health Screening			
Most affected population category	Regular Traveller			

List of countries and areas where all PoE are closed					
South Africa					
San Marino					
Peru					
North Macedonia					
Mongolia					
Mali					
Madagascar					
Dominican Republic					
Guyana					
Ethiopia					
El Salvador					
Kosovo (SCR 1244)					

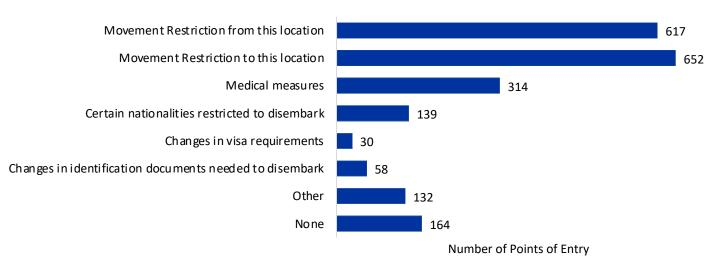
The designations employed and the presentation of the material in this publication do not imply the expression of any opinion whatsoever on the part of United Nations concerning the legal status of any country, territory, city or area or of its authorities, or concerning the delimitation of its frontiers or boundaries. "Territories" include territories, areas, overseas dependencies and other jurisdictions of similar status.



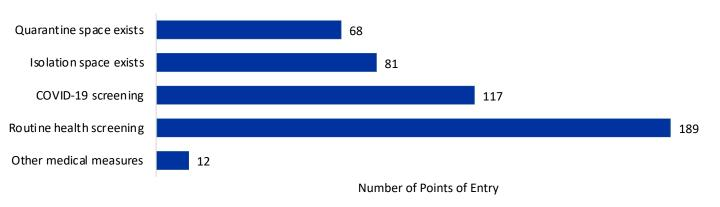
## Operational Status of Points of Entry (PoE) by classification



## Type of Restrictions / Measures Imposed (Multi-choices question)

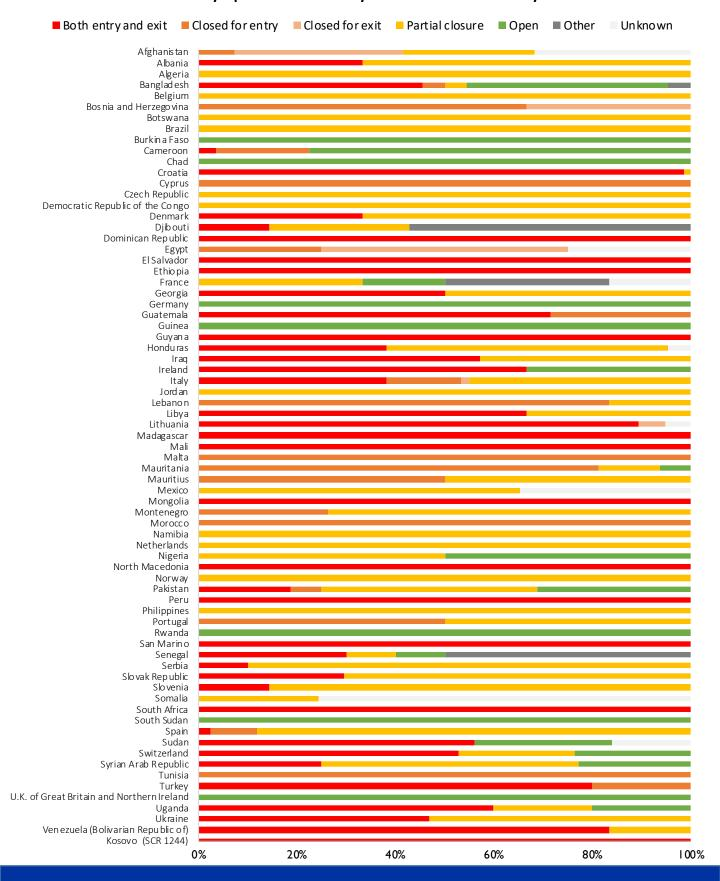


## Type of Medical Measures in place (Multi-choices question)

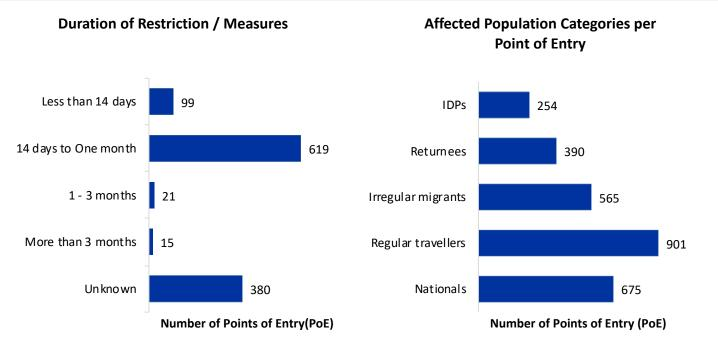




#### Points of Entry Operational Status by classification and country & areas







**Description and Objective**: The current outbreak of COVID-19 has affected global mobility in the form of various travel disruptions, restrictions and blockages. To better understand how COVID-19 affects global mobility, DTM is developing a global mobility database mapping the locations, status and different restrictions of Points of Entry (PoE), globally. These include airports, land border crossing points, sea border crossing points, internal transit points and areas of interest. This information is meant to serve IOM member states, IOM and its UN partner agencies, as well as voluntary partner agencies in responding adequately and in a target manner to the current crisis and to the eventual transition to a regular operation mode once the acute phase of the corona virus crisis is over. The information gathered should especially be useful to help States, the UN and other stakeholder to address specific needs faced by migrants and mobile populations during the crisis affected by the global mobility restrictions. To better understand the types and complexity of mobility restrictions being put in place, the DTM has developed the following methodology.

**Methodology:** DTM utilizes in-country expertise of IOM offices around the world to collect relevant information in a systematic and structured approach. Data is collected for following observation points:

- Points of entry and exit (airports, land borders and seaport)
- Transit points (in country locations on crossroads between cities and regions)
- Areas (regions or cities in the country)

For each of the observation point data is collected on:

- Type of restriction,
- Measures applied and time,
- Population category that might be affected from the measures.



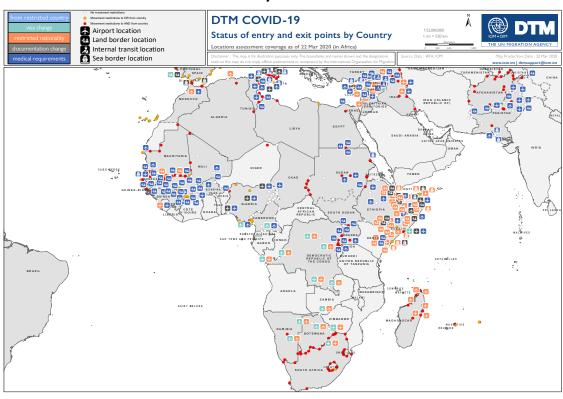
### Points of Entry Operational Status by classification and country

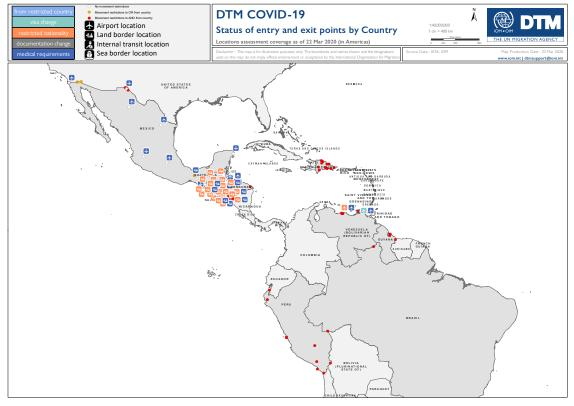
Country	Both entry and exit	Closed for entry	Closed for exit	Partial closure	Open	Other	Unknown	Grand Total
Afghanistan	2	3	14	11 4			13	41 6
Albania	2			1				1
Algeria Bangladesh	10	1		1	9	1		22
Belgium	10	1		1	9	1		1
Bosnia and Herzegovina		2	1	1				3
Botswana		2	-	5				5
Brazil				1				1
Burkina Faso				-	16			16
Cameroon	2	11			45			58
Chad					1			1
Croatia	71			1				72
Cyprus		3						3
Czech Republic				1				1
Democratic Republic of the Congo				6				6
Denmark	1			2				3
Djibouti	1			2		4		7
Dominican Republic	12							12
Egypt		1	2				1	4
El Salvador	8							8
Ethiopia	13							13
France				2	1	2	1	6
Georgia	3			3				6
Germany					2			2
Guatemala	10	4						14
Guinea					1			1
Guyana	3							3
Honduras	8			12			1	21
Iraq	4			3				7
Ireland	2				1			3
Italy	23	9	1	27				60
Jordan				1				1
Lebanon		5		1				6
Libya	4			2				6
Lithuania	17		1				1	19
Madagascar	6							6
Mali	24							24
Malta		1						1
Mauritania		39		6	3			48
Mauritius		2		2				4
Mexico				15			8	23
Mongolia	32							32
Montenegro		5		14				19
Morocco		1						1
Namibia				1				1
Netherlands				1				1
Nigeria				3	3			6
North Macedonia	18							18
Norway				3				3
Pakistan	3	1		7	5			16
Peru	10							10
Philippines				44				44
Portugal		2		2				4
Rwanda					1			1
San Marino	1							1
Senegal	3			1	1	5		10
Serbia	1			9				10
Slovak Republic	5			12				17
Slovenia	1			6				7
Somalia	0-			10			31	41
South Africa	37							37
South Sudan				-	2			2
Spain	1	4		37	_			42
Sudan	14				7		4	25
Switzerland	18			8	8			34
Syrian Arab Republic	11	-		23	10			44
Tunisia	40	7						7
Turkey	12	3			2.0			15
U.K. of Great Britain and Northern Ireland					26			26
Uganda	6			2	2			10
Ukraine	43			49				92
Venezuela (Bolivarian Republic of)	5			1				6
Kosovo (SCR 1244)	8							8



## **Status Of Entry And Exit Points By Country**

## Africa / Americas







# **Status Of Entry And Exit Points By Country**

**Europe / Middle East & Asia DTM COVID-19** Airport location
Land border location Status of entry and exit points by Country Internal transit location Sea border location RUSSIAN FEDERATION RUP 🛅 🔠 **DTM COVID-19** Airport location Status of entry and exit points by Country Land border location Internal transit location Sea border location RUSSIAN IRAN (ISLAM)