

WEEKLY DISPLACEMENT SNAPSHOT 06



10 Oct 2023

Displacement Data Reporting Date: 5 October 2023 | Mixed Cross-Border Movement Reporting Date: 08 October 2023



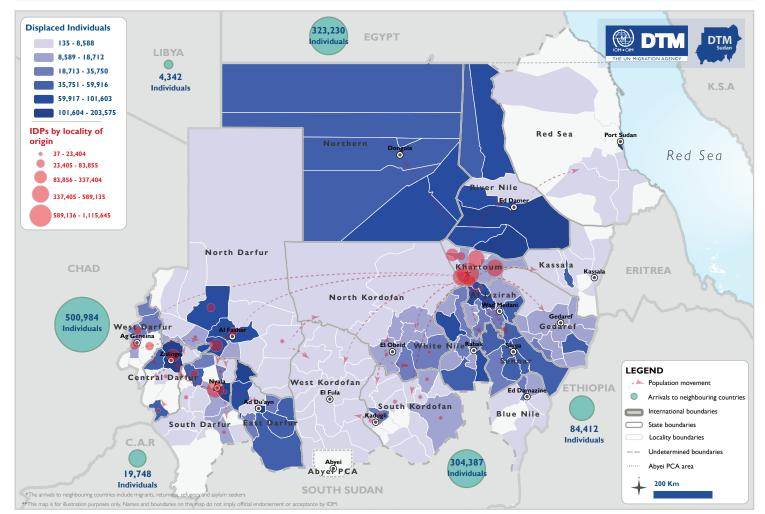
Overview

From 15 April 2023, armed clashes erupted between the Sudanese Armed Forces (SAF) and the Rapid Support Forces (RSF). As a result of the military clashes, DTM Sudan estimates that 4,551,795 Individuals (907,833 Households) have been recently internally displaced. The IDP caseload has been observed in 4,647 locations across all of Sudan's 18 states.*

The highest proportions of IDPs have been observed in River Nile (12.66%), South Darfur (11.19%), East Darfur (11.01%), Aj Jazirah (8.07%), Northern (7.97%), and North Darfur (7.37%). Field teams report that the IDPs observed were originally displaced from eight states. The majority (3,120,044 IDPs, 68.55%) have been reportedly displaced from Khartoum state; followed by South Darfur

(14.58%), North Darfur (7.97%), Central Darfur (3.99%), West Darfur (3.75%), South Kordofan (0.72%), North Kordofan (0.43%), and Aj Jazirah (0.01%). DTM Sudan also estimates that approximately 2.63% of the IDP caseload are non-Sudanese nationals.

In addition to the internal displacement, the conflict in Sudan has caused the Mixed Cross-Border Movements of 1,237,103 individuals into neighbouring countries namely Egypt, Libya, Chad, Central African Republic, South Sudan and Ethiopia. 65% of arrivals tracked in those countries were Sudanese nationals and 35% estimated foreign nationals and returnees. The majority of arrivals were reported in Chad (40.5%), Egypt (26.1%),*** and South Sudan (24.6%).



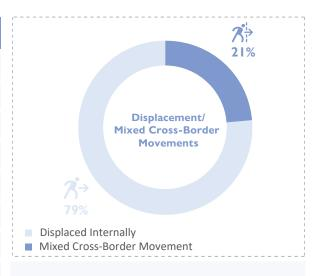
Map 1: Displacement across Sudan and into neighbouring countries since 15 April 2023.

***According to the last available update from the Ministry of Foreign Affairs as of 11 September 2023.

DTM SERVICES & CONTACTS tact IOM Sudan

^{**}Field teams collect information on the displacement of foreign nationals in Sudan regardless of whether those individuals have sought international protection or not. Due to the

Current Locations	Snapshot 5 03-Oct-23	Snapshot 6 10-Oct-23	Difference	% Total IDPs	Number of locations
Aj Jazirah	366,744	367,123	379 ↑	8.07%	1,045
Blue Nile	53,325	53,441	116 🔨	1.17%	93
Central Darfur	290,240	292,290	2,050 ↑	6.42%	17
East Darfur	500,965	501,015	50 ↑	11.01%	18
Gedaref	263,063	266,509	3,446 ↑	5.86%	205
Kassala	105,452	106,067	615 ↑	2.33%	141
Khartoum	61,975	62,575	600 ↑	1.37%	42
North Darfur	331,998	335,588	3,590 ↑	7.37%	86
North Kordofan	98,221	100,821	2,600 ↑	2.21%	355
Northern	362,478	362,978	500 ↑	7.97%	247
Red Sea	112,609	121,029	8,420 ↑	2.66%	108
River Nile	513,405	576,091	62,686 ↑	12.66%	594
Sennar	323,881	323,736	145 ↓	7.11%	211
South Darfur	506,203	509,418	3,215 ↑	11.19%	38
South Kordofan	92,269	92,611	342 ↑	2.03%	337
West Darfur	105,750	110,995	5,245 ↑	2.44%	30
West Kordofan	48,110	53,938	5,828 ↑	1.18%	406
White Nile	288,395	315,570	27,175 ↑	6.95%	674
Total	4,425,083	4,551,795	126,712	100.00%	4,647



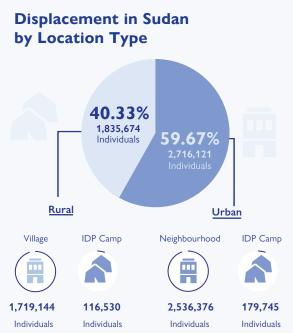
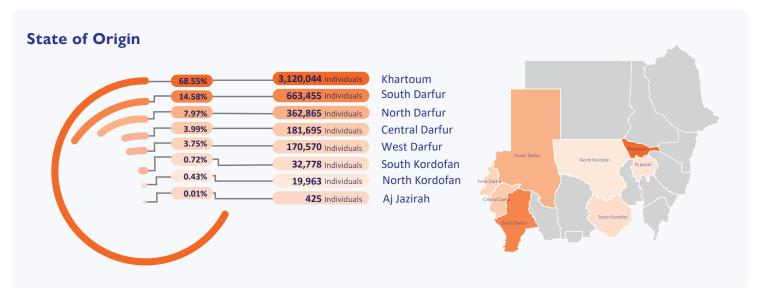


Table 1: Overview of displacement by state



Disclaimer: DTM Sudan is a suite of methodological tools which aims to track and monitor displacement. DTM collects primary data, with a focus on providing best estimates for support of the wider humanitarian community. DTM Sudan notes that military clashes remain continuous in many areas across Sudan. As such, DTM is currently collecting data through a dual combination of face-to-face and remote interviews with key informants across its network. Data on flows into neighbouring countries is based on available information from DTM flow monitoring networks and secondary sources. Figures should be treated as preliminary findings only and are subject to change via future verification exercises.

Shelter Categories (by households)

States	Camps	∳∳∱ Host Communities	Rented Accommodations	Improvised / Critical Shelters	Schools or Other Public Buildings	Open Area Informal Settlements
Aj Jazirah 72,298	-	66.96% 48,411	6.47% 4,678	0.09% 65	23.92% 17,293	2.56% 1,851
Blue Nile 10,655	-	63.14% 6,728	36.86% 3,927	-	-	-
Central Darfur 58,458	10.79% 6,306	42.50% 24,845	-	-	6.76% 3,950	39.95% 23,357
East Darfur 100,183	0.44% 444	96.76% 96,940	2.42% 2,426	-	0.38% 373	-
Gedaref 53,159	2.74% 1,457	71.52% 38,017	22.13% 11,769	-	3.60% 1,913	0.01% 3
Kassala 21,210	-	75.41% 15,995	21.74% 4,611	-	1.58% 336	1.27% 268
Khartoum 12,492	-	65.31% 8,159	30.82% 3,850	-	3.87% 483	-
North Darfur 66,987	20.60% 13,802	43.18% 28,926	-	0.07% 44	7.46% 4,998	28.69% 19,217
North Kordofan 19,668	-	94.29% 18,544	0.39% 77	0.69% 136	4.28% 841	0.35% 70
Northern 73,241	-	82.78% 60,627	6.58% 4,819	-	10.64% 7,795	-
Red Sea 24,178	-	50.69% 12,257	31.33% 7,575	-	15.29% 3,695	2.69% 651
River Nile 115,112	-	77.38% 89,079	18.06% 20,785	0.21% 240	3.01% 3,467	1.34% 1,541
Sennar 64,595	-	76.71% 49,553	20.18% 13,034	-	2.17% 1,401	0.94% 607
South Darfur 101,882	19.99% 20,364	37.71% 38,418	-	2.02% 2,060	14.25% 14,522	26.03% 26,518
South Kordofan 18,247	-	92.27% 16,836	0.28% 52	-	7.23% 1,319	0.22% 40
West Darfur 22,199	-	36.76% 8,161	-	6.46% 1,434	44.10% 9,789	12.68% 2,815
West Kordofan 10,502	-	97.86% 10,277	1.19% 125	-	0.71% 75	0.24% 25
White Nile 62,767	26.74% 16,782	52.51% 32,956	5.93% 3,725	-	13.74% 8,624	1.08% 680
GRAND TOTAL HOUSEHOLDS	59,155	604,729	81,453	3,979	80,874	77,643

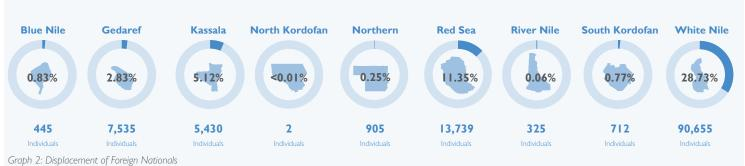
Total Households: 907,833

Displacement of Foreign Nationals within Sudan



From the total reported IDP caseload, field teams indicate that 119,748 individuals are foreign nationals (approximately 2.63% of total IDPs across Sudan). These individuals are located across Blue Nile, Gedaref, Kassala, North Kordofan, South Kordofan, Northern, Red Sea, River Nile, and White Nile states. DTM estimates that the IDP caseload in the remaining states are all Sudanese nationals. The majority of foreign nationals (90,655 IDPs) are

located in White Nile state – where they constitute 28.73% of the IDP caseload in that state. In comparison, foreign nationals constitute smaller proportions of the observed caseload in Red Sea (11.35%), Kassala (5.12%), Gedaref (2.83%), Blue Nile (0.83%), South Kordofan (0.77%), Northern (0.25%), River Nile (0.06%), and North Kordofan (<0.01%).



Note: This percentage indicates the proportion of foreign nationals among the IDP caseload observed across all 18 states.

Mixed Cross-Border Movement

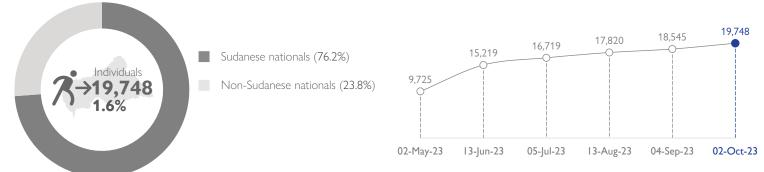


1,237,103

Mixed Cross-Border Movement

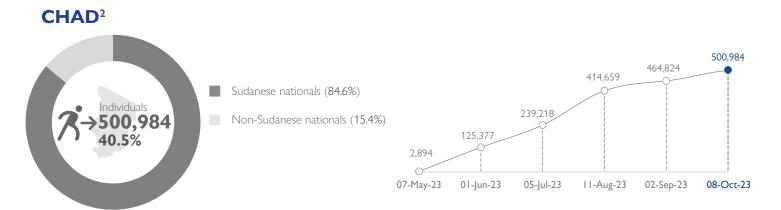
Since the onset of the conflict on April 15, 2023, DTM has noted substantial mixed cross-border movements involving both Sudanese and foreign nationals (including returnees). Field teams report that such these movements have proved challenging for communities to undertake. Security concerns, such as the both the direct implication of military clashes or following the breakdown in law and order in many areas, as well as steep fuel and transportation costs, and environmental events (for example flooding during the 2023 Rainy Season) have all impacted options for travel domestically and into neighbouring countries.

CENTRAL AFRICAN REPUBLIC



Source: IOM, UNHCR, National Commission for Refugees (CNR)

Graph 3: Timeline of Mixed Cross-Border Movement into Central African Republic

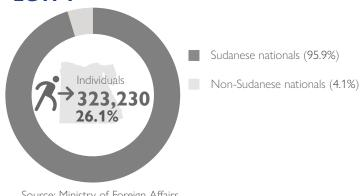


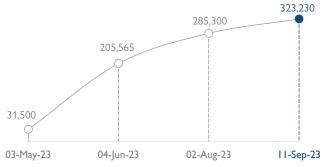
- 1. This percentage indicates the proportion of foreign nationals observed across all 18 states.
- Inis percentage indicates the proportion of foreign nationals observed across all 18 states.
 For more information on Mixed-Cross Border Movement to Chad, please visit <u>DTM Chad website</u>

Source: IOM, UNHCR

Graph 4: Timeline of Mixed Cross-Border Movement into Chad

EGYPT¹





84,412

83,388


79,340

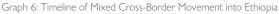
Graph 5: Timeline of Mixed Cross-Border Movement into Egypt

75,614

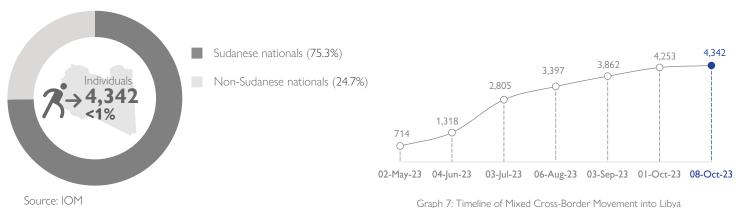
Source: Ministry of Foreign Affairs

ETHIOPIA²





LIBYA



Graph 7: Timeline of Mixed Cross-Border Movement into Libya

SOUTH SUDAN³



Graph 8: Timeline of Mixed Cross-Border Movement into South Sudan

Source: IOM, UNHCR

E-mail: dtmsudan@iom.int

t Population Movement from Sudan to the East and Horn of Africa Dashbord. e visit <u>Population Movement from Sudan to South Sudan Dashboard.</u>

