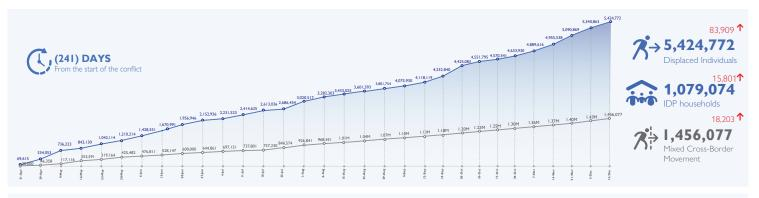
## WEEKLY DISPLACEMENT SNAPSHOT (13)



| Displacement Data Reporting Date: 6 December 2023 | Mixed Cross-Border Movement Reporting Date: 10 December 2023 12 Dec 2023



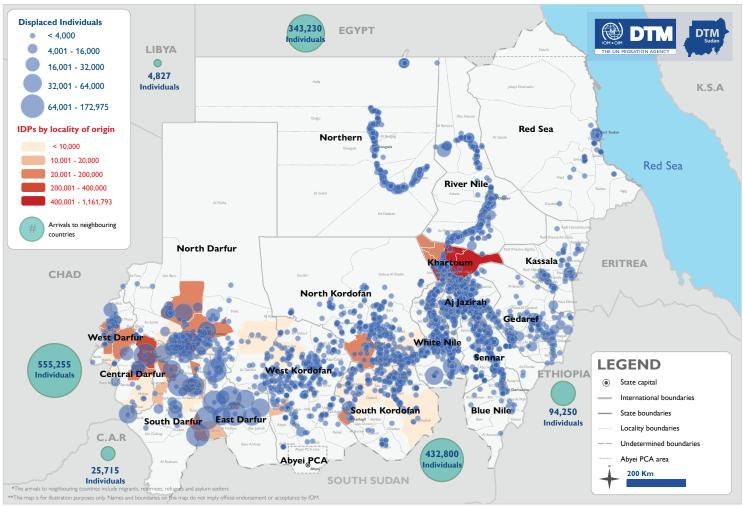
#### Overview

DTM Sudan

From 15 April 2023, armed clashes erupted between the Sudanese Armed Forces DTM Sudan also estimates that approximately 2 per cent of the IDP caseload are (SAF) and the Rapid Support Forces (RSF). As a result of the military clashes, DTM non-Sudanese nationals.\* Sudan estimates that 5,424,772 individuals (1,079,074 Households) were recently internally displaced. The internally displaced persons (IDP) caseload has been observed in 5,939 locations across all of Sudan's 18 states.\* The highest proportions of IDPs have been namely: observed across South Darfur (13%), River Nile (11%), East Darfur (11%), Aj Jazirah (9%), and North Darfur (8%).

Field teams reported that the IDPs were reportedly displaced from eleven states. The majority (3,503,972, 65%) have been reportedly displaced from Khartoum state; followed by South Darfur (16%), North Darfur (9%), Central Darfur (4%), West Darfur (3%), East Darfur (1%), South Kordofan (1%), North Kordofan (1%), West Kordofan (<1%), White Nile (<1%), and Aj Jazirah (<1%).

In addition to the internal displacement, the conflict in Sudan has caused the mixed cross border movements of 1,456,077 individuals into neighbouring countries namely: Egypt, Libya, Chad, Central African Republic, South Sudan and Ethiopia. Sixty-three per cent of arrivals tracked in those countries were Sudanese nationals and 37% estimated foreign nationals and returnees. The majority of arrivals were reported in Chad (38.1%), South Sudan (29.7%), and Egypt (23.6%).\*\*\* This product provides a brief snapshot of ongoing displacement across Sudan post-15 April 2023. For more granular information on the humanitarian and displacement context, please see DTM Sudan's DTM's Monthly Displacement Overview 03.



#### Map 1: Displacement across Sudan and into neighbouring countries since 15 April 2023.

\*The data from many locations has been gathered with the co-ordination of the Humanitarian Aid Commission.

\*\*Field teams collect information on the displacement of foreign nationals in Sudan regardless of whether those individuals have sought are registered as a refugee international

E-mail: dtmsudan@iom.int

\*\*\*According to the last available update from the Ministry of Foreign Affairs as of 19 October 2023.

https://dtm.iom.int/sudan

States of Displacement	<b>Snapshot12</b> 05-Dec-2023	<b>Snapshot13</b> 12-Dec-2023	Difference	% Total IDPs	Number of locations
Aj Jazirah	472,384	499,620	27,236↑	9%	1,391
Blue Nile	57,137	58,872	1,735 <b>个</b>	1%	93
Central Darfur	355,090	358,405	3,315 <b>个</b>	7%	20
East Darfur	603,205	603,485	280个	11%	20
Gedaref	278,216	276,496	1,720	5%	235
Kassala	118,607	120,282	1,675 <b>个</b>	2%	149
Khartoum	39,188	38,973	215↓	1%	104
North Darfur	437,538	445,883	8,345 <b>↑</b>	8%	112
North Kordofan	120,767	125,485	4,718 <b>↑</b>	2%	495
Northern	357,159	360,396	3,237↑	7%	319
Red Sea	124,265	125,117	852↑	2%	115
River Nile	612,093	615,618	3,525↑	11%	761
Sennar	348,599	348,659	60 <b>个</b>	6%	325
South Darfur	684,923	692,093	7,170 <b>↑</b>	13%	39
South Kordofan	101,903	102,833	930↑	2%	346
West Darfur	121,110	121,710	600 <b>↑</b>	2%	39
West Kordofan	74,904	95,386	20,482	2%	492
White Nile	433,775	435,459	1,684 <b>个</b>	8%	884
Total	5,340,863	5,424,772	83,909	100.00%	5,939

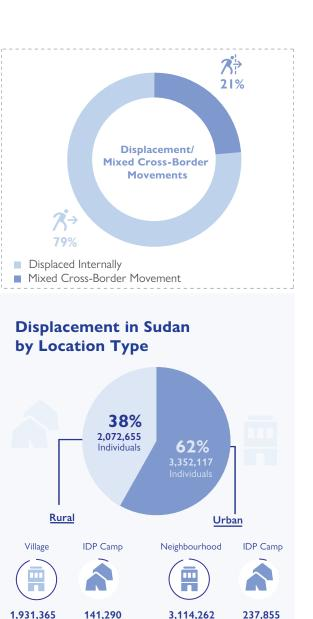
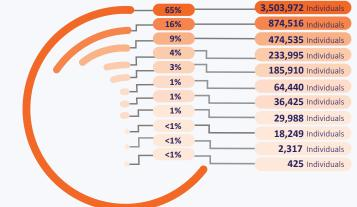


Table 1: Overview of displacement by state <sup>1</sup>

#### **States of Origin**



South Darfur North Darfur Central Darfur West Darfur East Darfur South Kordofan North Kordofan West Kordofan White Nile Aj Jazirah

Khartoum

Individuals

Individuals



https://dtm.iom.int/sudan

Individuals

Individuals

**Disclaimer:** DTM Sudan is a suite of methodological tools which aims to track and monitor displacement. DTM collects primary data, with a focus on providing best estimates to support the wider humanitarian community. DTM Sudan notes that military clashes remain continuous in many areas across Sudan. As such, DTM is currently collecting data through a dual combination of face-to-face and remote interviews with key informants across its network. Data on flows into neighbouring countries is based on available information from DTM flow monitoring networks and secondary sources. Figures should be treated as indicative, preliminary findings only and are subject to change via future verification exercises. Percentages across the report may not equal 100 per cent due to rounding.

Total may not be 100 per cent due to rounding.

```
DTM SERVICES & CONTACTS
```

### Shelter Categories (by households)

shereer earcegories (by nouscholds)									
<b>O</b> States	Camps	前 Host Communities	Rented Accommodations	Improvised / Critical Shelters	Schools or Other Public Buildings	Open Area Informal Settlements			
<b>Aj Jazirah</b> 97,165	-	68% 65,681	5% 4,759	<1% 65	26% 24,933	2% 1,727			
<b>Blue Nile</b> 11,766	-	66% 7,735	34% 4,031			-			
Central Darfur 71,681	20% 14,527	33% 23,954		2% 1,500	11% 7,600	34% 24,100			
East Darfur 120,677	<1% 500	86% 103,213	2% 2,426	2% 3,000	8% 9,978	1% 1,560			
Gedaref 55,074	3% 1,457	71% 39,200	21% 11,696	-	5% 2,648	<1% 73			
Kassala 24,063	-	75% 17,968	22% 5,381	-	2% 430	1% 284			
Khartoum 7,802	-	68% 5,311	28% 2,169		4% 322				
North Darfur 89,105	20% 17,807	43% 38,657	<1% 263	2% 1,764	10% 8,783	25% 21,831			
North Kordofan 24,485	-	94% 23,012	<1% 96	1% 149	4% 1,100	1% 128			
<b>Northern</b> 71,972	-	85% 61,312	6% 4,569	-	8% 6,091				
<b>Red Sea</b> 24,916	-	50% 12,519	33% 8,226	2% 547	12% 3,009	2% 615			
<b>River Nile</b> 122,875	-	75% 91,996	17% 21,334	<1% 261	6% 7,749	1% 1,535			
<b>Sennar</b> 69,634	÷	78% 54,429	19% 13,070		2% 1,528	1% 607			
South Darfur 138,417	18% 24,756	39% 53,706		2% 3,080	36% 49,820	5% 7,055			
South Kordofan 20,066		91% 18,274	<1% 93		6% 1,225	2% 474			
West Darfur 24,342	-	50% 12,077	-	3% 800	45% 11,034	2% 431			
West Kordofan 18,688		95% 17,751	1% 160	-	1% 659	1% 118			
White Nile 86,346	19% 16,782	60% 52,188	9% 7,728	-	10% 8,933	1% 715			
GRAND TOTAL	7% 75,829	65% 698,983	8% 86,001	1% 11,166	14% 145,842	6% 61,253			

# Total Households: 1,079,074

\*\*\* Total may not be 100 per cent due to rounding.

DTM SERVICES & CONTACTS For further information, please contact IOM Sudan

### Displacement of Foreign Nationals within Sudan



From the total reported IDP caseload, field teams indicated that 121,161 individuals are foreign nationals (approximately 2% of total IDPs across Sudan). These individuals are located across the following locations, in descending order of the number of foreign nationals: White Nile, Red Sea, Gedaref, Kassala, South Kordofan, Northern, River Nile, Blue Nile, North Kordofan, and Khartoum.

DTM estimates that the IDP caseload in the remaining states are all Sudanese nationals. The majority of foreign nationals (90,901 IDPs) are located in White Nile state - where they constitute 21 per cent of the IDP caseload in that state. In comparison, foreign nationals constitute smaller proportions of the observed caseload in Red Sea (12%), Kassala (5%), Gedaref (3%), Blue Nile (1%), South Kordofan (1%), Khartoum (1%), North Kordofan (<1%), Northern (<1%), and River Nile (<1%).



Graph 1: Displacement of Foreign Nationals Note: This percentage indicates the proportion of foreign nationals among the IDP caseload observed across all 18 states

#### Mixed Cross-Border Movement

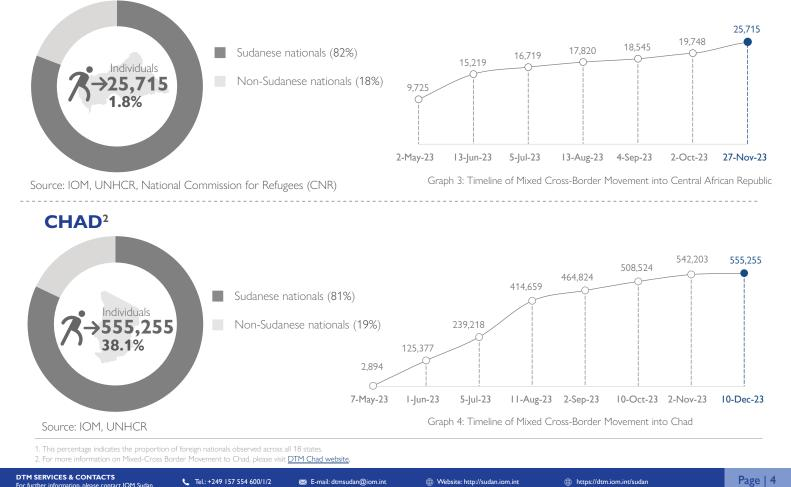


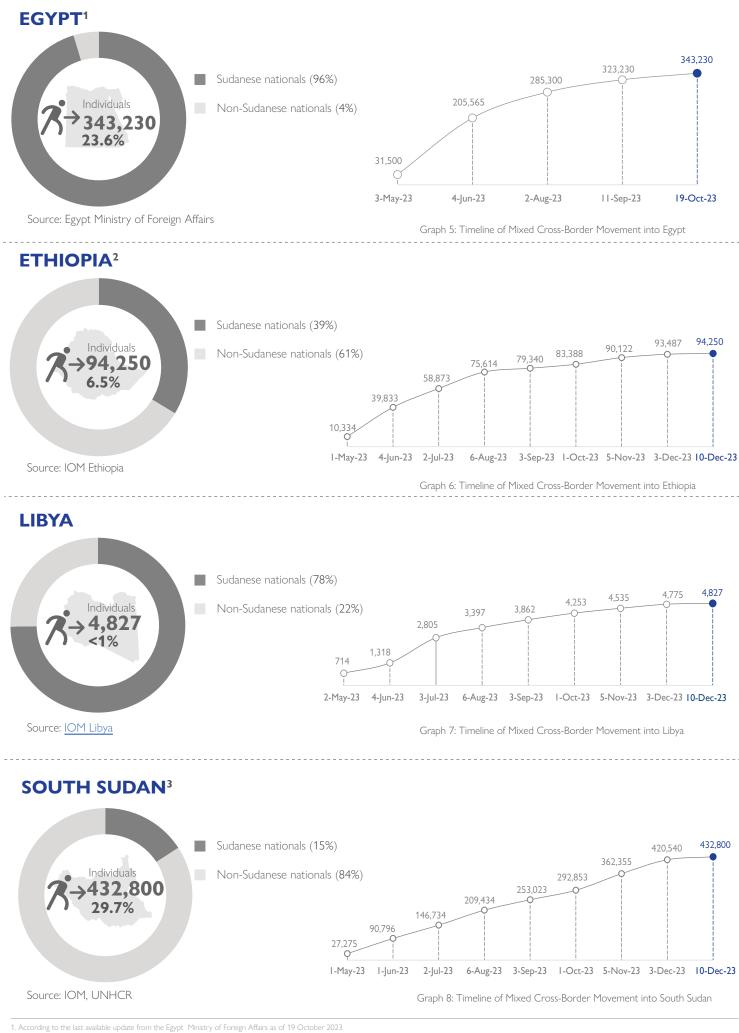
## 1,456,077

Mixed Cross-Border Movement

Since the onset of the conflict on 15 April 2023 DTM has noted substantial mixed cross-border movements involving both Sudanese and foreign nationals (including returnees). Field teams reported that these movements have proved challenging for communities. Security concerns, such as military clashes, or the breakdown in law and order in many areas, as well as steep fuel and transportation costs, and environmental events (such as flooding during the rainy season) have all impacted options for both domestic and cross-border travel.

#### **CENTRAL AFRICAN REPUBLIC**





For more information on Mixed-Cross Border Movement to Ethiopia, please visit <u>Population Movement from Sudan to the East and Horn of Africa Dashbord.</u>
For more information on Mixed-Cross Border Movement to South Sudan, please visit <u>Population Movement from Sudan to South Sudan Dashboard</u>.

E-mail: dtmsudan@iom.int

Website: http://sudan.iom.int

https://dtm.iom.int/sudan

• Tel.: +249 157 554 600/1/2





# Disclaimer

All remaining figures for cross-border movement has been provided by DTM country focal points. Data is collected through DTM field teams, partners and national authorities. The data collection is based on DTM's flow monitoring and event tracking methodology.



DTM SERVICES & CONTACTS For further information, please contact IOM Sudan

C Tel.: +249 157 554 600/1/2