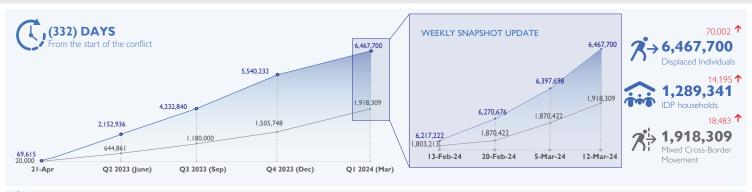
WEEKLY DISPLACEMENT SNAPSHOT (23)

Displacement Data Reporting Date: 06 March 2024



Mixed Cross-Border Movement Reporting Date: 10 March 2024



Overview

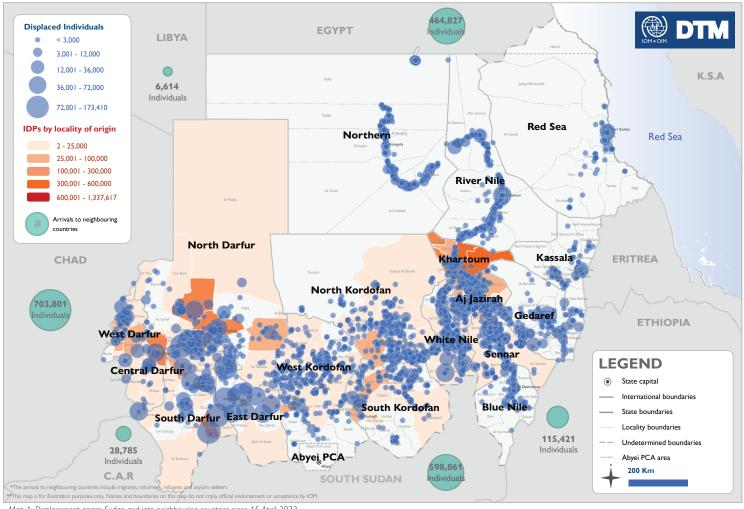
12 March 2024

Since 15 April 2023, on-going armed clashes between the Sudanese Armed Forces (SAF) and the Rapid Support Forces (RSF) have led to widespread displacement. As a result of these clashes, DTM Sudan estimated that 6,467,700 individuals (1,289,341 households) were internally displaced, representing an increase of 70,002 individuals (14,195 households) since DTM Sudan's Weekly Displacement Snapshot 22. The internally displaced persons (IDP) caseload was observed in 6,968 locations across all of Sudan's 18 states.* The highest proportions of IDPs were observed across South Darfur (12%), River Nile (11%), and East Darfur (10%).

Field teams reported that the IDPs were originally displaced from twelve states. As reported, 55 per cent of IDPs were displaced from Khartoum state (3,564,234 IDPs), followed by South Darfur (15%), North Darfur (9%), Aj Jazirah (8%), Central Darfur (5%), West Darfur (4%), South Kordofan (2%), East Darfur (1%), West Kordofan (1%), North Kordofan (1%), and White Nile (<1%).

Since 15 April 2023, on-going armed clashes between the Sudanese Armed Forces DTM Sudan also estimated that approximately 2 per cent of the IDP caseload (SAF) and the Rapid Support Forces (RSF) have led to widespread displacement. As were non-Sudanese nationals.**

In addition to the internal displacement, the conflict in Sudan has caused the Mixed Cross-Border Movements of 1,918,309 individuals into neighbouring countries namely Egypt, Libya, Chad, Central African Republic, South Sudan and Ethiopia. Sixty-three per cent of arrivals tracked in those countries were Sudanese nationals, while an estimated 37 per cent were reportedly foreign nationals. The majority of arrivals were reported in Chad (37%), South Sudan (31%), and Egypt (24%).*** This product provides a brief snapshot of the ongoing displacement across Sudan, post-15 April 2023. For more granular information on the humanitarian and displacement context, please see <u>DTM Sudan's Monthly</u> <u>Displacement Overview 06</u>.



Map 1: Displacement across Sudan and into neighbouring countries since 15 April 2023.

*The data from many locations has been gathered with the co-ordination of the Humanitarian Aid Commission.

**Field teams collect information on the displacement of foreign nationals in Sudan regardless of whether those individuals have sought international protection or not. Due to the ongoing operational limitations, DTM is currently unable to distinguish between those who sought asylum and are registered as refugee and those who are not.

🐱 E-mail: dtmsudan@iom.int

Page | I

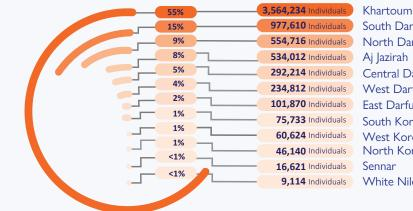
https://dtm.iom.int/sudan

States of Displacement	Snapshot 22 28 Feb 2024	Snapshot 23 6 Mar 2024	Difference	% Total* IDPs	Number of locations
Aj Jazirah	344,846	349,439	4,593 个	5%	1,492
Blue Nile	134,238	134,276	38 🕇	2%	133
Central Darfur	425,765	427,580	1,815 🕇	7%	38
East Darfur	663,380	663,770	390 个	10%	30
Gedaref	409,428	415,877	6,449 🛧	6%	310
Kassala	184,913	189,863	4,950 个	3%	239
Khartoum	49,169	50,005	836 🕇	1%	225
North Darfur	509,522	512,472	2,950 个	8%	127
North Kordofan	149,349	148,607	742 🗸	2%	537
Northern	402,307	402,220	87 🗸	6%	347
Red Sea	249,863	249,264	599 🕹	4%	229
River Nile	718,997	717,623	1,374 🕹	11%	927
Sennar	445,383	466,187	20,804 个	7%	381
South Darfur	741,703	743,853	2,150 个	12%	67
South Kordofan	161,337	162,892	1,555 个	3%	358
West Darfur	169,420	169,770	350 个	3%	55
West Kordofan	137,050	137,516	466 🛧	2%	535
White Nile	501,028	526,486	25,458 🗸	8%	938
Total	6,397,698	6,467,700	70,002	100%	6,968

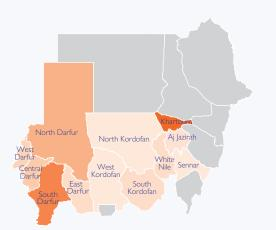
Displacement/ Mixed Cross-Border Movements Å→ Displaced Internally Mixed Cross-Border Movement **Displacement in Sudan** by Location Type 38% 2,430,947 **62%** Individuals **4,036,75**3 Individuals **Rural** Urban Village IDP Camp Neighbourhood IDP Camp 2,281,354 3.802.168 234,585

Table 1: Overview of displacement by state

States of Origin



South Darfur North Darfur Aj Jazirah Central Darfur West Darfur East Darfur South Kordofan West Kordofan North Kordofan Sennar White Nile



https://dtm.iom.int/sudan

Individuals

Individuals

149.593

Individuals

Individuals

Disclaimer: DTM Sudan is a suite of methodological tools which aims to track and monitor displacement. DTM collects primary data, with a focus on providing best estimates for support of the wider humanitarian community. DTM Sudan notes that military clashes remain continuous in many areas across Sudan. As such, DTM is currently collecting data through a dual combination of face-to-face and remote interviews with key informants across its network. Data on flows into neighbouring countries is based on available information from DTM flow monitoring networks and secondary sources. Figures should be treated as preliminary findings only and are subject to change via future verification exercises. Percentages across the report may not equal 100 per cent due to rounding.

*Total may not be 100 per cent due to rounding.

77 23%

Shelter Categories (by households)*

O States	Camps	前 Host Communities	Rented Accommodations	Improvised / Critical Shelters	Schools or Other Public Buildings	Open Area Informal Settlements
Aj Jazirah 68,069	-	85% 58,502	1% 449	-	14% 9,401	1% 647
Blue Nile 26,836	-	64% 17,066	33% 9,044	-	1% 236	2% 550
Central Darfur	14%	34%		4%	17%	31%
85,153	12,231	29,685		3,000	14,265	26,335
East Darfur	2%	79%	2%	2%	13%	1%
132,656	2,892	105,439	2,426	3,000	17,378	1,599
Gedaref	<1%	73%	16%	<1%	11%	1%
81,200	80	60,234	12,704	210	8,742	529
Kassala 37,301		71% 26,907	18% 7,029	-	11% 4,053	1% 250
Khartoum 9,848	-	80% 8,005	19% 1,871	-	1% 84	-
North Darfur	18%	47%	<1%	2%	11%	22%
101,843	18,356	47,993	368	1,764	11,436	22,516
North Kordofan	-	94%	<1%	1%	4%	1%
29,293		27,227	142	174	1,281	329
Northern 80,000		84% 67,553	8% 5,967	-	8% 6,466	<1% 5
Red Sea	-	51%	34%	3%	8%	5%
50,010		25,497	16,907	1,268	3,822	2,389
River Nile	-	77%	17%	<1%	6%	<1%
143,116		109,725	23,650	3	9,371	178
Sennar 89,029	-	84% 80,564	5% 1,705	-	3% 3,307	8% 7,609
South Darfur	18%	39%	1.1	4%	34%	5%
148,340	26,575	58,569		6,096	50,355	7,175
South Kordofan 31,884	-	62% 19,990	<1% 137	-	12% 4,146	25% 7,893
West Darfur 33,884	-	61% 20,767		3% 890	35% 11,826	1% 471
West Kordofan 27,003	-	87% 23,554	1% 377	-	10% 2,787	1% 342
White Nile	17%	64%	7%	-	9%	3%
99,681	16,782	66,843	7,141		11,445	2,815
TOTAL	6%	66%	7%	1%	13%	6%
	76,916	854,120	89,917	16,405	170,401	81,582

Total Households: 1,289,341

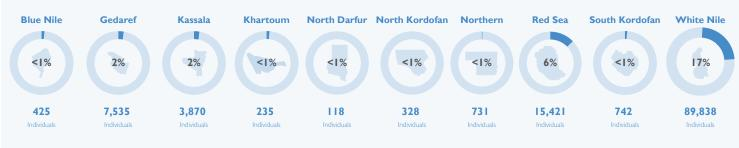
*Total may not be 100 per cent due to rounding.

Displacement of Foreign Nationals within Sudan

7→ 119,243 •••• 2%^{*}

From the total reported IDP caseload, field teams indicated that 119,243 individuals were foreign nationals (approximately 2% of total IDPs across Sudan). Most foreign nationals (89,838 IDPs) were located in White Nile state – where they constituted 17 per cent of the IDP caseload in that state. By

comparison, foreign nationals constituted smaller proportions of the observed caseload in descending: Red Sea (6%), Kassala (2%), Gedaref (2%), Khartoum (<1%), South Kordofan (<1%), Blue Nile (<1%), North Kordofan (<1%), Northern (<1%), and North Darfur (<1%).



Graph 1: Displacement of Foreign Nationals

Note: This percentage indicates the proportion of foreign nationals among the IDP caseload observed across all 18 states.

Mixed Cross-Border Movement

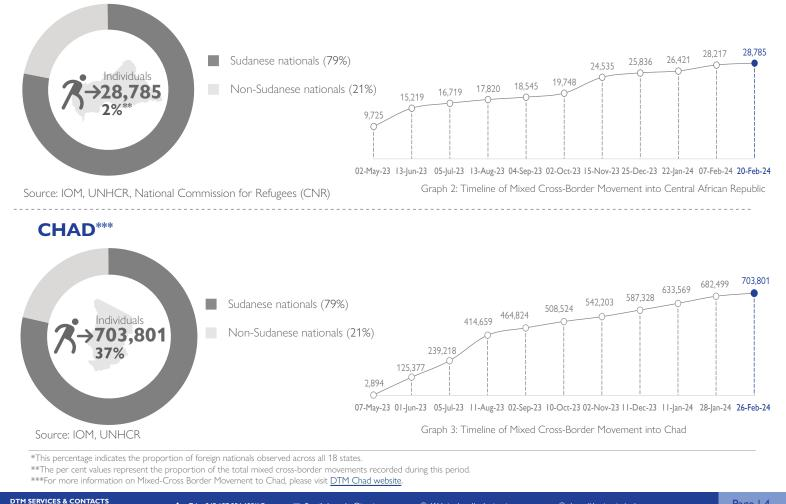
13:

1,918,309

Mixed Cross-Border Movement

Since the onset of the conflict on 15 April 2023, DTM has noted substantial mixed cross-border movements involving both Sudanese and foreign nationals. Field teams from affected countries reported that these movements have proved challenging for local communities of arrival. Security concerns, such as military clashes, or the breakdown in law and order in many areas, as well as steep fuel and transportation costs, and environmental events (such as flooding during the rainy season) have all impacted options for both domestic and cross-border travel.

CENTRAL AFRICAN REPUBLIC



Website: http://sudan.iom.int

https://dtm.iom.int/sudan

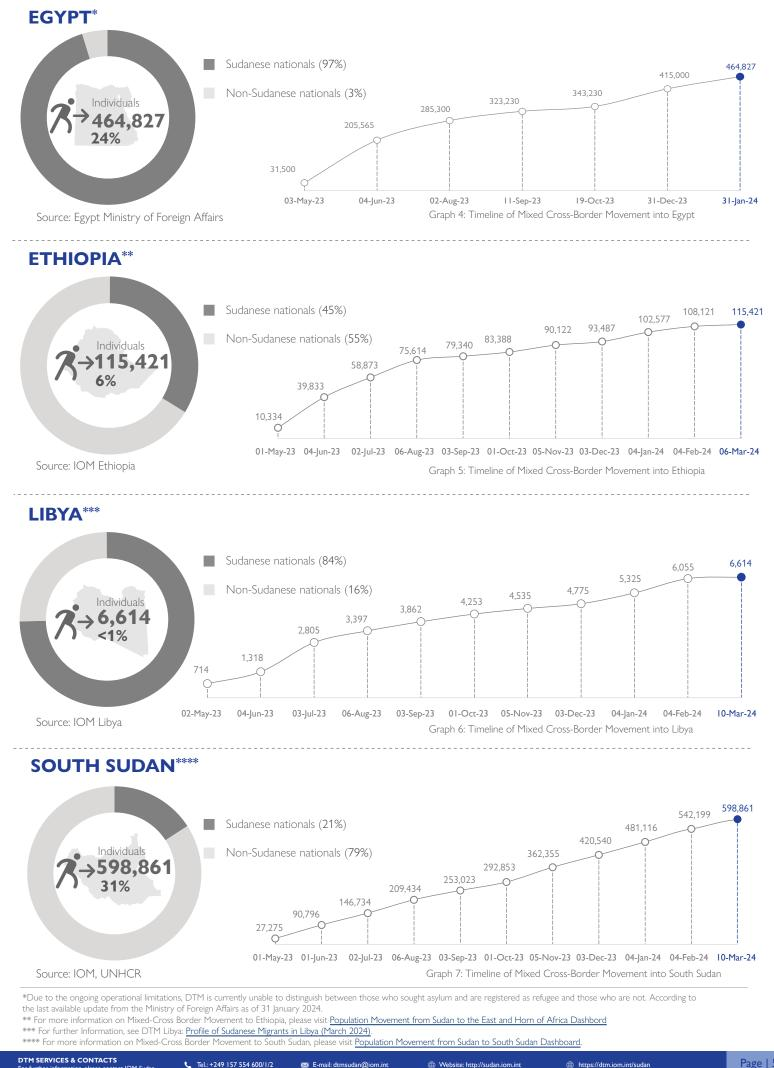
🖂 E-mail: dtmsudan@iom.int

• Tel.: +249 157 554 600/1/2

tact IOM Sudan

DTM Sudan: Weekly Displacement Snapshot (23)

-tact IOM Sudan



https://dtm.iom.int/sudan



Disclaimer

All remaining figures for cross-border movement have been provided by DTM country focal points. Data is collected through DTM field teams, partners and national authorities. The data collection is based on DTM's flow monitoring and event tracking methodology.



https://dtm.iom.int/sudan