

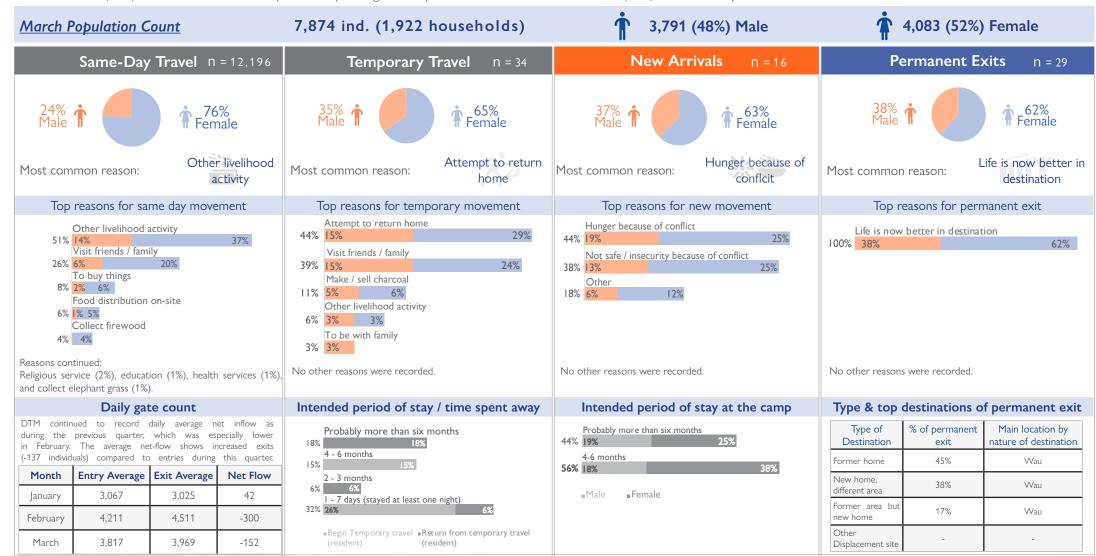


Naivasha IDP Camp Flow Monitoring

IOM's Displacement Tracking Matrix (DTM) continued conducting Displacement Site Flow Monitoring (DSFM) at the gates of Naivasha IDP camp. During this period, 2,924 interviews were conducted representing 12,275 individual movements into / out of the camp. Surveyed day movements were predominantly undertaken by female travelers (76%) and saw an increase of 3 per cent in the first quarter of 2022. The main reasons for movement were tending to other livelihood activities (51%) and visiting friends / family (26%). Individuals who engaged in temporary movements increased from 14 to 34 individuals during this quarter and did so to mainly visit friends or family (44%) and attempt to return home (39%), with women and girls dominating these movements. Thirty-two per cent of travelers intend to spend at least one to seven days in their locations of destination. New arrivals saw an increase of 15 individuals. The majority moved into the camp due to hunger (44%) & insecurity caused by conflict (38%) in their departure locations. Forty-four per cent of the new arrivals intend to spend more than 6 months in the camp. Individuals who permanently exited the camp reduced by 48 per cent and were dominated by female travelers (62%). Most of those individuals permanently exiting the camp are headed to their former homes (45%) in Wau county.

Methodology:

Displacement Site Flow Monitoring (DSFM) involves interviewing a cross-section of persons passing through the site's entry and exit points. DTM aims to provide partners with a better understanding of mobility dynamics into and out of the sites categorized as same-day movement, temporary (overnight) travel, new entries and (intended) permanent exits. Interviews are conducted seven days a week from 8 a.m. to 5 p.m. DSFM provides indicative traveller profiles rather than comprehensive or representative estimates.



¹Disclaimer: [Rounding] Percentages may not add up to 100% as a result of rounding error.

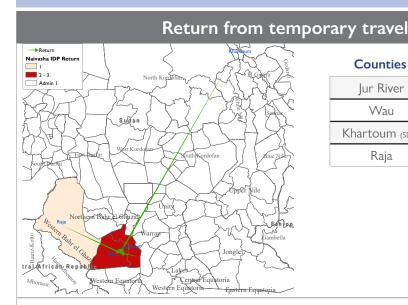
n = 14

n = 29



Naivasha IDP Camp Flow Monitoring

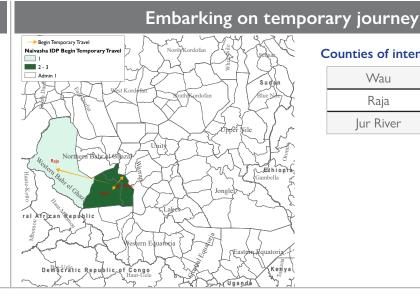
Movement Dynamics



Counties of departure

n = 20

Jur River	50%
Wau	35%
Khartoum (SDN)	10%
Raja	5%



Counties of intended destination

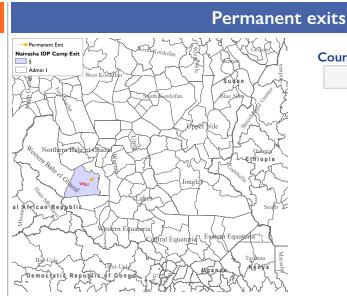
Wau	43%
Raja	36%
Jur River	21%

The maps above do not include same-day travel, which tends to be limited to the immediate surroundings of the site.



Counties of departure

Tambura	44%
Jur River	38%
Gogrial East	18%



Counties of intended destination Wau 100%





