

## DTM Nigeria | North-Central and North-West zones IDP population variation between Round 5 and Round 6 - May 2021



## Top LGAs with variation

## **Round 6**

## **Round 5**

Maradun

11,026
5,464

+5,532
IDPs

7,363 1,941 +5,422 IDPs Dambatta

629

8,034

-7,405
IDPs

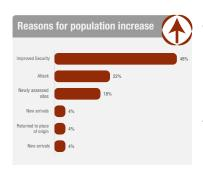
8,634 15,385 -6,751 IDPs

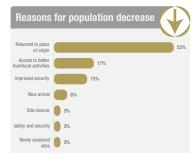
**Maradun:** Repeated attacks in the LGA resulted in the displacement of many households across the LGA, mainly towards the wards Maradun North and Maradun South where the security situation is relatively stable.

**Buruku:** IDP population increased as a result of newly assessed sites in the LGA.

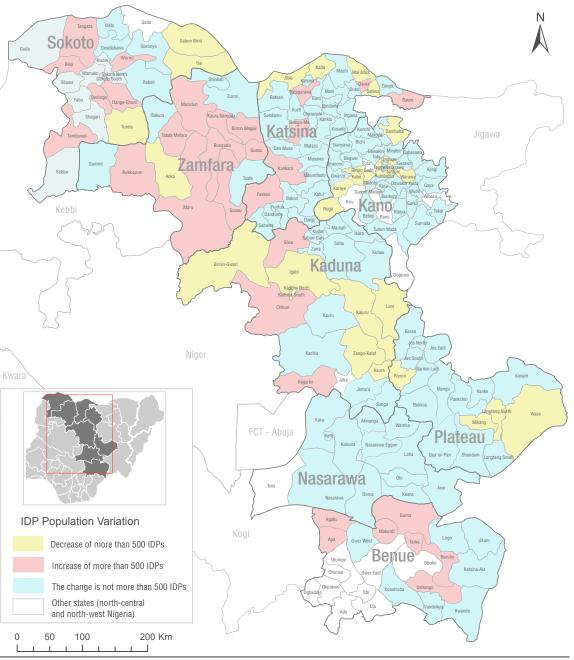
**Dambatta:** The IDP population decreased as a result of IDPs returning to their place of origin.

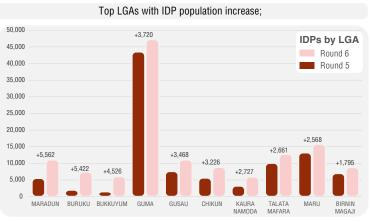
**Gummi:** The IDP population decreased because many IDPs returned to their locations of origin after the flood.

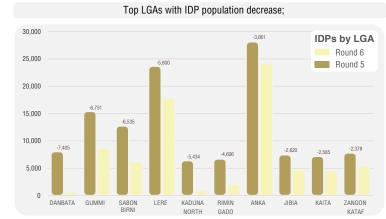




 Shanono LGA of Kano State was inaccessible during Round 6 assessments as the IDPs have all gone back to thier place of origin, so the site was closed.







The depiction and use of boundaries, geographic names, and related data shown on maps and included in this report are not warranted to be error freenor do they imply judgment on the legal status of any territory, or any endorsement or acceptance of such boundaries by IOM



Source: IOM DTM Nigeria Date: May 2021





