## DISPLACEMENT TRACKING MATRIX EMERGENCY TRACKING

FACTSHEET 15# - MOSUL OPERATIONS FROM 17 OCTOBER TO 9 FEBRUARY

tool that aims at tracking sudden displacement or date. The data and information reported on this page return movements triggered by specific crises. The are related solely to the displacement caused by the ET figures reported on this portal are not cumulative Mosul operations which started on 17 October 2016. of the all persons affected by the Mosul crisis thus Find more information at the Mosul Data Portal: far, rather the ET update provides only a snapshot of <a href="http://iraqdtm.iom.int/EmergencyTracking.aspx">http://iraqdtm.iom.int/EmergencyTracking.aspx</a>

The Emergency Tracking (ET) system is a crisis-based the current displacement situation for the indicated



## **CUMULATIVE FIGURES CUMULATIVE CURRENTLY STILL RETURNED** Telafar 17.10 TO 9.2 DISPLACED 25,487 7,713 **IDP FAMILIES FAMILIES** IDP FAMILIES Shaqlawa 199.200 152,922 46,278 Erbi **INDIVIDUALS IDP INDIVIDUALS IDP INDIVIDUALS** Hamdaniya NUMBER OF IDPS BY MAIN DISTRICT OF DISPLACEMENT Erbil Mosu 70,452 AL-HAMDANIYA Ninewa 63,660 MOSUL 9,234

Locations by main shelter category

Critical shelter arrangements

Unknown shelter arrangements

IDPs by location of displacement

Private settings

Screening sites



**DISPLACED** 

**CUMULATIVE** 





**RETURNED** 

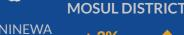




HAMDANIYA DISTRICT



IDP FAMILIES



+ 3%

+313

**CAMPS AND EMERGENCY SITES** 







270

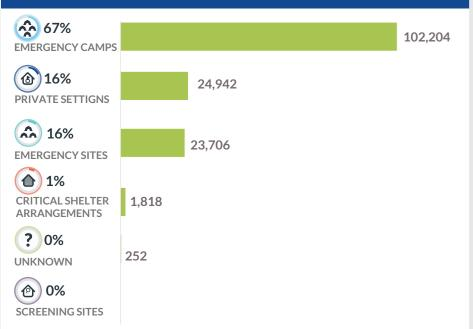
60

AKRE 48

AL-SHIKHAN

**TILKAIF** 

TELAFAR



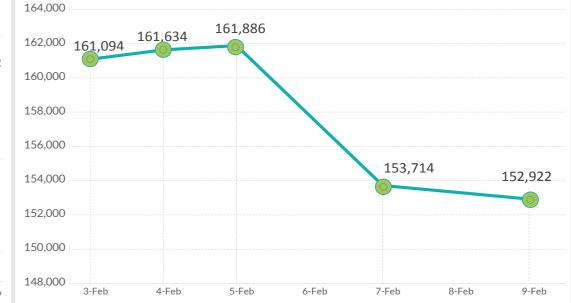
## **DISPLACEMENT TIMELINE FROM 17 OCTOBER: WEEKLY UPDATES**

Hatra



## LAST WEEK DAILY UPDATES (FROM 27.1 TO 9.2)

Makhmur



Dabes