

IOM NIGERIA

FLOOD RAPID NEEDS ASSESSMENT ANAMBRA (8 November 2022)



KEY HIGHLIGHTS



The rainy season in Nigeria typically occurs annually with the greatest concentration of precipitation between the months of June and September. Many states in Nigeria have been affected by unprecedented heavy rainfalls and floods have devastated various communities. Infrastructure, crops, and shelters have been damaged which led to decimated livelihoods and the displacement of numerous households. Over the past months, climate variability and the release of excess water from the Lagdo dam in northern Cameroon, have worsened the flood situation and has resulted in a renewed situation of widespread displacement across Nigeria.¹

Between 28 October and 1 November 2022, DTM, in collaboration with the National Emergency Management Agency (NEMA), the Anambra State Emergency Management Agency (ASEMA) and the Nigerian Red Cross Society (NCRS) identified 36 locations in Anambra State that were affected by the floods and/or received IDPs that are currently displaced as a result of the floods.² Through a network of 95 key informants and field focal points and in close coordination with other humanitarian partners and local authorities on ground, DTM conducted assessments in these locations to inform the humanitarian community on the main needs, vulnerabilities and mobility intentions of the affected population.

FINDINGS

In the seven (7) Local Government Areas (LGAs) of Anambra state assessed, DTM identified 35,074 individuals in 6,980 households that were affected by the floods. These individuals included both IDPs that were living in camp-like settings and residents who were impacted by the floods but remained in their communities.

Affected Population per LGA

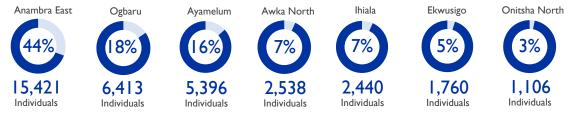


Fig 1.1 Affected population per LGA

1 IOM Displacement Tracking Matrix, <u>Nigeria Flood Map Overview as of 24 October 2022 (October 2022)</u> 2 UN OCHA, Floods Response: Flash Update 2, (1 November 2022)



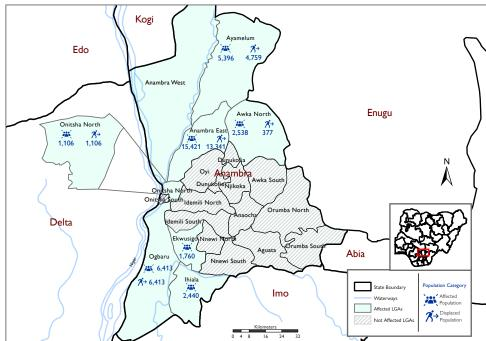








LGAs AFFECTED BY FLOODS



The depiction and use of boundaries, geographic names, and related data shown on maps and included in this report are not warranted to be error-free, nor do they imply a judgment on the legal status of any territory or any endorsement or acceptance of such boundaries by IOM.

Anambra East LGA recorded the highest number of affected persons with 15,421 individuals or 44 per cent of the affected population in the State. Anambra East was followed by Ogbaru LGA with 6,413 individuals or 18 per cent of the affected population. Meanwhile, Onitsha North LGA had the least number of affected individuals. All affected persons in Onitsha North (1,106 individuals) were displaced from Anambra West LGA and are currently hosted in Crowther Memorial Primary School.

Ninety-two per cent (92%) of the houses of the affected population were either partially damaged (73%) or completely damaged (19%).

Click on the link below to download other maps on the flood situation in Anambra state. MAP OF IDP POPULATION IN ANAMBRA STATE

MAP OF AFFECTED POPULATION IN ANAMBRA STATE

iomnigeriadtm@iom.int

www displacement.iom.int/nigeria

www.dtm.iom.int/nigeria



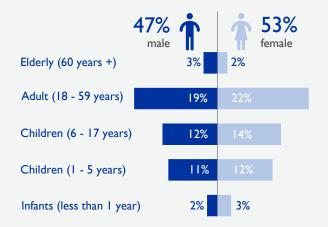
IOM NIGERIA ELOOD RAPID NEEDS ASSESSMENT ANAMBRA (8 November 2022)



Fig 1.2 TIME SINCE DISPLACEMENT



Fig 1.4 DEMOGRAPHIC BREAKDOWN



For more comprehensive data on the locations affected, click here



MOST URGENT NEEDS

Food is the most urgent need of the affected population as reported in all locations assessed. Food was followed by Non-Food Items (NFIs), mentioned in 94 per cent of the locations assessed (or 34 locations), and needs related to health, mentioned in 17 per cent of the locations (or 6 locations) as most urgent needs. Despite the fact that 92 per cent of the houses (5,128 houses) have been either partially damaged or completely destroyed, shelter was reported as the most urgent need in only 11 per cent of the locations assessed (or 4 locations).



For more comprehensive data on most urgent needs for each of the locations affected, click here









iomnigeriadtm@iom.int

www displacement.iom.int/nigeria





IOM NIGERIA ELOOD RAPID NEEDS ASSESSMENT ANAMBRA (8 November 2022)



67%

21%



For more comprehensive data on the health conditions of affected population, click here











www displacement.iom.int/nigeria

www dtm.iom.int/nigeria



IOM NIGERIA

31%

Fig 1.8B Shelters partially damaged but need repairs

Fig 1.8D Shelters habitable, don't need repairs

FLOOD RAPID NEEDS ASSESSMENT ANAMBRA (8 November 2022)





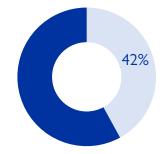


Fig 1.8A Shelters habitable but need repair

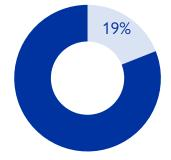


Fig 1.8C Shelters completely destroyed

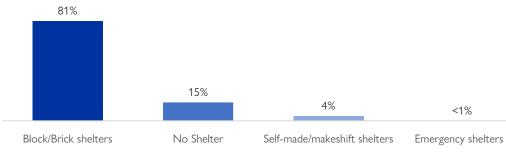
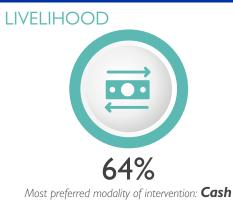


Fig 1.8E Shelter Types

For more comprehensive data on the shelter conditions of affected population, click here



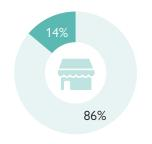








Most preferred modality of intervention: **Hybrid**



■ yes ■ no Fig 1.9A Operational (accessible and functional) financial institution in the community



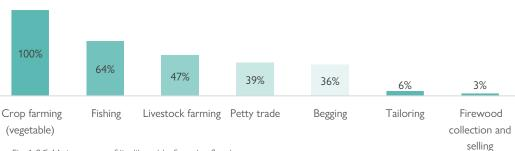


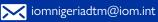
Fig 1.9C Main source of livelihood before the floods

For more comprehensive data on the livelihood conditions of affected population, click here












IOM NIGERIA ELOOD RAPID NEEDS ASSESSMENT ANAMBRA (8 November 2022)



Table 1. Number of persons displaced and persons affected by floods in Anambra State*

LGA	Location	Displaced Persons	Affected Persons
Anambra East	Ama Eluagu	-	1,502
	Asako Aba	3,005	3,005
	CDC Camp Umueri	2,155	2,155
	Community Primary School Umundenze	656	656
	Fr. Joseph Memorial Camp	2,596	2,596
	Ogugu Ekiti	700	700
	Ugwu Asaa	672	1,250
	Unity Hall Umueri	1,900	1,900
	Unity Primary School	1,657	1,657
Awka North	Central School Ugbene	377	841
	Oba Ofemili	-	1,697
Ayamelum	Comprehensive Primary Health Centre	280	280
	Health Centre Ifite Gwari	1,175	1,175
	lsiokwe	1,513	1,513
	Nze Okafor Bonny Face Camp Umueje	170	170
	Otaku Primary School	481	481
	Umolim Town Hall Camp Umuerem	1,140	1,777
Ekwusigo	Ibolo Orafite	-	480
	Ubahu	-	560
	Urezi	-	720
lhiala	Amaputu And Umuoma	-	430
	Ubahu Okija	-	460
	Umudara	-	1,550
Ogbaru	At. Patrick's Hall	1,165	1,165
	Central School Odekpe	943	943
	Chuchu Onyema	1,046	1,046
	lyinze Ozubulu Road Camp	265	265
	Ogbakuba Primary School	81	81
	Ogbaru High School	318	318
	Ogbaru L.G.A Hall	1,102	1,102
	Okote Odekpe Block A & B	270	270
	Osamala Primary School	160	160
	Ossomala Jnr Pri School	170	170
	Umunankwo Ogbakuba	610	610
	Zim Primary School	283	283
Onitsha North	Crowther Memorial Primary School Camp	1,106	1,106
	Grand Total	25,996	35,074



* Anambra State Emergency Management Agency (SEMA), Data on flood-affected persons in Anambra State (2 October 2022)

* See also, National Emergency Management Agency (NEMA) and Anambra State Emergency Management Agency (SEMA) Joint Assessment, Data on flood-affected persons in Anambra State (24 October 2022)











iomnigeriadtm@iom.int

www displacement.iom.int/nigeria

www.dtm.iom.int/nigeria