

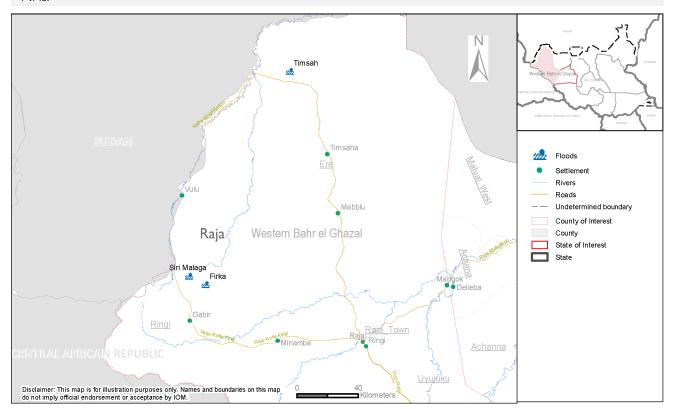
Raja, Western Bahr El Ghazal Event Tracking

Publication date: 9 September 2020

Raja County, Western Bahr El Ghazal

IOM's Displacement Tracking Matrix conducted a remote Event Tracking assessment between 14 and 21 September 2020 in Raja County, Western Bahr El Ghazal State with subsequent follow-up on the ground. DTM gathered information about flood related displacements caused by heavy rains and flooded rivers through interviews with key informants. The floods displaced 9,001 individuals (1,957 households) from low land to high land areas and destroyed crops cultivated in Timsah, Firka and Siri Malagain in the north and east of Raja County. The floods further hindered road access to these locations.

The displaced have currently found refuge with host communities. During the assessment, DTM focal persons on ground noted urgent humanitarian assistance needed by the displaced, notably food, shelter, healthcare and NFIs.



Assessment Date	Location name	Main trigger for movement	IDPs Households	IDPs Inds.	Setting
21 September 2020	Timsah	Natural Disaster (Floods)	749	3,445	Host Community
21 September 2020	Firka	Natural Disaster (Floods)	719	3,307	Host Community
21 September 2020	Siri Malaga	Natural Disaster (Floods)	489	2,249	Host Community



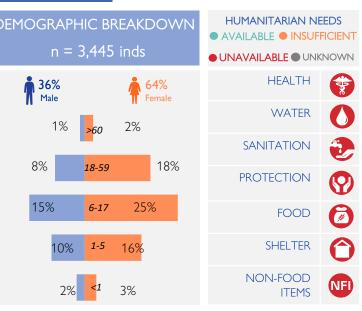
Event Tracking Report

Raja County, Western Bahr El Ghazal

Location: High Land Area, Timsah, Raja County

Data collected on: 21 September 2020

TRIGGER FOR MOVEMENT	Natural Disaster (Floods)	DEMOGRAPHIC E n = 3,44		
# of IDPs Households	749	36% Male		
# of IDPs Individuals	3,445		1%	>60
Arriving from	Low Land Area, Timsah (Raja County)	8%		18-59
Mode of transport	On foot	15%	,)	6-17
Nature of movement	Spontaneous		10%	1-5
Setting	Host Community		2%	<1



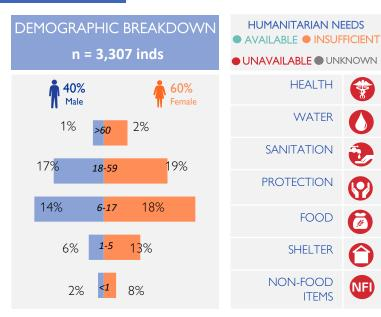
Information source: Remote Assessment

Period Covered: 14 – 21 Sept 2020

Location: High Land Area, Firka, Raja County

Data collected on: 11 September 2020

TRIGGER FOR MOVEMENT	Natural Disaster (Floods)
# of IDPs Households	719
# of IDPs Individuals	3,307
Arriving from	Low Land Area Firka (Raja County)
Mode of transport	On foot
Nature of movement	Spontaneous
Setting	Host Community



Information source: Remote Assessment

Period Covered: 14 – 21 Sept 2020



Event Tracking Report

Raja County, Western Bahr El Ghazal

Location: High Land Area, Siri Malaga, Raja County Data Collected on: 21 September 2020

TRIGGER FOR MOVEMENT	Natural Disaster (Floods)
# of IDPs Households	489
# of IDPs Individuals	2,249
Arriving from	Low Land Area, Siri Malaga (Raja County)
Mode of transport	On foot
Nature of movement	Spontaneous
Setting	Host Community

DE	DEMOGRAPHIC BREAKDOWN				
	n = 2,249 inds				
	40% Male		60% Female		
	3%	>60	6%		
	13%	18- <mark>59</mark>	17%		
	18%	6- <mark>17</mark>	24%		
	4%	1-5	10%		
	2%	<1	3%		



Information source: Remote Assessment

Period Covered: 14 – 21 Sept 2020







