

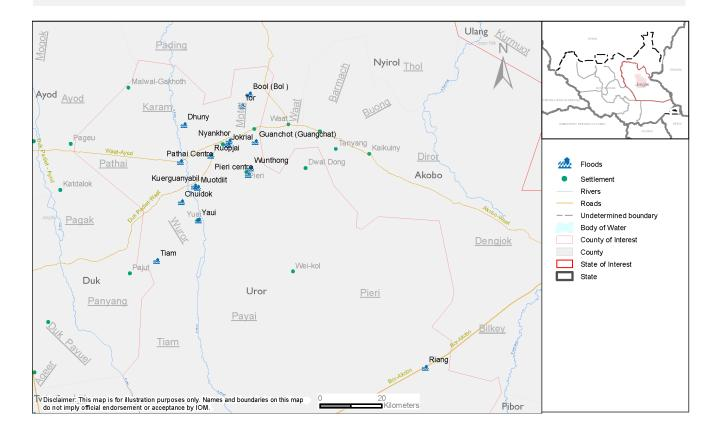
## Jonglei State Event Tracking Report

### Publication date: 24 September 2020

### Uror County, Jonglei State

Persistent rainfall in Uror County of Jonglei State throughout July and August 2020 led to the flooding of the Fulus / Shwal River causing temporary displacement and disruption in service provision to more than 32,197 individuals (5,840 households). Through a network of DTM focal points and in coordination with other humanitarian partners and authorities, monitoring teams have mapped nineteen locations (villages and neighbourhoods) of Internally Displaced Persons (IDPs) affected by floods in Uror County between 7 July and 27 August 2020. Many of the affected communities were already in a situation of displacement following localized instances of violence throughout the area in previous months (see <u>related report</u>).

As of 7 September 2020, the situation remains volatile and the affected communities are mostly displaced within the same villages from low to high lands with fewer displaced into neighbouring villages. The floods affected livelihood activities and shelters and increased the risk of malaria and other diseases. The water further impacted the mobility of people and cargo in Uror and rendered data verification challenging. DTM is working closely with partners in order to verify the number of affected individuals in flooded areas to complement ongoing inter-agency rapid needs assessments.



<sup>1</sup> Please note that not all coordinates for reported locations were available at the time of writing. The map only displays locations for which coordinates were available.



# Jonglei State Event Tracking Report

#### Uror County, Jonglei State Trigger for movement IDPs (Inds./HHs) Assessment Date Location Setting Ruopjai Natural Disaster 1,580 (283 HH) Host Community 27 August 2020 Natural Disaster 1,880 (344 HH) Host Community 25 August 2020 Nyankhor Kuarpak Natural Disaster 2,156 (399 HH) Host Community 26 August 2020 Muotdiit Natural Disaster 1,753 (317 HH) Host Community 27 August 2020 Riang Natural Disaster 2,077 (383 HH) Host Community 25 August 2020 Natural Disaster Host Community Dhuny 1,672 (307 HH) 27 August 2020 Natural Disaster Kuerguanyabil 2,358 (424 HH) Host Community 26 August 2020 Pathai Centre Natural Disaster 1,978 (353 HH) Host Community 24 August 2020 Host Community Bool (Bol) Natural Disaster 975 (173 HH) 26 August 2020 Chuidok Natural Disaster 3,084 (561 HH) Host Community 25 August 2020 Natural Disaster Guy 831 (156 HH) Host Community 24 August 2020 Guanchot Natural Disaster 4,117 (748 HH) Host Community 26 August 2020 (Guangchat) Tor Natural Disaster 1,631 (298 HH) Host Community 25 August 2020 Natural Disaster 863 (164 HH) Host Community Jundit 26 August 2020 Jokrial Natural Disaster 1,248 (208 HH) Host Community 26 August 2020 Natural Disaster 1,601 (296 HH) Host Community Wunthaony 26 August 2020 Pieri Centre Natural Disaster 725 (132 HH) 25 August 2020 Host Community 649 (113 HH) Tiam Natural Disaster Host Community 27 August 2020 Yuai Natural Disaster 1,019 (181 HH) Host Community 25 August 2020



## Uror County, Jonglei State

#### Location: Ruopjai, Uror County HUMANITARIAN NEEDS **DEMOGRAPHIC BREAKDOWN TRIGGER FOR** Natural ●AVAILABLE ●INSUFFICIENT MOVEMENT Disaster n = 1,580 inds OUNAVAILABLE OUNKNOWN HEALTH 37% 63% Male # of Household 283 Female WATER 2% >60 4% 1,580 # of IDPs SANITATION 18-<mark>59</mark> 18% 26% Ruopjai, Arriving from PROTECTION Uror county 10% 6-<mark>17</mark> 20% Mode of transport On foot FOOD 4% 10% 1-5 Nature of movement **Spontaneous** SHELTER 3% 3% Host NON-FOOD Setting NF Community ITEMS

Period Covered: 10 July - 25 August 2020

### Information source: Phone Interview

## Location: Nyankhor, Uror County

TRIGGER FOR MOVEMENT	Natural Disaster	DEMOGRAPHIC BREAKDOWN n = 1,880 inds	HUMANITARIAN NEEDS AVAILABLE OINSUFFICIENT OUNAVAILABLE OUNKNOWN
# of Household	244	n 41% Male 59% Female	HEALTH
# of Household	344		WATER
# of IDPs	1,880	3% <mark>&gt;60</mark> 4%	SANITATION
Arriving from	Nyankhor, Uror County	18% <b>18-59 23%</b>	PROTECTION (?)
Mode of transport	On foot	10% <b>6-17</b> 19%	FOOD
Nature of movement	Spontaneous	8% <mark>1-5</mark> 10%	SHELTER
Setting	Host Community	2% <1 3%	NON-FOOD ITEMS

#### Information source: Phone Interview

### Period Covered: 10 July – 25 August 2020

### Data collected on: 27 August 2020

Data collected on: 25 August 2020

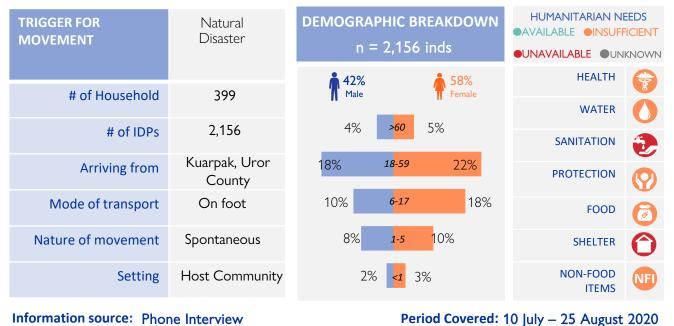


Uror County, Jonglei State

### Location: Kuarpak, Uror County

### Data collected on: 26 August 2020

Data collected on: 27 August 2020



Information source: Phone Interview

### Location: Muotdiit, Uror County

TRIGGER FOR MOVEMENT	Natural Disaster	DEMOGRAPHIC BREAKDOWN n = 1,753 inds	HUMANITARIAN NEEDS AVAILABLE OINSUFFICIENT OUNAVAILABLE OUNKNOWN
	2.1-	<b>38%</b> Male <b>62%</b> Female	HEALTH
# of Household	317	Male TFemale	WATER
# of IDPs	1,753	2% <mark>&gt;60</mark> 4%	
A minimum formum	Muotdiit, Uror	18% 18 <mark>-59 22%</mark>	SANITATION
Arriving from	County		PROTECTION
Mode of transport	On foot	10% <mark>6-17 2</mark> 0%	FOOD
Nature of movement	Spontaneous	7% <mark>1-5 1</mark> 3%	SHELTER
Setting	Host Community	1% <1 3%	NON-FOOD ITEMS

#### Information source: Phone Interview

#### Period Covered: 7 July – 27 August 2020



## Uror County, Jonglei State

#### Location: Riang, Uror County HUMANITARIAN NEEDS **DEMOGRAPHIC BREAKDOWN TRIGGER FOR** Natural ●AVAILABLE ●INSUFFICIENT MOVEMENT Disaster n = 2,077 inds OUNAVAILABLE OUNKNOWN HEALTH 46% 54% Male Female # of Household 383 WATER >6<mark>0</mark> 4% 1% 2,077 # of IDPs SANITATION Riang, Uror 20% 18-5<mark>9</mark> 22% Arriving from PROTECTION County 11% 6-17 18% Mode of transport On foot FOOD 8% 10% 1-5 0 Nature of movement **Spontaneous** SHELTER 3% 3% NON-FOOD Host Community Setting NFI ITEMS

Information source: Phone Interview

### Location: Dhuny, Uror County

TRIGGER FOR MOVEMENT	Natural Disaster	DEMOGRAPHIC BREAKDOWN n = 1,672 inds	HUMANITARIAN NEEDS AVAILABLE OINSUFFICIENT OUNAVAILABLE OUNKNOWN
# of Household	307	<b>45%</b> Male 55% Female	HEALTH
# Of Household	307		WATER
# of IDPs	1,672	4% <mark>&gt;60</mark> 3%	SANITATION
Arriving from	Dhuny, Uror County	20% <b>18-5<mark>9 22</mark>%</b>	PROTECTION
Mode of transport	On foot	11% <b>6-17</b> 17%	FOOD
Nature of movement	Spontaneous	7% <mark>1-5</mark> 10%	SHELTER
Setting	Host Community	3% <1 3%	NON-FOOD ITEMS

#### Information source: Phone Interview

Period Covered: 7 July – 27 August 2020

Period Covered: 7 July – 24 August 2020

Data collected on: 27 August 2020

### Data collected on: 25 August 2020

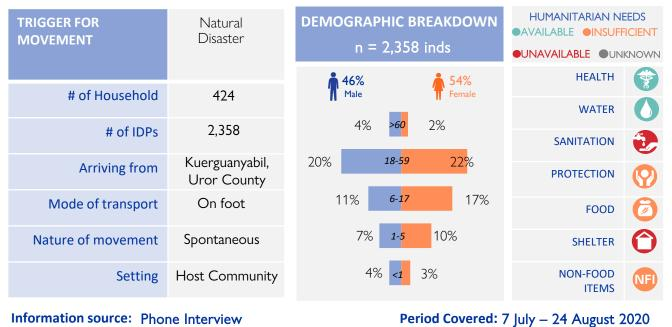


### Uror County, Jonglei State

### Location: Kuerguanyabil, Uror County

#### Data collected on: 26 August 2020

Data collected on: 24 August 2020



Information source: Phone Interview

### Location: Pathai Centre, Uror County

#### HUMANITARIAN NEEDS **TRIGGER FOR** DEMOGRAPHIC BREAKDOWN Natural Disaster ●AVAILABLE ●INSUFFICIENT MOVEMENT n = 1,978 inds HEALTH 45% 55% # of Household Male 353 Female WATER 4% >6<mark>0</mark> 3% # of IDPs 1,978 **SANITATION** 18-5<mark>9</mark> 22% 20% Pathai Centre, Uror Arriving from PROTECTION County 11% 6-17 17% Mode of transport On foot FOOD 7% 1-5 10% Nature of movement **Spontaneous** SHELTER 3% 3% <1 NON-FOOD Setting Host Community NFI ITEMS

#### Information source: Phone Interview

#### Period Covered: 7 July – 24 August 2020

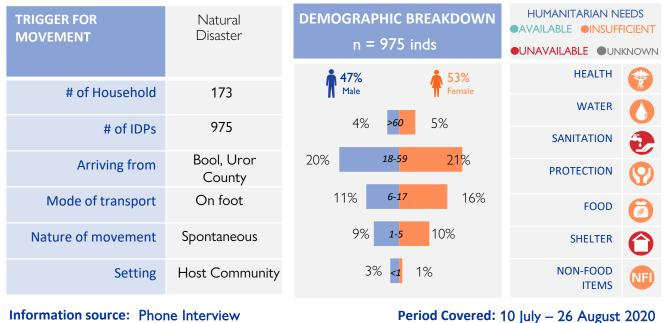


Uror County, Jonglei State

### Location: Bool (Bol), Uror County

### Data collected on: 26 August 2020

Data collected on: 25 August 2020



Information source: Phone Interview

### Location: Chuidok, Uror County

TRIGGER FOR MOVEMENT	Natural Disaster	DEMOGRAPHIC BREAKDOWN n = 3,084 inds	HUMANITARIAN NEEDS AVAILABLE OINSUFFICIENT OUNAVAILABLE OUNKNOWN
# of Household	F / 4	13% Male 57% Female	HEALTH
# of Household	561		WATER
# of IDPs	3,084	4% <mark>&gt;60</mark> 5%	
Arriving from	Chuidok, Uror	1 <mark>7% 18-</mark> 59 22%	
	County		PROTECTION
Mode of transport	On foot	11% 6- <mark>17</mark> 17%	FOOD
Nature of movement	Spontaneous	8% 1- <mark>5 1</mark> 0%	SHELTER
Setting	Host Community	3% <mark>&lt;</mark> 1 3%	NON-FOOD ITEMS

#### Information source: Phone Interview

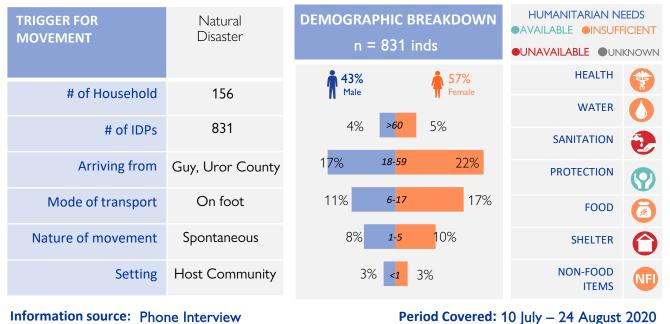
Period Covered: 10 July - 25 August 2020



## Uror County, Jonglei State

### Location: Guy, Uror county

### Data collected on: 24 August 2020



Information source: Phone Interview

### Location: Guanchot (Guangchat), Uror county

### Data collected on: 26 August 2020

TRIGGER FOR MOVEMENT	Natural Disaster	DEMOGRAPHIC BREAKDOWN n = 4,117 inds	HUMANITARIAN NEEDS AVAILABLE OINSUFFICIENT OUNAVAILABLE OUNKNOWN
# of Household	748	A4% Female	HEALTH
# Of Household	740	4% >60 5%	WATER
# of IDPs	4,117	7/0 2/0 2/0	SANITATION
Arriving from	Guannchot, Uror County	1 <mark>7% 18-</mark> 59 21%	PROTECTION
Mode of transport	On foot	11% 6- <mark>17</mark> 17%	FOOD
Nature of movement	Spontaneous	8% 1- <mark>-5 1</mark> 0%	SHELTER
Setting	Host Community	3% <1 3%	NON-FOOD ITEMS

#### Information source: Phone Interview

Period Covered: 10 July – 26 August 2020



## Uror County, Jonglei State

### Location: Tor, Uror County

### Data collected on: 25 August 2020

TRIGGER FOR MOVEMENT	Natural Disaster	DEMOGRAPHIC BREAKDOWN n = 1,631 inds	HUMANITARIAN NEEDS AVAILABLE OINSUFFICIENT OUNAVAILABLE OUNKNOWN
		<b>Å</b> 43% <b>Å</b> 57%	HEALTH 😴
# of Household	298	Male TFemale	WATER
# of IDPs	1,631	4% <mark>&gt;60</mark> 5%	U
			SANITATION
Arriving from	Tor, Uror County	17% 18- <mark>59 22%</mark>	PROTECTION
Mode of transport	On foot	11% 6- <mark>17</mark> 17%	FOOD
Nature of movement	Spontaneous	8% <mark>1-5</mark> 10%	SHELTER
Setting	Host community	3% <1 3%	NON-FOOD ITEMS

Information source: Phone Interview

### Location: Jundit, Uror County

TRIGGER FOR MOVEMENT	Natural Disaster	DEMOGRAPHIC E n = 863	inds	HUMANITARIAN NI AVAILABLE OINSUFF OUNAVAILABLE OUN	ICIENT
# of Household	164	A4% Male	<b>56%</b> Female	HEALTH	8
# of IDPs	863	4% >60	5%	WATER	$\mathbf{O}$
1 01 101 3				SANITATION	2
Arriving from	Jundit, Uror County	18% 18- <mark>59</mark>	21%	PROTECTION	
Mode of transport	On foot	11% 6- <mark>17</mark>	17%	FOOD	Ø
Nature of movement	Spontaneous	8% 1- <mark>5</mark>	10%	SHELTER	0
Setting	Host Community	3% <1	3%	NON-FOOD ITEMS	NFI

#### Information source: Phone Interview

Period Covered: 10 July – 26 August 2020

### Data collected on: 26 August 2020

Period Covered: 10 July – 25 August 2020



## Uror County, Jonglei State

#### HUMANITARIAN NEEDS **DEMOGRAPHIC BREAKDOWN TRIGGER FOR** Natural ●AVAILABLE ●INSUFFICIENT MOVEMENT Disaster n = 1,248 inds UNAVAILABLE OUNKNOWN HEALTH 44% 56% Male Female # of Household 208 WATER # of IDPs 1,248 4% >6<mark>0</mark> 5% SANITATION Jokrial, Uror County Arriving from 18% 18-<mark>59</mark> 21% PROTECTION Mode of transport On foot 11% 6-<mark>17</mark> 17% FOOD Nature of movement **Spontaneous** 8% 10% SHELTER 1-5 Host Community NON-FOOD Setting 3% <1 3% NF ITEMS

Information source: Phone Interview

### Location: Wunthaony, Uror County

TRIGGER FOR MOVEMENT	Natural Disaster	DEMOGRAPHIC BREAKDOWN n = 1,601 inds	HUMANITARIAN NEEDS AVAILABLE OINSUFFICIENT OUNAVAILABLE OUNKNOWN
		A3% Male 57% Female	HEALTH
# of Household	296	Male TFemale	
		4% >60 5%	WATER
# of IDPs	1,601		SANITATION
Arriving from	Wunthaony, Uror	18% 18- <mark>59 21%</mark>	SANITATION
Arriving from	County		PROTECTION
Mode of transport	On foot	11% 6- <mark>17</mark> 18%	FOOD
			FOOD
Nature of movement	Spontaneous	8% 1- <mark>5 1</mark> 0%	SHELTER
			•
Setting	Host Community	3% <1 3%	NON-FOOD

#### Information source: Phone Interview

Period Covered: 10 July – 26 August 2020

## Data collected on: 26 August 2020

Period Covered: 10 July – 26 August 2020

Data collected on: 26 August 2020

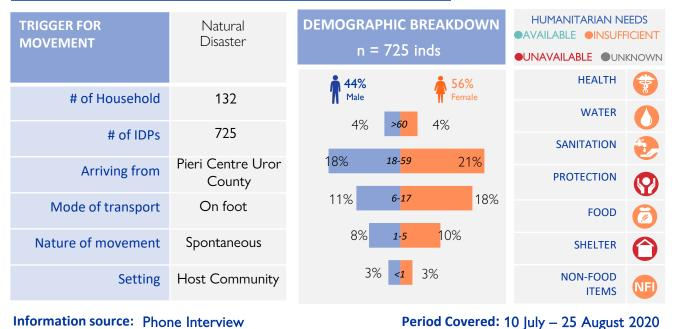
Location: Jokrial, Uror County



Uror County, Jonglei State

### Location: Pieri Centre, Uror County

### Data collected on: 25 August 2020



Information source: Phone Interview

### Location: Tiam, Uror County

TRIGGER FOR MOVEMENT	Natural Disaster	DEMOGRAPHIC BREAKDOWN n = 649 inds	HUMANITARIAN NEEDS AVAILABLE OINSUFFICIENT OUNAVAILABLE OUNKNOWN
# of Household	110	A4%	HEALTH
# OF HOUSEHOLU	113		WATER
# of IDPs	649	4% <mark>&gt;60</mark> 4%	
Arriving from	Tiam, Uror County	18% 18- <mark>59 21%</mark>	
· ·		11% 6- <mark>17</mark> 18%	PROTECTION
Mode of transport	On foot	11/6 0 1/ 10/6	FOOD 😥
Nature of movement	Spontaneous	8% 1- <mark>5 1</mark> 0%	SHELTER
Setting	Host Community	3% <1 3%	NON-FOOD ITEMS

#### Information source: Phone Interview

Period Covered: 10 July –27 August 2020

### Data collected on: 27 August 2020



Uror County, Jonglei State

#### Data Collected on: 25 August 2020 Location: Yuai, Uror County **DEMOGRAPHIC BREAKDOWN** HUMANITARIAN NEEDS **TRIGGER FOR** Natural Disaster **AVAILABLE** INSUFFICIENT **MOVEMENT** n = 1,019 inds UNAVAILABLE UNKNOWN HEALTH 45% # of Household 55% 181 Male Female WATER # of IDPs 1,019 4% >60 5% SANITATION Arriving from Yuai, Uror 18% 18-<mark>59</mark> 21% PROTECTION County Mode of transport 17% 11% 6-17 On foot FOOD 9% Nature of movement 9% 1-5 **Spontaneous** SHELTER 3% 3% Host Community <1 NON-FOOD Setting ITEMS

Information source: Phone Interview

Period Covered: 10 July – 25 August 2020

IOM DTM employs Event Tracking as a more rapid and localized assessment tool complementing overall efforts to report on IDP and returnee figures nationally (see Mobility Tracking reports and maps on <u>displacement.iom.int/south-sudan</u>). IOM teams access IDP / returnee locations and consult local key informants including community representatives, local authorities or humanitarian partners and triangulate findings to provide partners with the most accurate as possible, actionable and current data.

#### DTM IS SUPPORTED BY





