

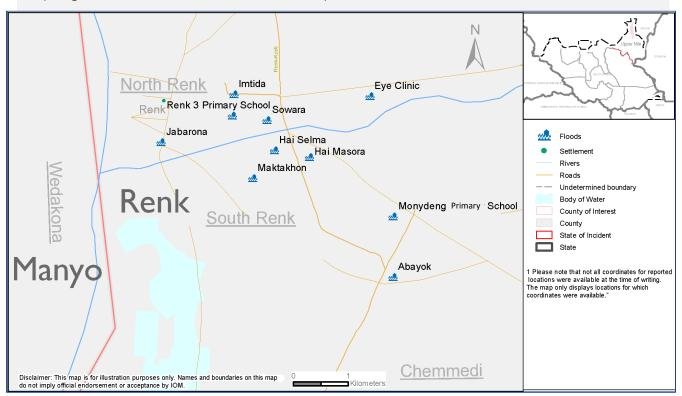
# Upper Nile State Event Tracking Report

Publication date: 4 September 2020

## Renk County, Upper Nile State

Renk County of Upper Nile State recorded heavy and persistent rainfall throughout late July and early August 2020. In addition to the rain, the <u>collapse of the Butt Dam</u> (Blue Nile) releasing 5 million cubic meters of water upriver in neighbouring Sudan resulted to flooding in Renk County. Heavy downpour and flood waters cut off the main road linking Renk to the state capital, Malakal and the oil production areas in Palouch.

DTM and humanitarian partners received reports of large numbers of households that were displaced due to flooding in the county in need of humanitarian assistance prompting DTM to conduct an Emergency Event Tracking assessment. The team found that an estimated 2,607 households comprised of 13,556 individuals have been displaced in Renk 3 Primary School, Monydeng Primary School and the Eye Clinic Centre as indicated in the below map. Urgent needs identified include water, sanitation, protection, food, shelter and non-food items.



Assessment Date	Location	Trigger for movement	IDPs (Households)	IDPs (individuals)	Setting
11 August 2020	Renk 3 Primary School	Natural Disaster	763	3,680	Site
17 August 2020	Monydeng Primary School	Natural Disaster	1,243	6,231	Site
17 August 2020	Eye Clinic Centre	Natural Disaster	601	3,645	Site



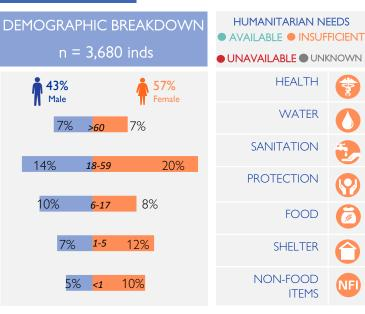
# **Event Tracking Report**

#### Renk County, Upper Nile State

### Location: Renk 3 Primary School, Renk County

Data collected on: 11 August 2020

TRIGGER FOR MOVEMENT	Natural Disaster
# of Households	763
# of IDPs	3,680
Arriving from	Jabarona, Sowara & Imtida (Renk County)
Mode of transport	On foot
Nature of movement	Spontaneous
Setting	Site



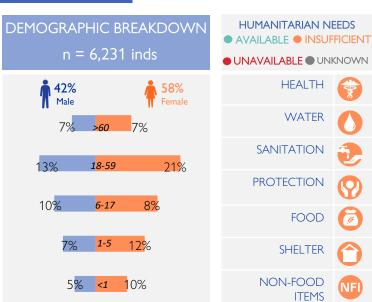
Information source: Direct Visit

Period Covered: 1 – 11 August 2020

#### Location: Monydeng Primary School, Renk County

Data collected on: 17 August 2020

TRIGGER FOR MOVEMENT	Natural Disaster
# of Households	1,243
# of IDPs	6,231
Arriving from	Hai Selma, Abayok & Maktakhon (Renk County)
Mode of transport	On foot
Nature of movement	Spontaneous
Setting	Site



Information source: Direct Visit

Period Covered: 1 – 17 August 2020



# **Event Tracking Report**

#### Renk County, Upper Nile State

## Location: Eye Clinic Centre, Renk County

Data Collected on: 17 August 2020

TRIGGER FOR MOVEMENT	Natural Disaster	DEMOGRAPHIC BREAKDOWN n = 3,645 inds	HUMANITARIAN NEEDS  • AVAILABLE • INSUFFICIENT  • UNAVAILABLE • UNKNOWN	
# of Households	601	43% Male 57% Female	HEALTH	
# of IDPs	3,645	7% >60 7%	WATER	
Arriving from	Hai Masora & Hai Diewa	13% 18- <mark>59 20%</mark>	SANITATION	
<u> </u>	(Renk County)		PROTECTION	
Mode of transport	On foot	10% 6- <mark>17</mark> 8%	FOOD 🕝	
Nature of movement	Spontaneous	7% 1-5 12%	SHELTER 💮	
Setting	Site	5% <1 10%	NON-FOOD ITEMS	

Information source: Direct Visit

Period Covered: 1 - 17 August 2020







