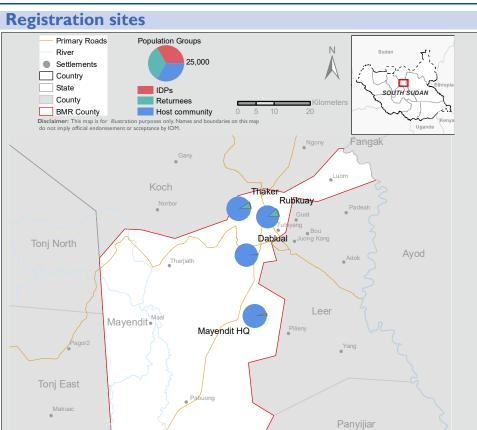


# **Biometric Registration**

## Mayendit, Unity



The linternational Organization for Migration's (IOM) Displacement Tracking Matrix (DTM) in partnership with the World Food Programme (WFP) conducted a biometric registration exercise in Mayendit County, Unity between July and August 2019 covering four locations; Dablual, Mayendit HQ, Thaker and Rubkuay. At the end of the exercise, a total of 24,944 individuals (5,668 households) were biometrically registered. Population categories were disaggregated during the registration to categorize beneficiaries into internally displaced persons (IDPs), host community and returnees.

Most identified as host community with few internally displaced persons (IDPs) who had been displaced to Mayendit County. Some 12.4 per cent of the registered individuals were categorized as having one or more vulnerabilities including visual impairments, other physical disadvantages, single parent headed households and serious medical conditions. Protection partners were on ground and assisted the registration team in identifying, profiling and referring cases involving vulnerabilities.

### Registered population profile

5,668 **Households** 

**IDPs** 



**RETURNEES** 

24,944 Individuals

Publication: 29 April 2020

HOST COMMUNITY

105 1,641 23,198 0% 7% 93%

Male 7,658 0-18 years

**Female** 7,807 6,377

+18 years 3.102 Male 43%

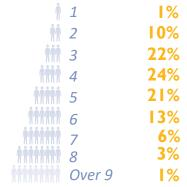
Female 57%

1% 60+ **2**%

18-59 23%

10% 0 - 4

#### Household size



#### Total number of vulnerable = 3,115

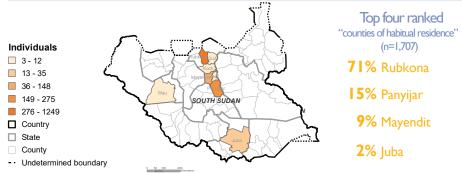
Breastfeeding 64% (1.993) Pregnant 15%

Physical disability

Tunaccompanied children 2%

14% **Others** 

#### Counties of habitual residence



registration, most beneficiaries came from Unity State. The adjacent map represents the habitual residence for 1,707 out of 24,944 registered individuals. The predominant habitual residence recorded was from Rubkona, followed by Panyijar county and other locations in Mayendit, which are all in Unity.

According to the data collected during the

Please note that this sub-set is not representative of the whole group.

For further information, contact DTM South Sudan at <a href="mailto:southsudandtm@iom.int">southsudandtm@iom.int</a>

#### **DTM IS SUPPORTED BY**









The names and boundaries on the maps in this document do not imply official endorsement or acceptance by the Government of South Sudan or IOM. This document is for planning purposes only. IOM cannot guarantee that this document is error free and therefore will accept no liability for consequential and indirect damages arising from the use of this product.