## DISPLACEMENT TRACKING MATRIX IDP SHELTER ARRANGEMENT

IRAQ IDP CRISIS - JANUARY 2014 TO 08 DECEMBER 2016

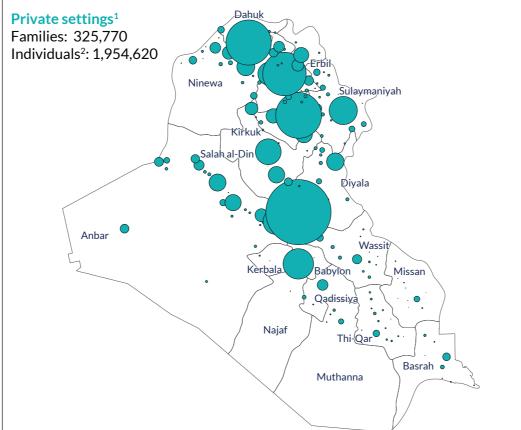
provide accurate data about the IDP population cember 2016, the DTM identified 3,064,146 interin Iraq. Data is collected by Rapid Assessment and nally displaced individuals (510,691 families). This Response Teams (RART), composed of 110 staff maps shows the sizes of IDP population residing in on the entire Iraqi territory. Data is gathered via a 3 main shelter categories (private, critical, camp network of over 4,000 key informants.

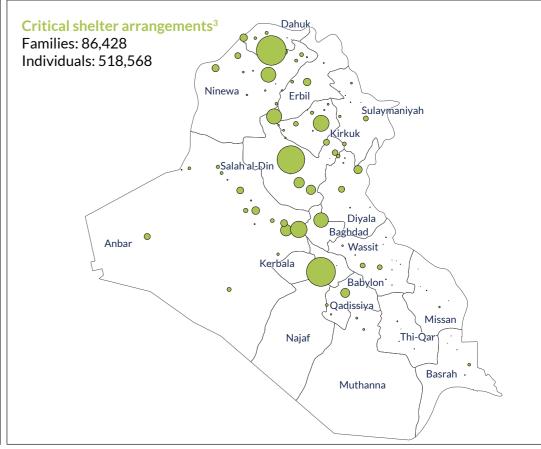
IOM's DTM aims to monitor displacement and From the start of January 2014 through 08 Deplus unknown).



## NUMBER OF IDP FAMILIES BY SHELTER TYPES

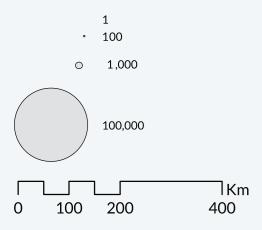
|              | ,                   |                     |        |         |
|--------------|---------------------|---------------------|--------|---------|
| Governorate  | Private<br>Settings | Critical<br>Shelter | Camp   | Unknown |
| Anbar        | 31,746              | 11,438              | 16,139 | -       |
| Babylon      | 6,625               | 1,284               | -      | -       |
| Baghdad      | 62,955              | 3,191               | 2,647  | 13      |
| Basrah       | 1,525               | 195                 | -      | -       |
| Dahuk        | 27,749              | 12,793              | 25,361 | -       |
| Diyala       | 9,862               | 1,584               | 1,720  | 120     |
| Erbil        | 51,248              | 992                 | 7,318  | -       |
| Kerbala      | 5,227               | 4,513               | 1,300  | -       |
| Kirkuk       | 41,616              | 5,030               | 5,161  | 8,640   |
| Missan       | 672                 | 95                  | 123    | -       |
| Muthanna     | 648                 | 149                 | -      | -       |
| Najaf        | 4,367               | 8,049               | 691    | -       |
| Ninewa       | 27,989              | 10,314              | 20,461 | 3,334   |
| Qadissiya    | 2,362               | 1,639               | -      | -       |
| Salah al-Din | 25,775              | 23,423              | 972    | 735     |
| Sulaymaniyah | 20,888              | 703                 | 3,756  | -       |
| Thi-Qar      | 1,313               | 53                  | -      | -       |
| Wassit       | 3,203               | 983                 | -      | 2       |
| Total        | 325,770             | 86,428              | 85,649 | 12,844  |
| PERCENTAGE   | 64%                 | 17%                 | 17%    | 3%      |





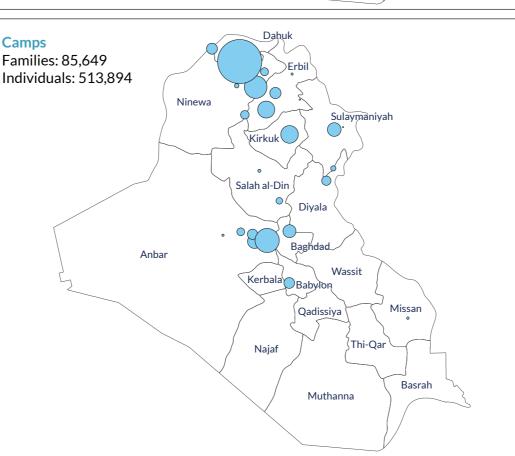
## **LEGEND**

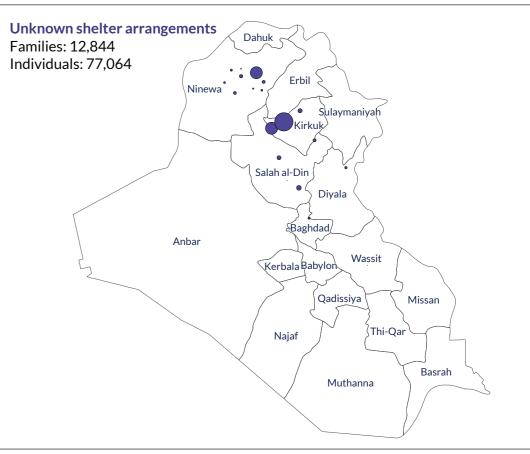
IDP families by location



Sources: Thematic data; IOM DTM as of 04/08/2015. Administrative data: OCHACOD. This map is for illustration purposes only. Names and boundaries on this map do not imply official endorsement or acceptance by IOM.

#http://iomiraq.net/dtm-page @iraqdtm@iom.int





<sup>1</sup>Private Settings include: Rented Houses; Hotels/ Motels; with Host Community. <sup>2</sup>Total individuals are estimated by multiplying total families by 6, the average size of an Iraqi family <sup>3</sup>Critical Shelter Arrangements

include: Informal Settlements; Religious Buildings; Schools; Unfinished and Abandoned Buildings; and Other Formal Settlements.